1-69% of producers voting in standing speakers. he recent wool and lamb prootion referendum voted in fa or of paying for the promotion their wool. This 69% favorple vote was by producers who

wned a total of 81% of the eep represented by growers ton) ot ng 2-Support price for Virginia

ype peanuts is \$205.30 per ton. 3-1959-60 marketing year penalty. rates: Tobacco, .44c per lb.

Cotton, 19.1c per lb. Peanuts, 7.2c per lb.

4-Farmers that have seeded neir pasture and received Gov Cost-Share assistance. rnment ould sign their performance re oft by October 31, 1959, or the actice will be cance'led. 5-Report of performance ould be made before Novem

per 10, on cover crop see led. Government cost-share assistance will be cancelled if not reported by this date. 6-Peanut cards are being giv

en out to farmers that are not vorplanted on peanuts.

7-We are accepting applica iong for corn loans and peanut gans. For information, visit the County ASC Office.

8-Return your peanut and tobacco cards to the ASC Office upon completion of marketing.

Parents - Teachers **Congress** Meets At **Pop'ar Branch Nov.** 2

The annual conference of Dis trict Nine of the North Carolina Congress of Parents and Teachs, will be held in the Gr'ggs High School at Poplar Branch on Tuesday, November 3, accordng to an announcement made by District Director Mrs. W. G. Evans of Murfreesboro. The theme for the conference "Building Better International in Our Changing Relations World." Mrs. Evan Griffin of Williamston is vice-director for the district, which is comprised of Bertio Chowan, Camden, Wife, Mildred Jordan, George T. Jordan and wife, Lucille Jordan, A. J. Jordan and wife, Joyce Jordan and L. G. Jordan and wife, Ruby Mae Jordan, Ceorge T. of Bertie, Chowan, Camden, Currituck, Dare, Gates, Hertford, Martin, Pasquotank, Perquimans, gress of Parents and Teachers, Saturday, November 28, 1959, the 1959. on the subject "For Our Chil-chowan County. North Carolina, Creative Life in a to-wit: Changing World." Also Miss El-1 That part of the Elsberry Jor- sept24,oct1,8,15,22,29c dren-A

la Stephens Barrett, who heads dan tract of land in Item 2 of the N. C. Department of Public Instruction's guidance program, will discuss "Guidance and Counselling Services for North Carolina's Children."

The conference theme will be developed by a panel of out-

Legal Notices

NOTICE less, and being known as a part All accounts due Edenton Fiof the Elsberry Jordan home nance Company (Mrs. Dave Holplace ton) have been placed with Twiddy Insurance & Real Estate,

Inc., 103 E. King Street, Eden-ton, for collection. Those who are indebted to Edenton Finance Company are requested to make immediate settlement. MRS. KATHRYN L.

HOLTON. oct29.nov

ADMINISTRATRIX NOTICE Having qualified as adminis-tratrix of the estate of Robert WELDON A. HOL Lee Pate, deceased, late of Cho-

wan County, North Carolina, oct24,nov5,12,19WHC this is to notify all persons hav-ADMINISTRATOR'S NOTICE claims against the estate of Having qualified as Admini said deceased to present them to strator of the estate of George the undersigned within one year Carroll Goodwin, deceased, late from date of this notice or same of Chowan County, North Caro will be pleaded in bar of their lina, this is to notify all person All persons indebted recovery. having claims against the estate to shid estate will please make of said deceased to present then

immediate payment. This 22nd day of October, 1959. FSTELLE R PATE, Administratrix of

Robert Lee Pate act?9 nov5,12,19,26,dec3p NOTICE OF SALE OF REAL ESTATE

By virtue of the authority conferred upon the undersigned by order made by the Clerk of the superior Court of Chowan Coun-

ty, North Carolina, in the spe-cial proceeding entitled, "A. H. Jordan and wife, Sarah B. Jordan, V. E. Jordan and wife, Re-cer D. Jordan, Beatrice J. Rountree, divorced, Frances J. Perry

and husband, Joseph B. Perry, Grace J. Winslow and husband Harold B. Winslow, Sad e Burbage, widow, Mary Louise J. Patzinger and husband, John A. Patzinger, and husband, John A. Pitzinger, C. W. Jordan and wife, Agnes Jordan, Elsberry R. Jordan and wife, Arleen Jor-dan, Clara Lois J. Ward and hus-band, James F. Ward, Irene J. mmediate payment

TRUST COMPANY, Executor of Victor Inez Felton Est.

Commissioner

Meeks, Zenoveh J. Williams, di-vorced, Myrtle J. Williams and husband, Charles C. Williams, R. Oct8,15,22,29,Nov5,12c W. Jordan and wife, Helen Jor-EXECUTOR'S NOTICE dan, Almond A. Jordan and wife, Mildred Jordan, George F. Having qualified as executor of the estate of Daniel M. Carter, deceased, late of Chowan County, North Carolina, this is to notify all persons having claims against the estate of said

tioners vs. Joseph Jordan and deceased to present them to the wife, Myra W. Jordan, Defend- undersigned within one year ants," the undersigned Commis from date of this notice or same

HAZEL J. CARTER, Executrix of Daniel

ADMINISTRATRIX NOTICE the Last Will and Testament of Juseph Coperand as propared on September 6, 1091, pounded on Goodwin Small, deceased, late of the west by the limothy wins- Chowan County, North Calolina, and in execution of authority the said new tract, on the workn by the this is to notify all persons hav- conferred by said directive the plan neuer Sanay wan Swamp, on the East by a line beginning at a hony ing claims against the estate of said deceased to present them to and running in a straight line the undersigned within one year Southward across the said land to an iron stob on the Road so will be pleaded in par of their

THE CHOWAR HERALD, EDENTON, NORTH CAROLINA, THURSDAY. OCTOBER 29, 1959.

as to cut off thirty (30) acres recovery. Ail persons indebted now owned by J. W. Jorgan, the to said estate will please make remainder of the said Elsberry immediate payment. tract is hereby conveyed contain-This 20th day of September, ing inirty-six'(36) acres, more or 1959.

MRS. WINNIE EVANS SMALL, Aaministratrix of

A deposit of ten percent (10%) John Goodwin Small. in caul of the purchase price will be required of the suc-Oct1,8,15,22,29,Nov5,12c

cessful biader or biaders at the ADMINISTRATOR'S NOTICE sale. All bids will remain oper for ten days from date of sale for raised bids as required by law. Purchaser or purchasers of the land will have immediate possession upon delivery of deed.

Dated and posted this 24th WELDON A. HOLLOWELL,

immediate payment In.s 8th day of October, 1959. Pond

Oct8,15,22,29,Nov5,12JSC

NOTICE OF SALE OF

to the undersigned within one year from date of this notice or some will be pleaded in bar of their recovery. All persons in debted to said estate will please make immediate payment. This 8th day of October, 1959

E. J. GOODWIN, Administrator of George Carroll Goodwin oct8,15,22,29,nov5,12WHC EXECUTOR'S NOTICE

Having qualified as Executor of the estate of Victor Inez Felton, deceased, late of Chowan County, North Carolina, this is to notify all persons having claims against the estate of said deceased to present them to the undersigned within one year from date of this notice or same will be pleaded in bar of their recovery. All persons indebted to said estate will please make This 2nd day of October, 1959 PEOPLES BANK &

ouildings

thereon located on the West side V. D. Jones property.

3. The lot with all buildings and improvements thereon locat-ed at the Northwest corner of Gale and Oakum Streets, and be Highlights of the program will include an address by Mrs. J. Z. Watkins, president of N. C. Con-gress of Parents and Teachers. Sincer will offer for sale at pub-tic biddings, for each, to the recovery. All persons indebted bighest bidder at the Court, immediate payment. North Carolina, at 12:00 Noon on Saturday, November 28, 1959, the 1959. of Oakum Street approximately 56¹/₂ feet to the S. D. McRae property line; thence Westwardy along the said McRae property line approximately 251/2 feet to the Nat Freeman line approximately 561/2 feet to Gale Street: thence Eastwardly along the Northern edge of Gale Street approximately 25½ feet to the

place of beginning. 4. The lot with all buildings and improvements thereon located on the South side of East

Therefore, under, by vitue on Saturday, November 14, 1959, at 12:00 o clock Noon, the folat 12:00 octock from, the for creek; thence forth 59 deg. The Board of Commence to Dated lowing described real estate 1y- East along the thread of said reserve the right to accept or ing and being in Second Town- creek 150 feet to an angle; reject any and all bids sub-ish.p, said County and State, thence along said creek South mitted. known as the County Home 65 deg. East 54 feet to an angle

1. That certain tract of land an angle; thence North 88 deg. together with all buildings and East 140 feet to an angle there-improvements thereon BEGIN- in; thence North 71 deg. East NING at an oak stump in the 138 feet to an angle Western margin of the right-of- thence South 78 deg. East 133 having qualified as Admini-strator of the estate of Mary E. the corner of land of the Wider North 80 deg. East 155 Davenport, deceased, late of heirs, which corner is North 15 chowan County, North Catolina, deg. 30 min. West 10:30 chains that is to notify all persons hav-from a culvert at the run of a to a corner; thence North 65 ming chains against the estate of branch: running thence along the deg. 30 min. East 219 feet to a corner; thence North 65 heirs, which corner is North 15 and 20 min. East 219 feet the state of branch: running thence along the deg. 30 min. West 10:46 feet to a corner; thence North 65 hearch: running thence along the deg. 30 min. West 10:46 feet to a corner; thence North 65 hearch: running thence along the deg. 30 min. West 10:46 feet to a corner; thence North 65 hearch: running the state of branch: running the deg. 30 min. West 10:46 feet to a corner; thence North 65 hearch: running the state of branch: running the deg. 30 min. West 10:46 feet to a corner the state of branch: running the state of branch feet to a corner the state of branch feet to a to a corner the state of branch feet to a to a corner the state of branch feet to a to a corner the state of branch feet to a to a corner the state of branch feet to a to a feet to a to a corner to a to a corner the state of branch feet to a to a corner t ing claims against the estate of branch; running thence along the deg. 30 min. West 1704 f. et to ing claims against the estate of branch; running thence along the deg. 30 min. West 1104 field to said deceased to present them to said Wilder line South 67 deg. an angle in the South line of the 30 min. West 8.70 chains to an lands of Mrs. Vernon Boyce; oak; thence South 73 deg. West thence South 76 deg. 30 min. recovery. All persons indepted will be pleaded in bar of their from date of their 5.50 chains; thence South 84 deg. West 343.5 feet to an angle; recovery. All persons indepted Bennett's Mill Pond: thence West 1320 feet to the North side to said estate will please make Bennett's Mill Pond; thence West 1320 feet to the North side along the edge of Bennett's Mill of N. C. Highway No. 32; thence Pond its various courses, a Southwardly following the North s 8th day of October, 1959. JOHN E. SHACKELFORD, Administrator of Mary B. Davenport Est. 15,22,29,Nov5,12JSC NOTICE OF SALE OF HEAL ESTATE virtue of a deed of trust inted by C. H. Jernigan and

HEAL ESTATE By virtue of a deed of trust executed by C. H. Jernigan and wire, Mary K. Jernigan dated may 12, 1955, and recorded in office of Register of Decas of Chowan County, North Carolina m DT Book No. 69, pages 138-i.by, default having been made in the payments of the indebted-ness secured thereby, the under-signed will offer for sale at pubsigned will offer for sale at pub- South 27 deg. 30 min. East 13.15 SAVE AND EXCEPT, from highest bidder at the Courthouse Western marg'n of N. C. High-1. That portion there

uoor in Chowan County, North Carolina at 12:00 Noon on Wed-nesday, November 18, 1959, the Highway No. 32 South 24 deg. Commission for County Road No. real estate in Edenton, North 30 min. East 8.50 chains to the 1303 (road leading from said N.

thereof

Carolina, to-wit: 1. The lot with all buildings and improvements thereon locat-ed on the North side of West Base Allon and duly recorded in the browner Struct and from side of the Freemason Street and fronting office of the Register of Deeds State Highway Commission for on said street 66 feet and bound-ed South by Freemason Street; East by the Walter Draper lot; North by a line 70 feet North East by the Walter Draper 10t, East by the Walter Draper 10t, North by a line 70 feet North from and parallel with Free-room Street and West by the in fact, William Walton, by Hill). C. Highway No. 32 to Center

3. A reserved area for highway 2. That certain lot with all duly recorded in the aforesaid purposes, in order to prevent uildings and improvements office in Deed Book I No. 2 and eliminate "blind" corners, and eliminate "blind" corner mage 359, said plat and deed and described as follows: of Oakum Street and known as those instruments mentioned ning at the intersection of the the Walter Reeves residence lot and bounded North by the V. D. Jones property; East by Oakum Street; South and West by the 2. That certain tract of land said Highway to Center line of N. C. Highway No. 32 with the center line of Coun-ty Road No. 1303 (leading from said Highway to Center Hill) beginning at a concrete nost on measure

the East side of N. C. Highway in both Northerly and Southerly



*** AGAINST ROT * AGAINST TERMITES * AGAINST DECAY**

PAGE SEVEN-SECTION TWO A

County and has directed that the No. 32, 340 feet south of the directions along the center line be payable in cash at time traving quainied as adminis- said property be sold at public South line of tract 1 above North of N. C. Highwav No. 32, set-traving of the estate of solin auction as hereinafter set forth. of a curvert in said highway, ting points "A" and "C". Then The high bid received will rethe said post being designated beginning again at said intersec main open for a period of ten as point "b" on the map or tion measure 150 feet along the (10) days subject to advance bid plat nereinafter mentioned, run-center line of said County Road as required by law in cases of undersigned with offer for sale ning thence North (3 deg. East No. 1303 setting point "B"

an county, North Carolina, North 35 deg. East 710 fect to points "A", "B" and "C" with subject lands for the current " a point in the crook of a branch straight lines. or creek; thence North 59 deg. The Board


faith,

The foreclosure of real estate mortto the aignest biager for cash before the Court House door of the to an iron post in the reserved area comprises the tri-before the Court House door of the to an iron post in the reserved area comprises the tri-line of W. L. Miller; thence angle formed by connecting Crop areage allotments on the total total contents on the total c Crop acreage allotments on the year are 3.8 acres of cotton and man The Board of Commissioners 2.5 acres of peanuts

Dated and posted this October BOARD OF COUNTY

Attorney

COMMISSIONERS OF as follows: CHOWAN COUNTY By W. S. Privott. ed of the succes ful bidder at time of sale as evidence of good Attorne faith, and the remainder will Oct15,22,29,Nov5,12c




Your car will be safer to drive-it will handle easier and your trip will be more enjoyable if you let us balance your wheels with our Hunter Balancer.

You'll save money, too, because tire wear is reduced as much as 50%-and you'll save money on front-end repairs.

Our Hunter Wheel Balancer is the fastest and most accurate on the market. You can't buy a better balancing job anywhere

Let us check your wheels, FREE. We can do it in just 2 minutes. Stop in today.





Carteret Street and being the same property conveyed to the said C. H. Jernigan by deed from John Jordan, widower, re-corded in the office of Register of Deeds of Chowan County, North Carolina in Deed Book No. 8, page 75. 5. Those two lots with all buildings and improvements

thereon located on the West side of North Oakum Street and on the South side of East Albemarle Street.

A deposit of ten per cent for the highest bid offered for the above described property will be required on day of sale and the balance of the purchase price will be paid on delivery of the deed

Dated and posted this October 15, 1959.

R. C. HOLLAND, Mortgagee oct15,22,29.nov5RCH


NOTICE North Carolina. Chowan County

Under and by virtue of an or-der of the Superior Court of der of the Superior Court of Chowan County, made in the Special Proceeding entitled Al-bian Unthank and wife, Elsie Unthank, petitioners, vs. William Johnson and wife, Mary John-son, and Linwood Johnson, and wife, Mary Johnson, defendants, the undersigned Commissioner will, on the 16th day of Novem-ber 1959 at 12:00 c/clock noon ber, 1959, at 12:00 o'clock noon, at the Court House door in Edenton, North Carolina, offer for sale, to the highest bidder for sale, to the highest bidder for cash, that certain lot or parcel of land in the Town of Eden-ton, Chowan County, North Carolina, described as follows: Lying on Peterson Street, bounded North by Peterson Street; East by Lot No. 227; South by the Francis-Harrod Lot; West by the Matilda-Mur-phy Lot; being the same con-veyed to Frances Johnson by L. D. Bond and wife, by deed dated November 26, 1912, and register-ed in Book M, page 4, in the Chowan County Public Registry. This 12th day of October, 1959. JOHN W. GRAHAM, Commissioner.

Oct15,22,29Nov5c

NOTICE SALE OF VALUABLE REAL ESTATE Whereas, the Board' of Com-issioners of Chowan County as, by resolution duly adopted its regular meeting held on

For The FIRST Time Ever - Osmose Pressure Treated Lumber Gives You This WRITTEN Guarantee!



NO OTHER LUMBER. TREATED or NOT, MAKES THIS WRITTEN GUARANTEE

and Osmose Pressure Treated Lumber Meets FHA and VA Specifications-Eliminating Need for Other Termite Protection!

Buy Your Osmose Pressure Treated Lumber From

