

'Sign Of Swell Service'



Steve Crawford Cordially Invites

Steve Crawford

All His Customers and Friends



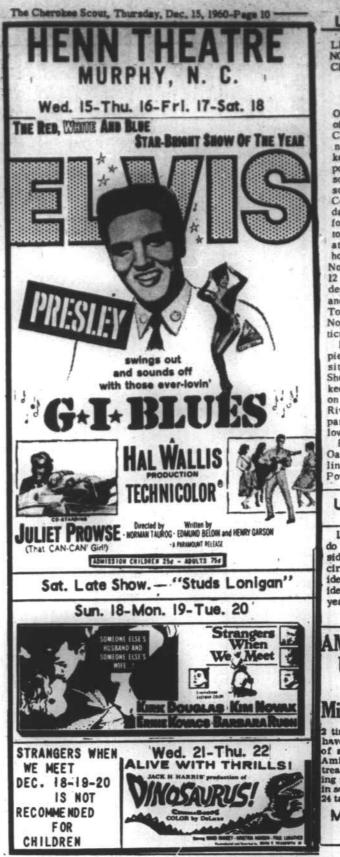
MURPHY 66 STATION

Valley River Avenue, Murphy, N. C.

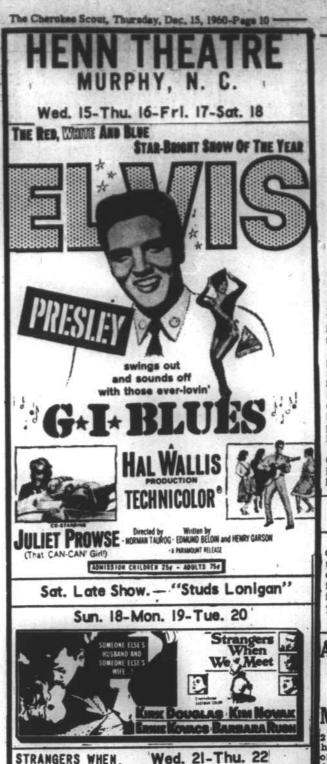
**Dial VE 7-2226** 

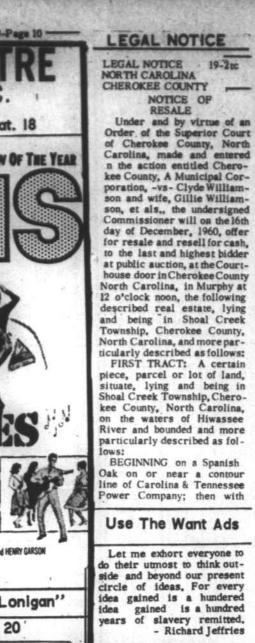
## PHILLIPS 66

'Sign Of Swell Service'









## Use The Want Ads

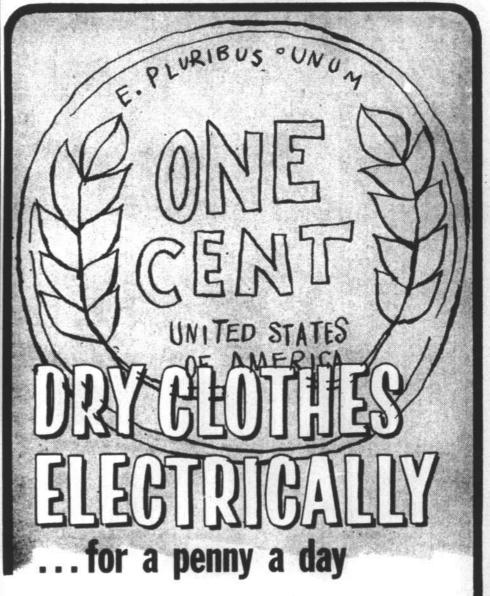
NOTICE OF RESALE

Let me exhort everyone to do their utmost to think outside and beyond our present circle of ideas, For every idea gained is a hundered idea gained is a hundred years of slavery remitted, - Richard Jeffries

## AMITONE relieves **Upset Stomach** the way Milk Relieves Ulcers

tiny Amitone tablets actually 2 tiny Amitone tablets actually have the acid-neutralizing power of a full pint of milk! Yes, Amitone's exclusive Glycine treats you to all of milk's soothing powers... with feelable relief in s-conds...that lasts for hours! 24 tablets only 49¢.

Mauney Drug Co. Murphy, N. C.



One cent a day will dry your clothes electrically. The secret of this "drying bargain" is our stair-step rates. In the average home, an electric dryer will use about 80 kwh per month. The exact amount you pay for this much electricity will depend on how much electricity you now use. But in most cases, the electricity used for drying clothes will be charged on our next to the last "step." On this "step" your pay only four-tenths of a cent for each kilowatt-hour . . . 32 cents a month . . . about a penny a day! Dry clothes the modern way. Dry clothes electrically . . . for a penny a day!


in cash free! To get in on this bargain offer, simply buy the electric clothes dryer of your choice from your favorite dealer. Bring your bill of sale to our office. You'll get \$15 in cash. But hurry. This offer is limited. Good on original installations only.





MURPHY ELECTRIC POWER BOARD

Murphy, N. C.



## LEGAL NOTICE

the public road nearly a

hear South to a large pos thence South East to a of a ridge near an old trail to a Spanish Oak; thence Southwest with the old trail or old road to the light of the light or old road to the light of light or old road to the light or old road to t or old road to the line of the Pleasant Hill Church and graveyard property; theace about a South direction cros-sing the public road to a lickory inside the boundary line T. C. Kilpatrick's land; thence an East direction crossing the public road to chestnut corner of T. C. Kilpatrick's land; thence a South course to the public road; thence with the public road a Southeast course to a Post Oak near the John Deaver Gate; thence a North East course up the ridge to the top to a Post Oak; thence nearly East with the divide of the ridge to a Post Oak, a conditional corner specified in a Deed made to D. T. McNabb Edmond McNabb and wife, Mattie McNabb; thence a Northerly direction with the line of said Deed to a Post Oak Stump and a small oak thence a conditional line a North Westerly direction down a ridge crossing a branch near an old chimney; thence up a ridge a North Westerly direction to a branch of small chestnut bushes; thence near-West with the top of a ridge to a black oak; thence down the ridge nearly a North course to the conditional line of North Carolina, and Tennessee Power Co.; thence with said contour line to the BEGIN-NING, containing 175 acres, more or less. This being part

of Tracts Nos. 74 and 75. Being the same lands as described in and conveyed by a Deed dated July 29, 1912, from J. E. Shearer and wife, Charity Shearer, to P. H. Williamson and wife, W. L. Williamson, and registered in the Office of the Register of Deeds of Cherokee County, North Carolina, in Deed Book 28-63, Page 236, reference to which Deed is hereby made for greater certainty of description,

SECOND TRACT: A certain tract or parcel of land in Cherokee County, State of North Carolina, adjoining the lands of S. G. Baines and others and knows as the A. J. Burger land and bounded as follows, viz:

BEGINNING on a hickory in line of old church property and runs a Northerly direction with a fence between S. G. Baines and the property now being described to the end of said fence or where said fence crosses the line of the Carolina Tennessee Power Company line; thence with said Power Company's line up Hiawassee River to the line of P. H. Williamson land; thence with said Williamson line to Public Road, then with said road. South to a maple near a small branch at the bend of the road; thence South East to a Poplar tree; thence More South with Williamson line to a Spanish Oak on top of a ridge; thence Southwesterly direction the Graveyard and church pro-perty line, then with that line to the BEGINNING, containing fifty acres, more or less, one half mineral excepted to A. J. Burger, if said Burger has paid proper taxes on the mineral as prescribed by law.

Being the same lands as described in and conveyed by a Deed, dated September 22, 1920, from J. R. Miller, to P. H. Williamson and wife, Loretta Williamson, and reg-istered in the Office of the Register of Deeds of Cherokee County, North Carolina, in Deed Book 87, Page 422, reference to which Deed is hereby made for greater certainty of description.

EXCEPTING AND RESER-VING, however, from the Second Tract of land above described that part thereof which was heretofore conveyed by Deed, dated March 3, 1923, from P. H. Williamson and wife. Loretta Williamson. to the Pleasant Hill Baptist Church, and registered in the Office of the Register of Deeds of Cherokee County, North Carolina, in Deed Book 107, at page 391, and bounded as\*

A certain tract or parcel of land in Cherokee County, State of North Carolina, adjoining the lands of P. H. Williamson and J. A. Adams and others, and bounded as follows, viz:

BEGINNING on a Sourwood Tree running South 131 yards to a rock on the South side of the public road, thence Northwest 131 yards to a rock corner the Northeast 89 yards to a Pine Tree, then East 36 yards to the BEGINNING, containing about 11/2 acres, more or less, It is further understood and agreed that the maker of this Deed is only to include the North side of the above described boundary.

This is a resale of the above described property, a pre-vious sale having been held on the 21st day of November, 1960. under and by virtue of an order of the Superior Court of Cherokee County, North Carol ina, made and entered in the above-entitled action, and an increased bid having been duly filed within the time allowed by law. Bidding will start at \$2,937.50, which is the amount of the increased bid. This the 30th day of Novem-

ber, 1960. L. L. Mason, Jr. Comissioner