THE FRANKLIN TIMES, LOUISBURG, N. C. Tuesday, February 28, 1967 WANT TO SELL ... BUY ... RENT ... HIRE? USE THE

Classified Ads. Legal Notice

RATES REGULAR CLASSIFIED CLASSIFIED DISPLAY .70

per column inch. MEMORIAMS same as Regular Classified. All classified ads must be accompanied by cash or check.

LOST LOST-Saturday night, key

to Beth Johnson at The Franklin Times. 2-28 ch FOR SALE

SEWING MACHINE DIAL-A-MATIC TWIN NEEDLE ZIG-ZAG in beautiful modern cabinet just like new. BUTTONHOLES, DARNS, FANCY STITCHES, ETC. WITHOUT ATTACH-MENTS, Wanted someone this area with good credit to, finish payments \$11.15 monthly or pay complete balance \$41.17. Can be seen and tried out locally. Write "NATIONAL'S CREDIT MANAGER" MR. BEANE, Box 280, Ashe-boro, N. C. 2-2,7,9,14,16,21,23,28

FOR SALE — 1 tennant house, \$1895.00. 1 build-ing lot, \$400.00. 2 buildlots, \$300.00. Mineral Springs St. in city limits. Terms if desired. T. F. East, Atty. Perry Build-ing 496-4618. 2-16,21,23,28 pd

SPOTS before your eyeson your new carpet—re-move them with Blue Lustre. Rent electric shampooer \$1. H. C. Taylor.

FOR RENT

2-28 ch

FOR RENT-Nice two bedroom house trailer. Twin Oak Trailer Park. See or Clarence Edwards call 496-4255.

2-14 Tu&Th tf ch FOR RENT - Seven room

house. 7 miles east of Lou-isburg. 496-4817. 2-23 Th&Tu tf ch

SPARE TIME INCOME Refilling and collecting money from NEW TYPE high quality coin operated dispensers in this area. No selling. To qualify you must have car, references, \$600 to \$1900 cash. Seven twelve hours weekly can net excellent monthly income. More full time. int rviev

house door in Franklin County, North Carolina on TUESDAY THE 6TH DAY - OF MARCH, 1967 divorce, defense to such pleading not later than April 7, 1967, at 12:00 noon the follow-

The nature of the relief

You are required to make

upon your failure to

being sought is an absolute

do so the party seeking service against you will ap-

ply to the court for the

ruary, 1967. Betsy S. Lavender, Asst. Clerk of the

This the 9th day of Feb-

NOTICE OF SALE NORTH CAROLINA. FRANKLIN COUNTY.

executed by Diamond Stokes to J E. Malone, Trustee,

and recorded in Book 488,

page 100 in the office of

been made in the payment

of the indebtedness secured

thereby, the undersigned

Substitute Trustee (for sub-

Deeds of Franklin County)

indebtedness, will offer for

sale to the highest bidder

for cash at public auction

at-the courthouse door of

the Franklin County Court-

house Louisburg, North Car-

21ST DAY OF MARCH

1967,

at 12 o'clock noon, the fol-

in what was formerly Ed-

wards line, now Boone line; thence S. 46½ degrees W.

ly Edwards & Wheless cor-

20 links to a rock near a post oak formerly Culpep-

former Hines, now Harrison

line; thence S. 89 degrees E. 24 poles 16 links to a

pine former Hines and Hol-

lingsworth corner; thence S. 87 degrees E. 2 poles 3

links to a stake in former

Hollingsworth line; thence a new line N. 131/2 degrees E 146 poles to the begin-

ning, containing 30.4 acres.

, and con-

per, now Harris, corner

olina, on the

see

stitution of trustee

sought.

Superior Court. 2-14.21.28; 3-7

and

relief

ing described tract of land in Franklin County. Those two certain con-tiguous lots or parcels of

land lying and being southeast of the Town of Frank-linton, Franklin County, North Carolina, on the west side of Chavis Road and being Lot No. 11 and No. 12 in a division of the lands of Sam Tharrington and

wife, Annie B. Tharrington, as made by Phil R. Inscoe, Registered Surveyor, June, 1948, said map being recorded in Map Book 3, page 57 Office of the Reg-

ister of Deeds of Franklin County, North Carolina, reference to same being here-by made for a more comalete description of said

lots. This foreclosure is made subject to all rights of way and easements now out-standing for use in the maintenance of water lines, sewer lines, electrical power lines. telephone lines public roadways or other like easements and any existing mortgages or other encumbrances on said property.

The highest bidder will be required to deposit in cash at the sale an amount equal to ten (10%) per cent of the amount of his bid up to \$1.000 plus five (5%) per cent of the excess of his bid over \$1,000. The sale is subject to all ad valorem taxes, city and county.

This 3 day of February, 1967. CHARLES WHITE, Trustee. 2-7,14, 21,28

ADMINISTRATOR'S

NOTIOE Having qualified as Administrator of the estate of Minnie M. Pernell, deceas-ed, late of Franklin County, North Carolina, this is to notify all persons having claims against the estate of said deceased to exhibit them to the undersigned on or before the 7th day of August, 1967, or this notice will be pleaded in bar of

their recovery. All persons indebted to said estate will please make immediate pay-ment. This 7th day of February, 1967. JOHN C. PERNELL,

Adm'r. 2-7,14,21,28 FORECLOSURE BY

SUBSTITUTED TRUSTEE NOTICE NORTH CAROLINA,

more or less, and being the identical tract or parcel of land conveyed by W. D. Bowden and wife, Lola Bowden, to J. K. Griffin by FRANKLIN COUNTY. Under and by virtue of the power of sale contained in a certain deed of trust executed by Fred R. Ramey and wife, Cleo H. Ramey deed dated Dec. 12, 1916, and recorded in Book 213, page 326, Registry of Frankto H. C. Kearney, Trustee, ated the 1st day of August lin County, N. C 1950, and recorded in Book 594, at page 98, in the ofveyed by J. K. Griffin and wife. Ava Pitts Griffin to Hugh D. Barden and wife Elsie C. Barden by deed fice of the Register of Deeds of Franklin County; and or Frankin County; and under and by virtue of the authority vested in the un-dersigned as substituted trustee by an instrument of dated 24 May 1945, and recorded in Book 409, page 255, Registry of Franklin County, N. C. Reference betrustee by an instrument of writing dated the 26th day of January, 1967, and re-corded in Book—, at page —, in the office of the Register of Deeds of Frank-lin County, default having been made in the payment of the indebtdeness therapy ing hereby made to said deeds and record for a fur-ther description of same; being the identical tract of land conveyed to Diamond Stokes by L. H. Dickens by deed dated 3rd of January, of the indebtedness thereby 1953. secured and the said deed of The highest bidder may trust by the terms thereof subject to foreclosure, and the holder of the indebted-ness thereby secured having demanded a foreclosure thereof for the purpose of satisfying said indebtedness, the undersigned substituted trustee will offer for sale at public auction to the high-est bidder for cash at the courthouse door in Louisburg, North Carolina, at TWELVE O'CLOCK NOON, ON THE 1ST DAY OF MARCH, 1967, the land conveyed in said deed of trust, the same ly-ing and being in Franklin-ton Township, Franklin County, North Carolina, and more particularly described as follows: Lots Nos. 12, 13, 14, 15, 16, 17, 18, 19 and 20 Block "D" of the Franklinton Hosiery Mill property as surveyed by M. S. Davis, map of which is recorded in Map Book 1, page 211, Franklin County Registry. This 27th day of January. 1967. William P. Pearce. Jr. Substituted Trustee. 2-7,14,21,28 NOTICE OF SERVICE OF PROCESS BY PUBLICATION In The Recorder's Court NORTH CAROLINA, FRANKLIN COUNTY. CURTIS MCRAE VS. BEATRICE LITTLE MCRAE To Beatrice Little Mc-Rae: Take notice that a pleading seeking relief against you has been filed in the above entitled action.

a montality a series

Legal Notice Legal Notice

hour of TWELVE O'CLOCK NOON ON WEDNESDAY, MARCH 1, 1967

the following described tract or parcel of land: That certain tract or parcel of land situate in Havesville Township. Franklin County, North Carolina, adjoining the lands of Bobby Finch and others and bounded and described as fol-

lows BEGINNING in the center of the Henderson Road. a rock on the South side. and hickory pointers, Shear-in corner; thence S. 3½ deg. W. 146 poles 15 links to twin white oak stumps Under and by virtue of the power of sale containnear a branch, Shearin corner in Cooke's line; thence ed in that certain deed of trust dated January 3, 1953, S. 88 deg. E. 38 ½ poles to a Sassafrass and pointers, Williams corner of the Deb nam tract; thence N. 4% deg. E. 57 poles to a cedar stake, Shearin corner; thence N. 52 W. 10 poles to the Register of Deeds of Franklin County, North Carolina, default having a birch Shearin corner on the branch; thence N. 124 deg. E. 82 poles 10 links to the center of the Hen-derson Road Shearin corner; thence along said road N. 80 deg. W. 12 poles N. 88 deg. W. 33 poles 5 links Book 645, page 208 in the office of the Register of to the beginning, contain-ing Thirty-five (35) acres, at the request of the hold-er and owner of the said and being the tract of land formerly belonging to estate of Eliza Pernell, dec'd. The said tract of land was conveyed to John H. Finch by deed recorded in the Franklin County Registry in Book 128, page 32, and was devised by the said John H. Finch to the said D. P. Ayscue by will recorded in the office of the Clerk of the Superior Court of Franklin County in Will lowing described land in Cypress Creek Township, Franklin County, North Car-Book W, page 548. The successful bidder at

olina: BEGINNING at a stake said sale will be required to make a deposit of ten per cent of the amount bid to insure compliance with 28 poles to a stake in Little Peach Tree Creek, formerthe terms of said sale, and to be forfeited upon noncompliance therewith, and ner, now Boone and Bunn corner; thence S. 59 degrees W. 45 poles 1 links to a in the event that said deposit is not made the above described property will im-mediately be resold at said rock in the North side of a path formerly Culpepper, time and place. now Harris corner; thence S. 1½ degrees W. 100 poles

The above described land is listed in the Franklin County office of the Agricultural Stablization & Con-servation Service of the United States Department of Agriculture as Farm No. G 1838. According to in-formation furnished by that office, and subject to confirmation by that office the 1967 crop allotments are as follows;

Tobacco 2.2 acres and and 3849 lbs; cotton 1.6 acres; wheat 2.0 acres; corn 2.0 acres; and there are 12 acres of open land on the farm.

The above described land has been rented for the year 1967, and possession will be delivered to the purchaser on January 1, 1968, un-

Legal Notice Legal Notice

County. Franklin Carolina, this is to notify all persons having claims against the estate of said deceased to exhibit them to the undersigned on or be-fore the 28th day of Aug-1967. or this notice be pleaded in bar of ust. will their recovery. All persons indebted to said estate will please make immediate pay-ment. This 28th day of

February, 1967. D. Watson Mitchiner. Rt. 2. Franklinton. N. C.

Adm'r. c.t.a. 2-28: 3-7.14.21 NOTICE OF SALE

Parts, Inc. of Raleigh, N. C., will offer for sale at Public Auction to the highest bidder for cash at Motor Bearing and Parts, Inc.

Bickett Blvd., Louisburg. N. C. at 12:00 noon Friday the 10th day of March, 1967 the following: 1 Continental Engine serial No. 1333989 The above engine was left for repairs during Feb-ruary 1965 with the under-

signed. The proceeds of said sale shall first be applied to discharge the lien for repairs, expenses and cost of keeping and selling said property. Motor Bearing Parts.

Inc., Raleigh, N. C. By Robert W. Spencer, Mgr. 2-28; 3-7

NOTICE OF DISSOLUTION

OF GUPTON'S PONTIAC-OLDS, INC. NOTICE IS HEREBY GIVEN that Articles of Dissolution of Gupton's Pon-tiac-Olds, Inc., a North Carolina Corporation, were fil-ed in the office of the Secretary of State of North Carolina on the 21st day of February, 1967, and that all creditors of and claimants against the corporation are required to present their respective claims and demands immediately in writing to the corporation so that it can proceed to colthat it can proceed to col-lect its assets, convey and dispose of its properties, pay, satisfy and discharge its liabilities and obliga-tions and do all other acts required to liquidate its business and affairs. This 22nd day of Febr-nery 1967

uary, 1967.

GUPTON'S PONTIAC-OLDS, INC. In care of THARRINGTON & SMITH, Attorneys at

Law, 1112 Insurance Building, Raleigh, North Carolina. 2-28; 3-7,14,21

NOTICE OF SALE OF REAL ESTATE NORTH CAROLINA, FRANKLIN COUNTY.

payment of the indebtedness thereby secured and said deed of trust being by the terms thereof subject to foreclosure, the undersign-ed trustee will offer for sale at public auction to the highest bidder for cash at the courthouse door in Louisburg, Franklin Coonty. North Carolina. at or about the hour of 12:00 O'CLOCK NOON ON TUESDAY, MARCH 22, 1967

W. 354 feet; to a stake, S. 17 deg. 30 min. W. 791 feet the lands conveyed in said deed of trust, the same lyto a walnut and South 26 deg. 50 min. W. 1106 feet ing and being in Franklin-ton Township, Franklin County, North Carolina, and more particularly described to the point of beginning. containing 133.0 acres, more or less, and being the iden-tical tract of land conveyed as follows: That certain tract or parby Warranty Deed. dated May 14, 1942, and recorded

cel of land situate in Frank-linton Township, Franklin County, North Carolina, County, North Carolina, and described as follows by

metes and bounds: BEGINNING in the center of the Public Road 364.0 feet from its junction with the Oxford-Franklinton road a stake on the North side, Mrs. Alice B. King's corner; thence along the center of said road, new lines for Mrs. Cecelia J. Green, north 65 deg. E. 98.0 feet; S. 86 ½ deg. E. 196 feet; S. 82 deg. 10 min. E. 319 feet; S_{ee} 73 deg. 10 min. E. 251 feet; S. 73¹/₂ deg. E. 188 feet; to a point in the center of to a point in the center of said road, a stake on the north side, Mrs. Cecelia J. Green's corner; thence a-long Mrs. Cecelia J. Green's line N. 32 deg. E. 5014.5 feet to a sycamore with Elm pointers on the bank of Tar pointers on the bank of Tar River; thence up Tar River with its courses N. 41% deg. W. 205 feet; N. 51% deg. W. 218 feet; N. 61 deg. 40 min. W. 250 feet; N. 70% deg. W. 235 feet; N. 86 deg. W. 207 feet; N. 89 deg. W. 260 feet; N. 84 deg. W. 118 ft. to the mouth of a Branch in said River. of a Branch in said River, Mrs. Alice B. King's corner: thence up the said branch thence up the said branch its various courses as fol-lows: S. 42¼ deg. E. 149 feet; 28¼ deg. W. 220 feet; S. 24¼ deg. W. 120 feet; S. 17 deg. W. 130 feet; S. 31 deg. W. 148 feet; S. 17 ¼ deg. W. 100 feet; S. 17 ¼ deg. W. 100 feet; S. 17 deg. W. 108 feet; S. 32¼ deg. W. 163 feet; S. 36 deg. W. 150 feet; S. 20½ deg. W. 150 feet; S. 49 deg. W. 148

Legal Notice

Legal Notice

feet; S. 52 ½ deg. W. 250 feet; S. 62 ½ deg. W. 123 feet; S. 62 ½ deg. W. 123 feet; S. 61 ½ deg. 135 feet; S. 61 ½ deg. 135 feet;

S. 60 ½ deg. W. 200 feet; S. 37 ½ deg. W. 140 feet; S. 42 ¼ deg. W. 200 feet; S. 14 ¾ deg. W. 140 feet;

to a stake on the East side. Mrs. Alice B. King's corner;

thence along Mrs. King's lines south 3 deg. 55 min.

in Book 384. Page 202. Franklin County Registry,

to Rochelle Gulley Earle, from the Prudential Insur-

ance Company of America

foresaid tract of land con-

veyed by parties of the First part herein to Continental

LESS that part of the a-

W. 140 W. 250

Can Company, Inc., by was ranty Deed, dated May 21 1958, containing 85.5 acres. The successful bidder at

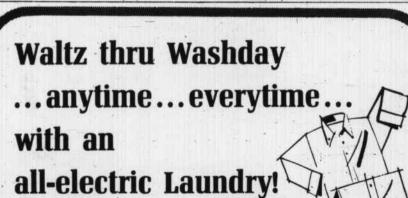
said sale will be required to make a deposit of ten per cent (10%) of the a-mount bid to insure compliance with the terms of said sale and to be forfeited upon non-compliance therewith, and in the event that said deposit is not made, the a-bove property will immedi-ately be resold at said time

and place. This 17th day of February. 1967. HUBERT H. SENTER,

Trustee. 2-28: 3-7.14.21







CALL

Under and by virtue of authority duly given in G. S. 44-2. Motor Bearing and

write P.O. BOX 4185, PITTSBURGH, PA. 15202. Include phone number. 2-28 pd



ADMINISTRATOR'S NOTICE

Having qualified as Ad-ministrator of the estate of Bennie Harris, deceased, Bennie Harris, deceased, late of Franklin County, North Carolina, this is to notify all persons having claims against the estate of said deceased to exhibit them to the undersigned on or before the 28th day of August, 1967. or this notice will be pleaded in bar of their recovery. All per-sons indebted to said estate will please make immedi-ate payment to the andersigned. This 28th day of February, 1967. OTHA HARRIS, Adm'r.

Box 70, Route 2, Henderson, N. C. M. Beam, Attorney. 彪 G. M. Beam, A 2-28; 3-7,14,21

NOTICE OF SALE OF LAND NORTH CAROLINA.

FRANKLIN COUNTY. Under and by virtue of the power of sale contained in that certain deed of trust in that certain deed of trust executed on the 25th day of April, 1963, by James and Anna Crudup to Charles White, Trustee, and record-ed in the office of the Reg-ister of Deeds for Frank-lin County, North Carolina, In North Carolina, in Mortgage Book 584 at pages 133 and 134, default having been made in the indebtedness secured there-by, the undersigned Trus-tee will offer for sale to the highest bidder for cash at public auction at the Court-

INCOME TAX FORMS FILLED OUT EACH SATURDAY AT GOLD SAND SCHOOL. 8:30 to 5:00. James Marshall-Jimmy Boyette.

well of product I wanted

arrangements are mad with the tenant now in possession.

This sale is also subject to confirmation by the owner thereof, within ten days af-ter the date of sale.

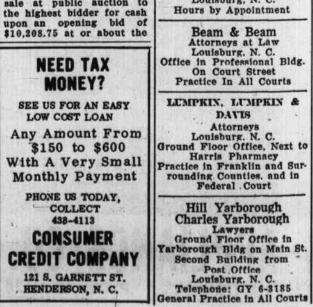
This the 21st day of February, 1967. HILL YARBOROUGH,

Attorney. 2-23,28

ADMINISTRATOR'S C.T.A. NOTICE

Having qualified as Administrator c.t.a. of the estate of Emma W. Mitchiner. deceased, late of

be required to make a cash deposit of 10% of the first \$1.000.00, plus 5% of any excess over \$1.000.00 of his PROFESSIONAL bid. This the 7th day of Feb-COLUMN ruary. 1967. Charles H. Yarborough Dr. Richard C. Whitfield Optometrist Louisburg, N. C. Ground Floor Dr. Perry's Building Jr., Substitute Trustee. 2-14.21 28: 3-7.16 RESALE OF VALUABLE REAL ESTATE Hours: 1:30 to 5:00 P. M. Phone Daily Except Wed. GY 6-4165 Under and by virtue of the authority and power conferred upon me by D. P. Ayscue, owner, to make re-sale of the land herein-after described, the under-signed Hill Yarborough, At-John F. Matthews Attorney & Counsellor at Law Practice In All Courts 215 Court Street Phone 496-3523 or 496-3486 Louisburg, N. C. torney, will offer for re-sale at public auction to



A ASTACLES

Martin and Martin

diam'r

Under and by virtue of the power of sale contained in a certain deed of trust executed by Leonard Scott and wife, Gracie C. Scott to Hubert H. Senter, Trustee, dated the 11th day of De-cember 1964 and recorded Under and by virtue of caned the lith day of De-cember, 1964, and recorded in Book 594, page 205, in the office of the Register of Deeds of Franklin County, North Carolina, default having been made in the



w/Live P.T.O. 1-5000 Ford Diesel w/Live P.T.O. 1-Fordson Dexta Diesel w/Live P.T.O. 1-860 Ford Diesel w/Live P.T.O. 1-860 Ford Gas 1-851 Ford Diesel 1-661 Ford Diesel w/Live P.T.O. 1-640 Ford Gas -8N Fords 1-Ferguson 135 Diesel w/Live P.T.O. -Ferguson 35 Diesel w/Live P.T.O. 1--Ferguson 35 Gas 1w/Live P.T.O. 1-John Deere 40 1-Allis-Chalmers B w/plow, Cult., and Harrow 1—Farmall H as is \$295.00 good selection of tractors; reconditioned, paint-ed. and new tires where necessary; also, used Plows, Disc Harrows, Mow-ers, and Planters. NEW FORD TRACTORS GASOLINE & DIESEL SALES & SERVICE FARM TRACTOR & EQUIPMENT

COMPANY, INC.


Telephone Geneva 8-8185 P. O. Box 727 Henderson, N. C.

Cade days 1 1 manufacture 2 5 A 1974

NO WORRY about the children's dirty and wet clothes. Electric clothes dryer makes them fluffy dry in minutes ... ready to wear!



NIGHT is a good time for the family wash. Start your electric dryer anytime. It stops automatically. Clothes will be fluffy dry when you awake.



AT HOME ANYWHERE! Your electric washer and dryer matches your kitchen and other appliances.



MORE TIME for family fun with an electric laundry. Just set the dials and forget about washday; your electric appliances do the rest.

See the handsome electric washers and clothes dryers at your favorite appliance store.

WAKE FOREST,

1 1 × 1 + +

ake ELECTRIC

CORPORATION

the second second second second