SALE OF VALUABLE FARM PROPERTY

Under and by virtue of the authorcorded in Book G E, Pages 360-361-362, will on Saturday the

10th day of August, 1929,

door in Pittsboro, N. C., Chatham County, sell at public auction for eash to the highest bidder the follow-

ing land, to-wit: All that certain piece, parcel or tract of land containing 2041/2 acres of land, more or less, situated, lying and being on the Fuquay Springs-Corinth Road, two miles from the town of Corinth, County of Chatham, sale. North Carolina, and described as FI follows, to-witi FIRST TRACT: Beginning at a stone near the Jenks grave yard and in the Company's line, 4 dogwood and a white oak pointers, runs with their line S. 87 E. 13.60 to a stone, J. A. Stephens' corner, 3 gums, dogwood and pine pointers; thence N 16.50 chs. to a stake, his other corner; thence N. 29 W. 14.75 chains to stake pine pointer and running N. settlement. 20 chains 75 links to Buckhorn Creek, Ash and Cycamore, thence with Buckhorn Creek to Birch tree corner; thence East 19 chains to first station. containing 32 34 acres, more or less. Same being Lot No. 7 in the division A. of John A. Stephens.

THIRD TRACT: Commencing at a stone corner and 3 poplars and red bud in H. B. Stephens' line, thence East 15 chains to a white oak beside the road post, oak and white oak pointers; thence North 28 chains to CHATHAM COUNTY: a stone on the bank of Buckhorn South 22 chains to first station, con- vs. John C. Futrall, et als, the taining 35 acres, more or less, it be- undersigned will on the ing lot No. 4 in the division of the lands of J. A. Stephens.

37 acres. more or less.

wood pointers in Company line; then River: S. 87 E. 47.30 chains to a poplar on

Under and by virtue of the data of to Pipkins' corner; then N. 11 chains stake, thence north 63 degrees east ity conferred upon us in a deed of to Pipkins' corner; then N. 11 chains 118 poles to a wild cherry, thence ity conferred upon us in a deed of trust executed by W. O. Stephens on the N. 89 W. 7.50 chains to a white south 20 degrees west 22 poles to an trust executed by W. O. Stephens on the N. 89 W. 7.50 chains to a white south 20 degrees west 22 poles to an and wife, Mary C. Stephens on the loak and 2 white oak nointers: thence and wife, Mary C. Stephene on re- oak and 2 white oak pointers; thence ash on the bank of the river, thence 12th day of March, 1923, and re- oak and 2 white oak pointers; thence down the same about 60 poles to a 10th day of August, 1029, 12 o'clock noon, at the Courthouse containing 71¼ acres, more or less. north with his line 151 poles to a This sale is made by reason of the Mary C. Stephens to pay off and dislina Joint Stock Land Bank of

Durham. A deposit of 10 per cent will be required from the purchaser at the

FIRST NATIONAL COMPANY OF DURHAM, INC., Trustee formerly FIRST NATIONAL TRUST CO., DURHAM, N. C. (July 11, 18, 25, Aug 1)

EXECUTORS' NOTICE

a stake in the field, his other corner; as executors to the last will and land conveyed by deed from John thence N. 33 E. 4.90 to his and testament of Elizabeth S. Mouriene, Pipkins corner; thence with Pipkins deceased, late of the County of ber 3, 1881, registered in Book "BC" ed in the office of the Register of line N. 35 W. 5.50 to the Spring; Chatham, North Carolina, this is to page 483. thence down the Spring branch to notify all persons having claims and dogwood pointers, S. I. Rollins' to exhibit them to either of the years from the confirmation of the orner; thence with her line S. 33.50 undersigned on or before the 11th sale. hains to the beginning, containing day of July, 1930, or this notice will thank to the begin or less. It being be pleaded in bar of their recovery. lot No. 2 in the division of said lands. All persons indebted to the said SECOND TRACT: Commencing at estate will please make immediate

This	the	9th	day	7 0	f Ju	ly,	1929).
			S.	D	. SN	1IT	H.	
			JA	AM	ES	GU	NTE	R.
			W	. 1	L. J	OH	NSO	N.
						E	xeci	
C. I	Ray	and	F.	C.	Upo	hur	ch.	
Atto	rney	75.			-			

(July 11, 18, 25, Aug. 1, 8, 15)

NOTICE OF SALE

NORTH CAROLINA: Under and by virtue of an order Creek, maple holly and ivey point- of the Clerk of the Superior Court ers; then down said creek to a stake in the Special Proceedings therein 2 gums and 2 white oaks; thence pending entitled "Bettie S. McIntyre

24th day of August, 1929,

offer for sale at the Courthouse door FOURTH TRACT: Bounded on in Pittsboro, North Carolina, to the the West by W. O. Stephens, on the highest bidder for case all of the South by the Tobdell Carr Wheele merchantable timber measuring ten Co., East by W. O. Stephens, on the inches in diameter at the stump, 12 North by A. J. Pipkins, containing inches from the ground when cut, upon the following land situated in FIFTH TRACT: Beginning at a Hickory Mountain Township, Chatstone corner, sweet gum and dog- ham County, and lying on Rocky

BEGINNING at a red oak, John Watery branch; then down said B. Headen's corner, and running branch to corner; maple and white west 160 poles to a stake and point- Mrs. J. C. Drum) and dated Novemoak pointers; then N. 86 W. 6.80 ers in Aaron Berk's line, thence ber 11, 1925, and recorded in the more or less, situated, lying and chains to a stake pine and dogwood south with his line 32 poles to Rocky office of the Register of Deeds of pointers; then South 22 W. 6.50 River, thence down the same its Chatham County, Book FX, page Highway about 3 miles north from

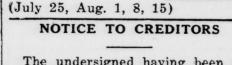
hickory pointers; hten W. 13.48 white oak, thence leaving the river chains to the road; thence South as south 51 degrees east 72 poles to a the road runs 2.8 chains to a post stake, thence east 13 poles to a oak; thence N. 88 W. 17.50 chains stake, thence north 63 degrees east S. 33 W. 4.90 chains to a stake pop- hickory, thence leaving the river lar, maple and 2 pine pointers; then south 85 degrees east 11 poles to a S. 16.50 chains to the beginning, post oak in People's line, thence This sale is made by reason of the small hickory and pointers, thence failure of W. O. Stephens and wife, west with John B. Headen's line 156 poles to a hickory said John B. charge the indebtedness secured by Headen's corner, thence north his said deed of trust to the North Caro- other line 145 poles to the beginning, containing 310 acres more or less, said tract of land being the same conveyed by deed registered in book "AO" at page 57, from N.

M. Alston and wife, Sept. 25, 1869. Another tract containing 13¹/₄ acres lying on Rocky River said county, beginning at a stake in B. F. Headen's line and running east with his line 25³/₄ poles to a stone, thence north 111/2 degrees east 30 poles to a stone, thence north 50 poles to a dogwood, thence west 27 poles to a stone in said B. F. Headen's line, thence with his line The undersigned having qualified to the beginning, being the same B. Headen to B. F. Headen, Decem-

Said timber on the said land must stake in same, 2 poplars, maple against the estate of said deceased be cut and removed within two

> Terms of Sale: Cash. Time of Sale: 12 o'clock, noon. This the 22nd day of June, 1929.

W. P. HORTON, Commissioner



The undersigned having been ap- nue; thence northwardly with said pointed and qualified as executors of the estate of J. R. Bright, deceased, all persons holding claims against the said estate are hereby notified to present them to the undersigned on or before the 1st day of August, 1930, or this notice will be pleaded in bar of their recovery. All persons indebted to the said estate will please come forward and make immediate settlement.

This the 29th day of July, 1929. MRS. EUGENIA BRIGHT, N. R. BRIGHT,

Estate J. R. Bright, Dec'd. Siler & Barber, Long and Bell, Attorneys.

(Aug. 1, 8, 15, 22, 29, Sep 5) MORTGAGE SALE OF SILER

CITY LOTS

contained in a mortgage deed exe- bidder the following land to-wit: cuted by Miss Mildred Adcock (now

premises at 12 o'clock M, Thursday,

August 22, 1929,

to the highest bidder for cash the following described tract of lands, consisting of several lots in the town of Siler City, and one residence, described as follows:

First Tract: One certain lot in the town of Siler City, Chatham County, Matthews Township, beginning on the southeast corner of Mrs. J. J. Adcock's corner, east edge of Greensboro Street, running thence north 65 degrees east about 230 feet. more or less, to the branch, thence south about 25 degrees east down the said branch 105 feet to a stone; thence south 55 degrees west 230 feet more or less to Greensboro Street; thence north 25 degrees west 105 feet with Greensboro Street to the beginning, it being all the lots on which W. H. Welch's dwelling and store house are situated, all of the lots described herein being a part of the land conveyed in a special proceeding entitled "J. Dewey Dorsett, Guardian et als, vs. Miss Mildred Adcock," except that small portion which had already been conveyed and conveyed by W. P. Horton and Wade Barber, Commissioners, to Miss Mildred Adcock on the 9th day of November, 1925, and duly record-

Deeds of Chatham County. Second Tract: Certain lots in the town of Siler City, N. C., in Matthews Township, adjoining the lands of Ira Foushee, S. P. Teague, and R. F. Paschal and bounded more fully and described as follows: viz: Beginning at an iron stake on the east side of State's Avenue; corner lot No. 7 and running east with line of Lots No. 7, 8, 9, 10, 11 and 12, 275 feet to Mrs. Cattie Jordan's line, thence with her line southwardly about 240 feet to a stake, corner

avenue 240 feet to the beginning and containing all of Lot No. 14, 15, 16, 17 of the Smith property as surveyed by G. W. Rappey, C. E., in August, 1920, and purchased from R. F. Paschal, who in turn purchased same from J. Q. Seawell. This July 22nd, 1929.

W. G. ADCOCK, Mortgagee

SALE OF VALUABLE FARM PROPERTY

Under and by virtue of the authority conferred upon us in a deed first part hold the same. of trust executed by D. T. Tuck and wife, Lizzie Tuck, on the 17th day of May, 1926, and recorded in Book A. C., page 46, we will on Saturday 17th day of August, 1929,

12 o'clock noon, at the courthouse door in Pittsboro.

N. C., Chatham County, sell at pub-By virtue of the power of sale lic auction for cash to the highest All that certain piece, parcel or

tract of land containing 150 acres being on the Goldston-Siler City chains to a stake, black jack and various courses about 240 poles to a 356, I will offer for sale on the the town of Goldston in Gulf Town-

ship, 'Chatham County, N. C., the SUMMONS BY PUBLICATION same being bounded on the north by lands of Jim Bynum, on the east NORTH CAROLINA by lands of George Headen, on the CHATHAM COUNTY south by lands of Scott Tuck and IN THE SUPERIOR COURT Geo. Elkins and on the west by lands Lucy Long Thomas of Geo. Elkins. This is the same tract of land as that conveyed by George Thomas

T. M. Bynum and wife to D. T. Tuck TO GEORGE THOMAS, THE DEby deed dated April 10, 1905, and recorded in Book EF, page 31, in the Registry of Deeds Office of Chatham County.

failure of D. T. Tuck and wife, Liz- Court of Chatham County, North zie Tuck, to pay off and discharge Carolina, on the 9th day of July, the indebtedness secured by said 1929, by the plaintiff, Lucy Long deed of trust to the North Carolina Thomas, for the purpose of obtain-Joint Stock Land Bank of Durham. ing an absolute divorce from you on A deposit of 10 per cent will be required from the purchaser at the

sale. This the 25th day of June, 1929. THE FIRST NATIONAL COMPANY OF DURHAM, INC., TRUSTEE

Formerly The First National Trust Co., DURHAM, N. C. (July 25, Aug 1, 8, 15)

NOTICE OF TRUSTEES' SALE UNDER AND BY VIRTUE of the

power of sale contained in that certain deed of trust executed by J E. Sturdivant to Walter D. Siler and Wade Barber, Trustees, dated June 17th, 1925, and recorded in the Registry of Chatham County in Book GN, page 161, default having been made in the payment of the indebtedness described in the said deed of trust, and that upon demand of the holder of said indebtedness, the undersigned trustees will on

Saturday, the 10th day of August, 1929, at twelve (12) o'clock noon, in front of the Court House door at Pittsboro, North Carolina, offer for sale to the highest bidder for cash, that certain lot of land lying and being in Baldwin Township, Chatham County, North Carolina, and more fully described and defined as follows, to-wit:

One lot or parcel of land containing dwelling and outhouses located in the village of Bynum, and bounded as follows: On the North by the lands of R. J. Johnson; on the East by the Dr. B. H. Hackney lot; on the South hy the Chapel Hill road and on the West by the C. W. Neal lot, containing 3 and 3-4 acres and being fully described and defined in the title deeds by which the parties of the

This the 8th day of July, 1929. WALTER D. SILER and WADE BARBER, Trustees.

Over \$3,500,000,000 is invested in telephone plants and equipment in the United States.

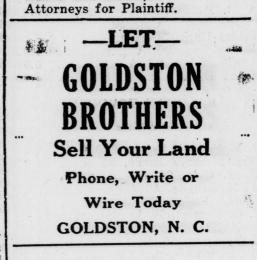
R. W. Palmer, M. D. Gulf and Goldston Office in Goldston Over Bank. Hours at Goldston: 2 to 4 P. M. each day Electric Euipment Installed.

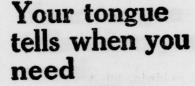
FENDANT ABOVE - NAMED -**GREETING:**

You, George Thomas, will take notice that the above-entitled action This sale is made by reason of the was commenced in the Superior the grounds of adultery.

You, George Thomas, will further take notice that you are required to appear before the Clerk of the Superior Court of Chatham County, North Carolina, at his office, in Pittsboro, N. C., within thirty (30) days from the date of the last publication of this notice, which date will be the 12th day of August, 1929, and answer or demur to the complaint of the plaintiff, which is filed in the office of the said Clerk, or the relief demanded by the plaintiff will be granted.

This the 9th day of July, 1929. E. B. HATCH, **Clerk Superior Court** LONG and BELL,







Coated tongue, dry mouth, bad breath, muddy skin, groggy nerves and sour stomach suggest its use.

Executors

Statement of Page Trust Company

AT THE CLOSE OF BUSINESS, JUNE 29, 1929

(As Condensed from Report to North Carolina Corporation Commission)

RESOURCES:

Loans and Discounts	3,270,667.20
Other Stocks and Bonds	78,051.00
Banking House, Real Estate and Fixtures	59,218.53
U. S. Government and N. C.	
State Bonds \$ 56,007.33	
Investments Immediately	
Collectible 235,000.00	
Cash in Vault and in Banks 443,764.76	734,772.09
	\$4,142,708.82

LIABILITIES:

Capital Stock	\$ 250,000.00
Surplus	100,000.00
Undivided Profits and Reserves	64,716.88
Bills Payable	None
Deposits	3,727,991.94
	\$4,142,708.82

W. T. Feirs, EU A

DIRECTORS

J. R. PAGE, Chairman **ROBERT N. PAGE, President** HENRY A. PAGE, Vice-President RALPH W. PAGE, Vice-President H. A. PAGE, JR., Vice-President JNO. G. NICHOLS, Executive Vice-President

ARTHUR W. PAGE

Vice-President American Telephone and Telegraph Co. NEW YORK

GEO. E. ROOSEVELT Roosevelt and Son NEW YORK

PAGE TRUST COMPANY J. B. TUTWILER, Assistant Vice-President

SILER CITY, NORTH CAROLINA

