NOTICE

LAND SALE BY COMMISSIONER.

Proceeding entitled: "Ethel G. Mc- orchard on same: Minn and Welch Galloway, Administrators of J. W. McMinn, deceased, vs. Ethel G. McMinn, Irene McMinn the undersigned commissioner will, tracks: on the third day of March, 1919 it be ed as follows:-

FIRST LOT:

Lying in the town of Brevard, N. Whitmire, Pickelsimer and others, same. bounded as follows:

Begining on a stone at the intersection of the south margin of Main ed: Beginning on a stake, the old of Broad street, south 26 degwest 136 line, north 212 feet to a stake in feet to a stake, T. W. Whitmire's cor said line; then in a south east direcner; then with the Whitmire line, tion 16 feet to a stone, the north south 64 deg east 110 feet to a stake, west corner of lot No. 7 above de-Pickelsimer's corner; then with Pick- scribed; then with the line of lot No. elsimer's line north 26 deg east 63 7, south 210 feet to a stake, the befeet to a stake in Pickelsimer's line; ginning corner of lot No. 7 above dethen north 64 deg west with Pickel- scribed; then with the old Miller line simer's and Weilt's and Ethel G. Mc- westerly, to the beginning. Minn's line 71 feet to a stone; then Only one-fourth undivided intermargin of Main street 39 feet to the ing mentioned on lot No. 7. beginning.

This lot being the one on which the Aethelwold Hotel building is sit- C., on Apple Tree street: uated, and with said lot the building ments will be offered for sale. SECOND LOT

avenue:

Beginning on a stake at the in- feet to the beginning. north margin of Main street, south thereon. 64 deg east 92 feet to a stake, corner to the beginning.

THIRD LOT

well street:

feet from the intersection of said ginning. street with the north margin of Oak Dale avenue, and runs north 6114 terest in this lot is offered for sale. deg west 200 feet to a stake; then south 28 1-3 deg west 72 feet to a north 2834 deg east 72 feet to the property: beginning. On this lot is situated a neat cottage with all conveniences.

FOURTH LOT

margin of Caldwell street, corner of dividing line of lot No. 3 and 61, in 62 deg west 154 feet to the beginlot No. three above described, and a south west direction 236 1/2 feet to ning, being lot No. 12 of the McMinn runs north 6114 deg west 200 feet a stake on north side of Main street; to a stake; then south 28% deg west then with north margin of Main St. 62 feet to a stake; then south 56 a north west direction 100 feet to deg east 201 feet to a stake on west the beginning, being Lot No. 3, of margin of Caldwell street; then with the Franklin Park sub-division. margin of said street, north 28% deg east 80 feet to the beginning.

FIFTH LOT

C., on west side of South Caldwell and others: street, adjoining W. L. Mull and

feet from the intersection of South man line, south 88 deg. east 322 Caldwell street with Oak Dale ave- feet to a stake in the margin of what course 67 feet to a stake in the north nue, and runs north 56 deg west 201 was known as Transylvania Avenue; feet to a stake; then south 28% deg then south 1½ deg west 100 feet to west 62 feet to a stake in Mull's line; a stake, corner of the Moffit lot; then feet to the beginning, being lot No. then south 51 deg east 203 feet to a north 88 deg west with the Moffitt 13 of the McMinn sub-division. stake in the west margin of South line 328 feet to a stake in the east Caldwell street; then with the west margin of Broad street; then with margin of said street, north 28% the east margin of said street 100 deg east 80 feet to the beginning.

SIXTH LOT

Lying in the town of Brevard, Y. est in this lot is offered for sale. C., on north side of Poor street alley,

then with her line, south 40 deg in an old road, Norton corner; then lot No. 13, north 74 deg west 210 feet east 132 feet to th beginning, containing 95-100 of an acr.e.

SEVENTH LOT

EIGHTH LOT

Adjoining lot last above describet, and runs with the east margin runs with the Cotton Mill Company

north 26 deg east 73 feet est in this lot is offered for sale, and to a stone on the south margin of on this lot is situated a cottage in Main street; then with the south connection with said Laundry build-NINTH LOT

Lying in the town of Brevard, N.

Beginning on a stake on the south

Oak Lawn avenue, and runs with the same has a cottage house situate

TENTH LOT of Garren's lot; then with Garren's Lying in the town of Brevard, N. 10 poles to a spanish oak on a ridge, line, north 26 deg east 132 feet to C., on the north side of Whitmire Merritt Nicholson's corner; then with a stake, corner of Plummer's lot; street, and on the east side of Mount his line and along the ridge, north est in said remaining 15 acres is ofthen with Plummer's line, north 64 Surprise road: Beginning on a stake 33 deg east 12 poles to the begin-fered for sale. deg west 92 feet to a stake on the in said road above mentioned, being ning, containing 123 acres, more or east margin of Oak Lawn avenue; corner of lot No. 5 of the J. M. Grant then with the east margin of said sub-division, and runs with the line made by Cagle Mountain Improve- the "Y" of the Southern Railway avenue, south 26 deg west 132 feet of lot 5 South 73 deg east 101 feet ment Co. to T. H. Shopman and J. tracks and at the north corporate Lying in the town of Brevard, N. cast 96 feet to a stake in the Cooper of deed records of Transylvania of the Railway track, the G. C. Wit-C., on the west side of South Cald- line; then with the Cooper line, north County, N. C. 73 deg west 101 feet to a stake in Beginning on a stake in the west Mount Surprise road; then with same margin of South Caldwell street, 312 south 2 deg west 96 feet to the be-

Only a one-fourth undivided in-ELEVENTH LOT

Lying in the town of Brevard, N. stake; then S 6114 deg E 200 feet to C., on north side of Main street, ada stake in the west margin of south joining lands of J. S. Silversteen and Caldwell street; then with same, others, being a part of Franklin Park

Beginning on a stake on the north margin of Main street, corner of lots Nos. 2 and 3, and runs with line of C., on west side of South Caldwell 244 feet to a stake at an alley; then street, adjoining lot No. three above with said alley in a south E. direction 100 feet to a stake at the corner of Beginning on a stake on the west lot No. 3 and No. 61; then with the

TWELFTH LOT

Lying in the town of Brevard, N. Lying in the town of Brevard, N. adjoining lands of T. H. Shipman

ginning on a stake on the west west corner of T. H. Shipman's resmargin of South Caldwell street 160 idence lot, and runs with the Ship- in the S. A. England line; then with

Only a one-half undivided inter-

THIRTEENTH LOT

in the rear of the court house, de- Lying in Brevard township, on scribed as follows: Begining on a waters of Brushy creek and Kings the east side of said alley, north 47 stone, the Mary Aiken Parton cor- creek: Beginning on a chestnut oak deg 30 min cast 70 feet to a stake, ner, and runs south 44 deg west 264 on top of the ridge dividing the watfeet to a stake in north side of Poor ers of Brushy Creek from waters of sub-division; then with the line of Rosman, N. C., Jan. 20, 1919. street alley; then with said north Nicholson's creek, M. M. Nicholson's said lot No. 15, south 74 deg east side of said alley, north 61 deg west corner, and runs north 32 deg west 194 feet to a stake in the S. A. Eng-126 feet to a stone, McMin heirs' 32 poles to a poplar (down); then land line; then with said England the general news but the Brevard corner; then with the McMinn line north 2 deg east 70 poles to a stone, line south 47 deg and 30 min 70 feet News is the only one carrying the north 44 deg east 3191/2 feet to a formerly a spanish oak; then south to a stake, corner of lot No. 13, of the most important Transylvania stone, Mary Aiken Parton's corner; 81 deg 30 min E 72 poles to a stone McMinn subdivision; then with line of news.

north 10 deg east 9 poles to a white to the beginning, this being lot No. oak, on side of road leading to Nor- 14 of the McMinn sub-division. Under and by virtue of an order Only a half undivided interest in ton house, a Norton corner; then with Only a one-half undivided interof the Superior Court of Transylvan- this lot is offered for sale. The lot the Norton home tract as follows: est in this lot is offered for sale. ia county, N. C. made in the Special has a small cottage house, and an north 87 deg west 26 poles to a poplar on north side of the road; north 64 deg west 16 poles to a C., on Apple Tree street: Lying in the town of Brevard, N. stone; north 57 deg west 22 poles to C., near the depot of the Southern a hickory on north side of road; then of Apple Tree street, and runs south et al." pending in said Superior Court Railway Co., and on west side of with west boundary of Norton home 62 deg 15 min east 110 feet to a tract, north 4 deg cast 80 poles to a stake; then south 27 deg 45 min Beginning on a stake in the Miller stake among some pines; then south west 110 feet to a stake in south side ing the first Monday in March, 1919, line, formerly the Stubbs line at a | 86 deg east 146 poles to a stone in of an old road; then with south bank between the hour of ten o'clock A. point 16 fet from the old Gash line, a hollow, King corner then with the of said road, north 45 deg 45 min M. and the hour of three o'clock P. now the Cotton Mill Co. line, and King line north 4 deg east 20 poles west 159 feet to a stone; then north M. at the Court House Door in the runs parallel with and 16 feet from to a spanish oak; then north 78 deg 28 deg 20 min east 80 feet to the town of Brevard, county of Transyl- said Cotton Mill line, north 1 deg west 14 poles to a pine; then leaving beginning, being the lower Axim lot, vania, State of North Carolina offer and 30 min east 210 feet to a stone; the old road, north 86 deg west 20 formerly belonging to the estate of for sale to the highest bidder on the then south 67 deg east 138 feet to a poles to a stone; north 4 deg east W. W. Zachary. terms mentioned in this notice all the stone, 50 feet from center of railroad 21 poles to a pine on top a ridge; following described lands and inter-tracks (main line); then south 44 then along the top of said ridge north ests therein, said lands lying in Bre- deg and 5 min west 210 feet to a 57 deg west 9 poles to a post oak, this interest is subject to the life vard township, Translyvania county, stake in the Miller line; then with King's corner; then with King's line, N. C. and more particularly describ- said line to the beginning. Only a north 21/2 deg east 45 poles to a one-fourth undivided interest is of- birch at the base of a cliff; then fered for sale in this lot, and same north 47 1/2 deg west 80 poles to a has the brick building (originally stone in a hollow, corner of the Wil-C. adjoining the Public Square, T. W. the Laundry building) located on liams tract; then with line of said tract, south 2 deg west 87 poles to a and others: stone on north side of ridge; then north 741/2 deg west 115 poles to a pine on top of a ridge; then down get with the east margin of Broad Miller, Gash and Cooper corner, and and with said ridge and with the line of Brevard water shed tract: south 45 deg west 26 poles; south corner; then with Barnett's line, 23 deg east 25 poles; south 20 deg north 64 deg west 821/2 feet to a east 10 poles; south 19 deg west 7 poles to a stone in the "upper" Nor- to a stake, Duckworth's corner; then ton tract; then south 67 deg east 70 with Duckworth's line, south 64 deg poles to a stone on a ridge, Jewell's line; then south 4 deg west with the Jewell line, crossing the creek 90 erty. poles to a stone in the edge of a field, near George Mackey's house; then with the Jewell and Norton line north 67 deg west 90 poles to a stone, a corner of the "upper" Norton tract; then with line of said tract, north 4 deg east 50 poles to a stone on a ridge, corner of Brevard water shed tract; then up and along said ridge, south 50 deg west 28 poles; south and all hotel furnishings and equip- margin of Apple Tree street, and 8 deg east 8 poles to a stone on top runs south 52 deg east 170 feet to a of the ridge which divides waters of stake; then south 27 deg 45 min west Brushy creek from Bracken's creek; Lying in the town of Brevard, N. 190 feet to a stake; then north 28 then along and with the top of said C., on the north side of Main street deg west 106 feet to a stake; then ridge: south 11 deg east 25 poles; and on the east side of Oak Lawn N. 45 deg and 45 min W. 12 ft. to a south 52 deg east 14 poles; south stake; then N. 27 deg 45 min E.112 20 deg east 20 poles; south 9 deg above boundary there has been sold east 20 poles; south 55 deg east 20 off the following lots, and same are tersection of the north margin of Only a one-half undivided inter- poles; south 20 poles; south 18 deg excepted: Main street with the east margin of est in this lot is offered for sale, and east 40 poles; south 64 deg east 14 poles; south 79 deg east 4 poles; north 86 deg east 6 poles; south 64 deg east 6 poles; south 40 deg east less, being land described in deed to a stake in the Cooper line; then W. McMinn, dated Jan. 15, 1917, limits of the town of Brevard: with said Cooper line, north 2 deg registered in Book 39 at page 220

est in this tract is offered for sale.

FOURTEENTH LOT

tersection of east margin of Cald- ing 11/4 acres. well street with north margin of Poor No. 11; then with line of lot No. 11, at the tail of the "Y," both of said south 74 deg east 157 1/2 feet to a parcels are described in deed made Lying in the town of Brevard, N. lot No. 2 in a north east direction stake on west side of a 10 foot alley; by J. W. Mills, A. B. Benjamin et stake in the north margin of Poor deed records of Transylvania counstreet alley; then with same north ty. heirs' sub-division.

FIFTEENTH LOT

Lying in the town of Brevard, N. C., on north side of Poor street alley: Beginning on a stone on the north side of Poor street alley, where the C., on the east side of Broad street, sects same, said 10 foot alley lead- tion of sale. No title to pass until Beginning at a stake on the east of said 10 foot alley, north 47 deg paying all cash at any time. margin of Broad street, the south 30 min east 113 feet to a stake; then south 74 deg east 201 feet to a stake said England line, a south west margin of Poor street alley; then

SIXTEENTH LOT

C., adjoining lot No. 15 above de- and in whise name it will be known scribed: Beginning on a stake in in the future. All persons indebted the cast margin of a 10 foot alley to the old firm are requested to make leading from Poor street alley to immediate settlement. All accounts Apple Tree street, corer of lot No. owing by the old firm will be taken 15 above described, and runs with care of by C. B. Glazener. corner of lot No. 15 of the McMinn

SEVENTEENTH LOT

Lying in the town of Brevard, N

Beginning on a stake in the margin

Only a one-half undivided interest in this lot is offered for sale, and estate of Nancy Axim. On said lot is situate cottages.

EIGHTEENTH LOT Lying n the town of Brevard, N. C., on west side of Gaston street, adjoining C. C. Duckworth, Barnett

Beginning on a stake on west margin of Gaston street, C. C. Duckworth's corner, and runs with west margin or said street, north 26 deg east 79 feet to a stake, Barnett's stake; then south 26 deg west 79 feet east 821/2 feet to the beginning, being a part of the V. B. McGaha prop-

Only a one-third undivided interest in this lot is offered for sale. NINETEENTH LOT

Lying in Brevard township, about one and one half miles west of court house on waters of Brushy creek, containing about 15 acres, more or

Beginning on a locust, and runs west 40 poles to a spanish oak; then south 60 poles to a poplar; then south 32 deg east 32 poles to a chestnut oak; then east 20 poles to a stake; then north 100 poles to the beginning, containing in all about 30 acres, more or less. From the

To C. W. Hunt, 9 acres; to Tena Poor and Mary Clayton 3 acres; to Isaac Bailey 1 acre; to Joe Wallace 1 acre; to Jake Mackey 1 acre, leaving about 15 acres.

Only a one-third undivided inter-

TWENTIETH LOT

Beginning at a stone in the centre mer north-west corner, and runs Only a one-half undivided inter- north 3 deg west 37 poles to Mc-Lean's corner; then with the Allison line north 87 deg east 71/4 poles to Lying in the town of Brevard, N. the Benjamin corner; then with the C., on the east side of North Cald- Benjamin line, south 3 deg east to well street and on North side of Poor the centre of the main track of Southern Railway; then with centre of Beginning on a stone at the in- said track to the beginning, contain-

From this lot there has been sold street alley, and runs with east mar- two small parcels to the Southern gin of Caldwell street, north 43 deg Railway Co.—one at the southwest east 78 feet to a stone, corner of lot end of west leg of the "Y", and one then with west side of said alley al to the Southern Railway Co., resouth 4712 deg west 43 feet to a corded in Book 26 at page 46 of

Only one-third undivided interest in this lot is offered for sale.

Terms of sale: One third cash paid on day of sale, balance in two equal installments, payable in 6 and 12 months from date of confirmation of sale, deferred payments to be represented by note drawing six per east margin of a 10 foot alley inter- cent interest from date of confirmaing from Poor street alley to Apple all purchase money and interest is Tree street, and runs with east side paid. Purchaser to have option of

WELCH GALLOWAY. Jan. 28, 1919. Commissioner.

NOTICE OF DISSOLUTION

The firm of C. B. Glazener, Bro. & Co., being composed of C. B., A. C. with same north 62 deg west 214 and M. J. Glazener, doing a general mercantile business at Rosman and Quebec, N. C., has been dissolved by mutual consent, C. B. Glazener tak-Lying in the town of Brevard, N. ing over the interests of the business


(Signed) C. B. GLAZENER, A. C. GLAZENER, M. J. GLAZENER.

Nearly every newspaper carries

NOTICE TO BIDDERS

The public will please take notice that a contract will be let after 30 days' notice for the purpose of erectng an additional room to the Brevard

colored school. All prospective h ders will please communicate wit the undersigned for particulars. A. F. MITCHELL, County Supt



'Chain' Tread

The Economy of **Buying Good Tires**

It's mighty poor economy to put cheap tires on your car.

If you can't depend on your tires, you can't depend on your car,

-and you can't get the high grade of service it ought to give you.

It pays to buy good tires—United States

They represent the highest value it is possible to build into tires.


There are five different passenger car treads—the only complete line built by any tire manufacturer.

Each has the built-in strength that means your money back in extra miles.


Among them are exactly the tires you want for your car, and your driving con-

Our nearest Sales and Service Depot Dealer will gladly help you.

United States Tires are Good Tires



For Sale By FARMERS SUPPLY CO.



What Time Is It?

Everyone asks this question many times daily. We are all dependent upon the time. Our lives are regulated by our watches.

The lack of a watch is a big handicap to both men and women. Therefore, why try to get along without one? Let us show you a good watch; one you can depend upon. We

can suit both your taste and your pocketbook. A Waltham made watch for \$8.00 that will last, with proper care from 20 to 30 years.

Buy in Brevard

FRANK D. CLEMENT The Jeweler



Since it is a necessity, most desirable, and will last a lifetime,

-isn't it thoughtless not to get it now instead of later? The durability of "Standard" modern bathroom fixtures make the question of length of service merely a matter of whether we are permitted to install the equipment now or later.

> W. E. BISHOP & CO. Plumbing Tinning Hardwere