AUSHALL, N. C., MAX 37, 1965



Read III John 1-8

You are my friends if you do what I command you. . . . This I command you, to love one another (John 15:14, 17. RSV).

Once when I arrived in a distant part of our district, I found ance to others, friends or strangthat a supply of water and wood ers. In the Master's name we had been provided for me. Dur- pray. Amen. ing the first day there, I used all the water and wood. The next stand idly by when I have oppormorning, I took my pails and went tunity to give expression to my

to the spring for water. I assumed that my action had gone unobserved, but I was mis-

aken. The local minister and the sendinanter of the school repri-nanded me. "It is a diagrace for to draw your own water. You are our guest."

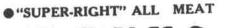
There is a parable here. By virtue of our decision and our life, we have the very great honor of being friends of Christ. It is good to remember this. But we must also remember that Jesus said, "You are my friends if you do what I command you." It is a disgrace for a Christian to stand idly by when he can be of help. It is beneath our dignity as Chris-


tians to withhold service. Prayer: O Lord, impress Thy commands upon us that we may always be looking for ways of fulfilling them. Use us as Thine instruments for speaking kindly words and giving friendly assist-

Thought for the day: I will not Christian faith.

-R. Oakley Dyerl People who are continually (Northern Rhodesia) huntingg work seldom find it.

OUTSTANDING VALUE "SUPER-RIGHT" FRESH R R H. Downshill RYE WHOLE FRYERS **78C** CUT-UP FRYERS **R7** . LB. MORTON BRAND FROZEN DINNERS PKG. 39c BEEF - CHICKEN TURKEY - MEAT LOAF SALISBURY STEAK SPAGHETTI & MEAT BALLS





PRICES IN THIS AD ARE EFF., THRU. SAT., MAY 29th

LEWS-RECORD

NORTH CAROLINA

NOTICE

OR COURT MADISON COUNTY

All that piece or parcel of land lying and being in the Town of Hot Springs, No. 9 Township, Madison County, North Carolina, being the Marking Land the Source of May, 1965, the land con-veyed in said deed of trust, to-wit: Madison County, North Carolina, being bounded on the North by Serpentine Avenue, on the East by Mrs. Joy Gayer and Ella Mae Barnes, on the South by G. C. My-ers, and on the West by W. C. Fowler. Said tract of land is more narieularly described ac as follows: more particularly described ac-cording to a plat and survey thereof, dated November, 1964, at the West margin of State High-

as follows: s follows: BEGINNING at a stake in the Hill, North Carolina, to Erwin,

MADIE

1.11

center of Serpentine Avenue, a Tennessee, Forest Ponder's cor-common corner with Mrs. Joy Gayer, which said point is the Northwest corner of a certain 15 the right of way, a private road; acre tract of land conveyed by Bernhende te W H Plenmons Rumbough to W. H. Plenumons, et al, by deed recorded in Book 13, page 407, and runs thence with the center of Serpentine Avenue, South 70 degrees 30 minutes West and Starling Ponder; thence run-MRS. McKINLEY 66 feet; West 132 feet to a point ning South 64 degrees East 205 in the line of W. C. Fowler; thence feet to a stake in the West marleaving the road and crossing a gin of the Mars Hill-Erwin High-road or street, South 19 degrees way, thence with the West mar-30 minutes East 235 feet; to a gin of said Highway South 28 de-point in the line of G. C. Myers grees West 90 feet to the point tract; thence with line of G. C. of BEGINNING, with all appur-Myers and with the ditch, North tenances thereunto belonging. 55 degree 0 minutes East 185 feet

Said property will be sold subto a fence corner, corner to Barnes and Myers; thence with the line of Ella Mae Barnes, and the line to Ella Mae Barnes, and the line cember 31, 1964. This the 28th day of April,

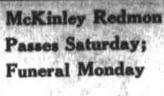
of Joy Gayer and crossing the road or street, North 29 degrees 30 minutes West 142 feet to the point of BEGENNING. Contain-1965. CHARLES E. MASHBURN,

point of BEGENNING. Contain-ing Seventy-Five hundredths acre (75/100), more or less. The above described lot contains a dwelling house thereon. SECOND TRACT: All that certain tract of land lying and being in No. 9 Town-mis. Town of Hot Springs, and containing nine (9) acres, more or less, being bounded on the North by Serpentine Avenue, Fowler, U. S. Highway 25-70, on East by Bridge Street and M. Substituted Trustee 5-6, 13, 20, 27c

NOTICE

OF SERVICE OF PROCESS BY PUBLICATION NORTH CAROLINA

MADISON COUNTY Fowler, U. S. Highway 25-70, on East by Bridge Street and M. Clark, on the South by Cody, and on the West of Serpentine Ave-inue and Highway 25-70. Said tract of land is more particular-ly described according to a plat and survey thereof prepared by Ben H. Frisby, Surveyor dated November 10, 1964, as follows: BEGINNING on a railroad spike in the West margin of U. S. Highway 25-70, the Northeast corner of the Gulf Service Station lot, and runs thence with the mar-gin of U. S. Highway 25-70 as south is as follows: For absolute



McKinley Redmon, 62, of the Martin Branch Road section of Leicester was found dead by his wife, Mrs. Zetta Redmon, about 5:30 p. m., Saturday, May 22, 1965. Mr. Redmon died of a heart attack, according to Buncombe coroner Dr. John C. Young.

Mrs. Kedmon told the Buncombe County sheriff and deputies that her husband had been hunting groundhogs and she had gone to look for him when he failed to return home. He had been missing since 12:30 p. m., Saturday, she said.

Surviving in addition to the widow is a sister, Mrs. Napoleon Buckner of Marshall Rt. 1.

Services were held Monday at 2:30 p. m., in Turkey Creek Baptist Church.

The Rev. R. S. Woodson and burial was in the Redmon Cemetery. Pallbearers were the followling nephews: Ronnie, Jobie, Ray, and Rubert Redmon; Jack and Bobby Buckner; and Leroy and Larry Dockery.

Nieces and friends were flow-

charge.

I will sell at public auction for torage lien at 12 o'clock Noon on Saturday, June 12, 1965 at the Old Walnut Garaga, on Highway 25-70, dismantled, six bowling alleys, including balls, pins, pin setters, bowling shoes, and other equipment equipment.

JOHNNY DAVIS Walnut, N. C. 5-27-6-10p

PRICE UP

At a book and author luncheon a guest asked: "I wonder where the dime novel has gone?"

A bookseller replied: "It's gone to \$3.95."

STAY AWAKE **ITCHING**? STAY Let doctor's formula step it.

Zemo speeds soothing relief to externally caused itching of eczema, minor rashes, skin irritations, nonpoisonous insect bites. Desensitizes nerve endings. Kills millions of surface germs, aids healing. "De-itch" skin with Zemo, Liquid or Ointment, Quick relief, or your money back !

and



Leaves For California

TARE THID

has been stationed with Special Troop Headquarters at Fort Jackthe Rev. Jack Davis officiated and son, S. C., left the 22nd of May for Oakland California, where he will depart for 13 months of active duty with the 3rd Army Division in Seoul, Korea.

of Mrs. Pauline Payne of Ashe-

ville and formerly of Marshall,

and the late Hayes Payne, who

NOTICE OF SALE

Under and by virtue of an or-CARD OF THANKS I wish to express my sincere apprication for the kindnesses shown during the andday days of the superior Court of Mad-ison County, made in the Special Proceeding entitled "I. H. PRICE, Administrator of P. J. PRICE; and I. H. PRICE, Individually, and wife, IDA PRICE: INTA P der of the Superior Court of Madappricaction for the kindnessee shown during the sudden death of my husband; also for the beau-tiful floral tributes. MRS. McKINLEY REDMON **NOTTICE** I will sell at public auction for Respondents," the undersigned Commissioner will on Saturday, the 5th day of June 1965, at 12:00 o'clock, noon, at the Court-house door in Marshall, N. C., offer for sale to the highest bidder for cash those certain tracts of land, lying and being in No. 8 Township, Ward 1, Madison Coun-ty, N. C., and more particularly identified as follows:

FIRST TRACT: Being fifty (50) acres, more or less, located on the waters of Freezeland Creek, No. 8 Township, Ward 1, Spring Creek, Madison County N. C, and being that tract of land conveyed to P. J. Price by deed faced April 4, 1904, by Manley Ball, Commissioner, the same be-ing recorded in the Madison Coun-ty Registry in Deed Book No. 19, nece 109 of sec.

page 109, et seq. SECOND TRACT: Adjoining the foregoing identified First Tract, and being described by metes and bounds in a deed dated January 30, 1907, from Josiah Price and wife, to Phillip Price, and recorded in the Madison Coun-ty Registry in Deed Book No. 59, pagge 258; said tract containing fifty (50) acres, more or less.

deposit of 10% of the first \$1,000.00 plus 5% of the remain-der, of the highest bid will be re-

