ift Invites Your Attention To These Many Opportunities

TES

212 cen'- per em charge 50c. will be published lested sometale ment bould be

It mit he responin our in Frent INCL. Con must

At The

Churches

TINES CREEK BAPTIST

Roy V. Young, Pastor

Rev. S. R. Crockett, pastor

Wednesdays, 7:30 p. m.

later than Friday p. in.

Been at it 35 years. Pick un ami

delivery: Good used living good

lent quality. Freshly extractoric

almost new, A Montgomery-

Ward make, will make six dif-

cheap, Bill Lewis, Canton, 131

Belle Meade.

B. Milner, Belle-Meade

son, Lake Junaluska.

NORTH CAROLINA.

HAYWOOD COUNTY

Mildred Allen,

John Allen.

NOTICE

site Waynesville Laundry

be paster bringing the message with Steve Ferguson in charge,

on Summerrow, superintendent

THOUSTERING, SLIPCOVERS

-111 Civing

CORNE DOMOCROS

Fox Hound

Wery, Carl L action or the plaintiff will apply to William Whisenhunt, 1 lot

the Court for the relief demanded Jim Wilson, 1 lot in said complaint. This the 4th day of Sept., 1946. GERTRUDE P. CLARK. Asst. Clerk of Superior Court, Haywood County 1574— Sept. 6-18-20-27

USE THE CLASSIFIED ADS



Notice of Tax Sale Notice of Tax Sale

Sunday School meets at 10000 her 500, 1946, at ten o'clock A. M. A. M. and configure there is Wednesday night at 7:30 there wear 1945 by the Town of Wayness Hazelwood as tollowwill be a mid-week prayer meeting cyclle, as follows:

HAZELWOOD PRESBYTERIAN Judge F. E. Alley, balance \$51.80 Mrs. Grady Dayle 1 1.3 W. A. Band, I lot C. V. Bell, I let Jack Bradley, 1 Jot Sunday morning the partor will R. E. Bradley, I lot breach at Bethel, and in the even Mrs. Neta Bramlett, I lot on at Hazelwood at 7.30 , Suli- A, E, Brown Heirs, I lot ject, "Is the Young Absalom Safe," | Dan B. Bryson, 1 Int Sunday School, 9:45 a. in . Law- Burke Heirs, 1 lat 4.20 John R. Carver, I lot We are now trying to work up a Mark L. Cathey, I lot better attendance and renewed in W. A. Coble, I lot terest in the Sunday School man | G. M. Craig, 1 lot 16.80 ag to see a great improvement C. F. Davis, I for 17.50when we observe Rally Day, Oct. Emma Davis, 1 lot 1.40 Roy Davis, 1 lot Fraver meeting regularly on Will E. Davis, I lot Jess Diffard and M. Morri-

WANTED Middle-used retired Mark Edwards, 1 lot woman to act as matten in the Harry Evans, I lot Nurses' Home Apply Sign Ned Ferguson, I lot Haywood County Bespiral not Debrada Fisher, I lot N. B. Franklin, I lot Rewell Freeman, I lot James Gaddis, I lot Roy Gaddis, 1 lot furniture for sale. Stanley, op. W. C. Gaddy, I lot posite Fish Hatchery, T. M. O. Galloway, I lot Fay Grisson, I lot he FOR SALE-Honey of pure, ex re. Munde Gilmer Est , I lot G. W. Green, I lot 1.40 60 cens pound in glass jais, 50c. Mrs. Lawrence Green, 1 lot. 26:32, 1572. Angula September 2010. pound in five-pound pails Oppo- M. I. Gregory, 1 lot 7.00 4 William Hammer, I lot

Sept 5-10 Mrs. Betty Hampton, 1 lot Mrs. Willie Hampton, 1 lot FOR SALE-Folding play pen and V. I. Harkins, I lot basinette. Write box 12, Hazel- V. L. Harkins & wife, 1 lot Sept 3 Miss Edna Hayes, 1 for FOR SALE Concrete block make Watter Hill, I lot Miss Jesse Heren, I lot ing machine, in good condition. Harris Johnson, I lot John P. Jones, 1 lot Mrs. Mande Jones, I lot ferent block faces, will sell Wrs Nannie Jones Est., 1 lot S. A. Jumes Est., I lot Sept. 6-10 | Mrs. 11 E. Lance, 1 lot I have some real buys in 3, 7, 40 Halph Leatherwood, 1 lot and 50 acre farms, close in Ralph Mercer, 1 lot Would trade. H. B. Milner, R. T. Messer, 1 lot Sent_ 6-10 Willie Messer, 1 lot Flord Miller, I lot FOR SALE-Good 4-room house Henry Miller, 1 lot large corner lot on payed street. Ken Miller, 1 lot

near Rubber Plant, \$3500. H. Hobina Miller, 1 lot Sam H. Miller, 1 lot Sept. 6-10. Gertrude Mitchell, I lot Fred H. Moody, I lot 8.68 FOR SALE-Red Mountain Range J. II Moore, 1 Jot 2.10 Cook Stove, Mrs. Elizabeth Gib- R. C. McBride, 1 lot 38.73 Sept. 6 Qual F McLeod, I lot hal. 17.59 John Nerris, 1 lot 34.30 T. C. Norris, 1 lot 7.00 Kenneth Parker, 1 lot IN THE SUPERIOR COURT Hester Pressley, 1 lot 8.14 Kermit Purcell, 1 lot 4.20 Ed Ray 1 lot Ray Realty, I lot D. C. & Bertha Reece, 1 lot Harry Reece, 1 lot O. S. Rhymer, 1 lot

4.20 The defendant above named will Mrs R. G. Rogers, 1 lot 1.40 ake notice that an action entitled | C. G. Rolland, 1 lot is above has been commenced in G. H. Ruff, 1 lot the Superior Court of Haywood J. T. Russell, 1 lot 16.80 County, N. C. for the purpose of Talmadge Sheehan, 1 lot 7.00 obtaining a divorce absolute on the Mrs. Ruby Sherrill, I lot 5.60 ground of two years separation: Ben J. Sloan, I lot 26.90 and that said defendant will furth- Mrs. Hugh Sloan, I lot er take notice that he is required Catherine Smith, I lot 11.20 4.20 to appear within twenty days after Frank L. Smith, 1 lot the 5th day of October, 1946, be- Mrs. John Smith, I lot 1.40 fore the Clerk of the Superior John Smith Est., 1 lot 2.80 Court, at the Courthouse in Hay- R. Earl Smith, 1 let 14.00 wood County, N. C. and answer or Wayne Teague, 1 lot demur to the complaint in said John Vandenburg, I lot 4.20

> Mrs Catherine Winston, Hugh Wright, 1 lot (Colored) Bud Babb, 1 lot Thomas Babb, 1 lot Hillery Brown Est., 1 lot Inez Banks Bryant, 1 lot Will Conley, 1 lot

Houston Cullens, 1 lot Williams Dodd J. Lot. Tom Forney Est., 1 for Annie D. Gabbs, I but Carrie Gibbs, 1 for Nelson Griffin, 1 lot Elsie Hackett, 1 le? Robert Bodge, f. fee Ada Howell, f lot Alice Houston, I 111 Richmond Kemp, 1 1-4 Etta i, syc. 1 bit Henry L. Love, 1 for J C. P. Love A La discipline Taxe, 1 let John Melton, 1 lot Will Michael, 1 for Leona McDawell, I Lot Mose Osborne, 1 for Sanders Osborne, 1 Jol. Robert Sisk, 1 lot Callie Smith, 1 lot J. H. Stewart, 1 lot Gaither Thompson, I by McDowell Thompson, 1 to Tena Thompson, I bar Mag Trotter, I lot J. C. White, 1 for

This August 15, 1946 J. W. BOYD, The Collection for Yown of Warneyalli

Notice is hereby given that pur- suant to law, and medic the es for small to law, and under the order of the Board of Maletinen of the of the Board of Aldermen of the Town of Hazelwood, the motor five trad. Waynesville, the unders sugged G. C. Simmarapas, The latsucceed J. W. Boyd, Tax Collector, Tector, for the Toyn of Page 2001, for the Town of Waynesville, will will offer for safe to the best of other for sale to the highest bidder bidder for each at the court bound for each at the court house door in door in Waynesydte, on the day, 1971. And 100 Sept of Waxnescoffe, on Monday, Septem- September 9th, 1946, 2 february lack with the superintendent in charges and continuous thereafter until all cuntil all property is sold to some Worship service at 11.30, with property is sold to satisfy the taxes, the taxes levied a good the group levied insured the property of city of the owners have a some B. T. U. at 7:30. We provother the owners hereinafter described, scribed, which there were formour B. T. U. will continue to grow | which taxes were levied for the for the year 194), by the howe of JOHN TODINNON AND WIFE,

Odell Blank white 1 bit 5 2 17 Mrs. Oma Cachron, 1 1st \$ 8.40 Jess Curtis, 2 for-1.40 S G Garwood, I lot 70.00 Della Green, I lot H. B. Moore, 2 but-Mary S McCall I ad 18.20 Mrs. John Scales, 1 fol 2.80 Roy Swinger, 1 for 3,50 John Wyatt, 2 lots

This August 15, 1146 G C SEMESTREE

Tax Collector for Teren of Hardward

ADMINISTRATOR AND DELLE

Having quedified 38 15 County, N. C., Mr. (14 (1994)) 14.00 persons haven claim 3.50 Estate to Ch. signed proof to be 23.61 this notice will be placed in 4,90 said Estate will prise 185.92 mediate settle occur 2.27 This America 25, 1946.

HARRY I

3.50 said estate will please presonue to hear

Estate of C B Jones.

140 SOUTH CAROLINA TARCINIS COLVER

IN THE SUPERIOR COURT ECUSION HOLLAND BILLIE HOLLAND

and that an action entitled 30 ft West 50 ft. South 48 West and consider description of said east corner of the Bryson tract; and as above has been commenced in 50 ft, South 61° West 50 ft, South land 42. H. Saperior Court of Haywood 66 West 50 ft., South 61 FOURTH THACT Admining the 418 P. to the Northest corner of West 50 ft., North 76 West 42 ft. land of Green Smallers, Welch, Bryan tract theree S 2 W. 210 Founds the hands of mater. 30 ft. West 50 ft., North 69° 30 ft. described a stake and S 87° 12 ft F 50 ft. North 69° 45 ft. West 50 ft., North 69 45 ft. West 50 ft. North Balsom on the annual of those ning. Contacting 200 acres.

15 30 ft. East 50 ft. North 5 30 Knoh on the West and of same SECOND TF ACT the annual for the same of the Clock. appear at the office of the Clerk ft, West 50 ft., North 45. West 50 and in the VIII-on and Welch line same at a Balson to con the line tan Counts, and answer or demur to 30 ft. West 30 ft., to a stake in Knoh and the mean Balsam Moun. Allison on the top of Jain Knoh 7 on the countries and action on the 1 D. Hood's line of the Queen tain and the Jackson and Haywood about 872 2 from the Radroad

STATE OF YORTH CAROLINA

THE VIALUE HAVINGOD.

STATE OF NORTH CAROLINA, COLUMN TOWNSHIP TO STATE OF THE IN THE SCPERIOR COURT MARY POHANNON, Planefiff

IN A. D. BERRING, Trustee, 4 To J. D. Brotti, Individually, 2.05 E. E. M.L.E.V., JB., Administrator of J. D. HOOD, deceased

67.48 be pleaded in bit of new rest instale, but and heing in Haywood E. 50 ft., N. 49 30 ft. E. 50 ft., N. serution of lend.

4.20 thereon All person with last to and Jackson Country, North Caro-43 30 ft. E. 50 ft., N. 33 30 ft. SINTH THACK Adjourne the tree to June Sandh and there in-

on South side of Bound Knob and taining 31,9 acres,

No. 97, page 252, which said dead 45 0, E. 22 1 P to a corner, E. 20 P, N. 44 E. scription of said lands

South 48 7 ft. West 103 P to a Queen, to J to Food Treetee, by Davis, Trustee, to J. D. Head T2 62 HFS TVG L FURGUSON, Minimis- White Dak stump, and a stake doct district virus 26, 1925, and Trustee, by dead dated Sept. 12 fraters of Estate of J. W. FER-Hood's and Bryson's and Smather's which word don't duly of record 1925, and which you don't don't do for the corner; thence South 3. West 15.5 in the office of Best and Deeds on record in the office of the Reof Banks of North Carolina, er's corner; thence South 28 30 page 223, which and deed and Trust No. 95, nage 24 which successor in interest to Citizens of West 80 P, to a stake on a small page 323, which and deed and Trust No. 95, nage 24 which successor in interest to Citizens of the west 80 P, to a stake on a small page 325, which and deed and trust No. 95, nage 24 which successor in interest to Citizens of the west 80 P, to a stake on a small page 325. | Piank and Trust Company | ridge Bryson's and Smather's cor- for full and moundable description hereby made for full and warphote description hereby made for full and warphote description of said for warphote description of said for the full and description of said for the full and description of said for the full and full and description of said for the full and full and description of said for the full and full and full and full and description hereby made for full and ful A W Feyerson, deceased.

EORFET BRYSON, W. R. FRANCIS. Trustoe, FELIX E. AlCONTROL OF STREET STREET, SALSTON BRYSON, W. R. FRANCONTROL OF STREET, FELIX E. AlCONTROL OF STREET, SALSTON BRYSON BRYSON STREET, SALSTON BRYSON CIS. Trustoe. FELIX E. AlLEV, GEORGE E. SMATHERS.

And wife MAY I. SMATHERS.

Defendants

Defendants

Under and by varior of an execution of the small from the Superior Court of fixwood County in the above en
thought from the Superior Court of fixwood County in the above en
thought from the above en
thought from the above en
thought from the Superior Court of fixwood County in the above en
thought from the Superior Court of fixwood County in the above en
thought from the Superior Court of fixwood County in the above en
thought from the Superior Court of fixwood County in the above en
thought from the Superior Court of fixwood County in the above en
thought from the Superior Court of fixwood County in the above en
thought from the Superior Court of fixwood County in the above en
thought from the Superior Court of fixwood County in the above en
thought from the Superior Court of fixwood County in the above en
thought from the Superior Court of fixwood County in the above en
thought from the Superior Court of fixwood County in the above en
thought from the Superior Court of fixwood County in the above en
thought from the Superior Court of fixwood County in the above en
thought from the Superior Court of fixwood County in the above en
thought from the Superior Court of fixwood County in the above en
thought from the Superior Court of fixwood County in the above en
thought from the Superior Court of fixwood County in the above en
thought from the Superior Court of fixwood County in the above en
thought from the Superior Court of fixwood County in the above en
thought from the Superior Court of fixwood County in the above en
thought from the Superior Court of fixwood County in the superior Court of the fixwood County in the above en
thought from the Superior Court of the fixwood County in the September, 1946, at twelve a september, 1946, at twelve a september, 1946, at the door of the fit, N. 29° 30 ft, W. 50°, N. 42° of Religion Newtonson Theorem N. 16° and being on the watershed of the wine will be north Carolina, offer the largest bidder for the fit being bidder for the fit being bidder for the fit bi to the furthest bidder for X to 30 ft X 30 ft X 33 ft on his of Great W 17 of John Coeffet decreased to the barbon of the sale type of the following the first of Hand, acreased, Hester I. Fergus H. N. 11°, 30 ft. W. 50 ft., N. 37, word and Jack on the in Porter and wife Hester I. Ferguson, to administrative of Estate of 30 ft. W. 50 ft., N. 41° 30 ft. W. 50 Dec. Gar. 1985, 25° 30 ft. E. J. D. Hood, Altrich deed is dated

E. 50 ft, to the top of the County Lands at Kate " Days, James Fees terseets with the sent J. C. Welch 52.22 the undersigned forthwith.

FIRST TRACT Reginning 6 feet

2.80 This the 16th day of An . 1807 North, of White Oak stump and the lower edge of road; thence N others as follow:

14.30 R C JONES, who metades take, corner of J. D. Hood, R. J. 60° up the top of said ridge 192 FIRST TRACT Remaining at a This the 12th-one of Aug., 1946

154 SUMMONS BY PUBLICATION Hood's road as located and sure in the same find conveyed by N 8 E, 344 P veved and runs parallel to said R. J. Brason ind. w.r.s. May E. N. 13 F. 66 P. N. 2 30 ft E. 41 road as follows: South 83 30 ft Brason, to J. P. Brason, Trustee, by P. N. 30 E. 56 P. N. 16 36 ft. West 50 ft., South 81 15 ft. West deed date Sept 13, 1925, and which F, 47 6 P, N, 14, 21 P, N, 18° 50 ft., South 83. West 50 ft., South said deed is date of pound in the 30 ft. E 67 P, to a Balsam on top 87° 30 ft. West 50 ft., South 64. office of Removed Deeds in book of Jones Emily theme 8, 57, 50 W. 30 ft, W. 50 ft., South 47 West of Deeds of Tiget No. 95, page 324 P, to a stole in the line of The descendant above named will South 43° West 50 fts, South 44 reference is beach, such and for full line S at E, 117 P, to the North-50 ft., South 45 45 ft. West 50 ft., 261, which said dood and record, Bryson's tract, thence with said

and record, reference is hereby themic N So 14 (M 62 P, to a E 14 P, N 7 F 12 P. made for full and complete de Stake in the R. V. Welch line: 64 P. N. 2, F. 16 P. N. 63

Robert Bryson and others BEGIN, or less NING on a mountain Spanish oak. THE ABOVE described lands be. THE ABOVE described lands

J. W. Ferguson, deceased, Gurney Rt., N. 6° W. 50 ft., N. 25° 45 ft. 2002 Pt. Aug. Do. December Contains July 4st, 1926, and data of record

5.60 estate are hereby noticed to the Greene F. Sansther, and wife, May 30 ft., F. 50 ft., N. 19 30 ft. 50 ft., and in the rather of the esten of and hoursely a lighten-11.85 same, duly certified, with the time E. Smathers now have or at any N. 18, 30 ft. E. 50 ft. N. 30, E. 50 ft. or their side deed others on the North John M. 26.25 N. C. on or before the 16th of the independent in said action had in 30 ft. E. 50 ft. N. 15, E. 50 ft. N. and record an appear of the North John M. 16, and the independent in said action had in 30 ft. E. 50 ft. N. 15, E. 50 ft. N. and record an appear of the rule of the said action had in 18, N. 18, So ft. E. 50 ft. N. 15, E. 50 ft. N. and record an appear of the rule of the said action had been said action had in 18, N. 18, So ft. E. 50 ft. N. 15, E. 50 ft. N. and record an appear of the rule of the rule

Branco and G. F. Smathers lands ft. to the point of beginning, Con-double the treation top of Cut Bulge and the me that ridge N. 28.00 1567 Aug 16-23-30 Sept 6-15-30 28 feet south and below J. D. THE ABOVE described land be- 18 E 20 P A 22 20 H E 41.5 P, 1565 Aug 16-23-30 Sept 6

of the Superior Court for Haywood H., North 32 West 50 ft., North 3 and runs with the ton of Jones of the representatives of David J. D. Hood's line of the Queen tan and the Jackson and Haywood about 872 7 from the Railroad tract, 38 ft., below his road survey. County lines as tollows N. 71 said point of becoming being the first and days thereafter there with his line South 68 14 E 14 P. N. 63 30 ft E 10 P. S. ft. said point of becoming being the first demanded in the complete with his line South 68 14 E 14 P. N. 63 30 ft E 10 P. S. ft. said point of becoming corner of ft. East 59 P. to a stone thence 52 E 28 P. S. 50 E 5 P. S. 21 the Days bands as the beaming corner of South 3 43 ft. West 21 P. to the 30 ft E 3 P. S. 50 E 5 P. S. 21 the Days bands as the beaming corner of the Guerritan point of the Chirch of the Superior Count. Howwood County and a road right of way 76 feet F 13 P. S. 64 E 10 P. S. 75 stake in the first bine of the wide beginning on 4 op of a hill 30 R. E 17 P. N. 56 30 ft. of the Days Lands N. 47 W with East of G. E. Smathers' house at 79-30 ft of the Davis Lands N at W with the Western end of the Public E. 17 P. N 55 F 9 P. S 79 30 a 3 variation for the modile with Boad that leads from Balsam Gap ft. F. 24 P. N 35 40 ft E 17 P., Brown and Crawtopi line 430 P., to G. E. Smathers and near road S 79 30 ft E 20 P. S 58 15 ft which point is at or fiver the West ALT PERSONS will take notice station No. 3350 of the Hood Road E 24 P S 73 30 P E 42 P S 52 edge of the Hower random on Brythe finite remed hereby makes survey and running with said road E 30 P, to a Buch at Bir Stump son's Tract, which rocal is also at a blad on the having as located and surveyed by S M. Gap, S 37 P 11 P, S 56 E 18 the top of Cut out Mr., the new with be to substitute the State's prison | Parker to Robert Bryson line, in P. S. 68, 20 H. E. 22 P. S. 50 | the top of Cut off M. Hones with be been at 1946. MI persons | cluding said road bed and road E. 19 P. S. 18, 30 H. E. 22 P. S. 50 | the top of Cut off M. Hones with the been at 1946. MI persons | cluding said road bed and road E. 19 P. S. 18, 30 H. E. 22 P. S. 50 | the top of Cut off M. Hones with the been at 1946. MI persons | cluding said road bed and road E. 19 P. S. 18, 30 H. E. 20 P. Thereof with the restriction and about the top in the said Bryson's line | Containing 3.8 S. 6, 30 H. M. E. P. S. 50 | 30 H. B. 20 P. Thereof with the restriction and about the top in the said Bryson's line | Containing 3.8 S. 6, 30 H. M. E. P. S. 50 | 30 H. B. 20 P. S. 18, 40 P. S. 6. E. 42 S. 19 P. S. 21 P. S. 22 P. S. 22 P. S. 19 ing the same lands conveyed by W 20 P S 9 J 23 P S 89 25 P N 36 I 16 P period the George E. Smathers and wife, 16 D F 30 P S 7 22 D F 36 P, Northermost fine of the flower Emma Smathers, to J. D. Hood, S 65 22 D F 3 P, to a Spanish garden on Beyone Fault thence Trustee, by deed dated Sept. 14. Oak in County line, also Bryson's continuing along the top of Cut 1928, and which said deed is diffy corner themse with said Bryson's Off Mt. N 22 8 13 11 N 16 of record in the office of Register line S 43 7 ft W 103 P, to a W 34 P, N 12 1 32 P N 38 of Deeds in book or Deed of Trust White Cak Stumps themse N 3 E 10 P, N 22 E 11 P, N 18 thence with the R A Welch line P to the beginning Containing THIRD TRACT: Adjoining lands \ \times 36 36 ft \ \times 36 15 to the he- 582/2 acres, excluding, however, of G E. Smathers, J. D. Hood, "finance, Contamined 203 acres more about 32.2 acres, which he within the finals of the Bryson Tenet

on top of County line ridge, Hoods that the same hard conveyed by being the same hards conveyed to and Rryson's corner, and runs John M. Grosen and wife Ethel Kate T. Davis and W. Tow on

CARL C. ANDERSON

HENRY

DONALD DUCK


5.60

4.20


5.60


4.90

2.80









BY WALT DISNEY







