Legal Notice

EXECUTRIX NOTICE Having qualifed as Executrix of the estate of Pritchard Gibson Adams, deceased, late of Duplin North Carolina, this is to

immediate payment. This the 1st day of April, 1983.

BANKRUPTCY AUCTION Randy H. and Sandra A. Futrell, Debtors

Saturday, April 9, 10 A.M.

Directions: Take Hwy. 41 East from Wallace, NC to 1 mile West of Chinquapin, NC to SR No. 1964. Go approx. 1.4 miles to location. Watch for signs

Inspection: Fri., Apr. 8, 1983; 12 noon to 4 pm REAL PROPERTY


A real nice 3 bedroom, ranch style, brick home w/2 car garages, large patia w/swimming pool, 1½ baths on 10.42 acres of land on paved highway. Beautiful country setting. Land has large equipment shelter w/workshop, hog houses.


PERSONAL PROPERTY

1	2 Motorola radios	6' camper shell
	1974 Reanoke tobacco cropper	1965 GMC w/grain b
1	when the first of last	A/C 4-row corn plant
1	1979 Dodge van, customized	1977 Long 460 tracto
1	1977 Dodge truck	A/C 16" disc harrow
1	John Deere 16' disc	Lily 4-row cultivator
1	Lity 2 row cultivator	Holland 2-row tobacco
l	Hawk cropping machine	4' bush hog
1	5 tobacco trailers	1,000 gal. water tank
1	110 gal. tobacco sprayer	2 - 500 gal. fuel tank
1	3 - 250 gal. fuel tanks	2 - fiberglass 110 gal
	1 grain auger	1 - 100 gal. fuel cart
1	and the second	

NOTE: Trustee reserves the right to sell property in such order, lot or lots as in the best interest of the estate and to withdraw any property prior to sale.

TERMS: Real Property: 5% cash day of sale, balance on closng in 30 days. Personal Property: Cash or approved check





notify all persons having claims against the estate of said deceased to present them to the undersigned on or before October 7, 1983, or this notice will be pleaded in bar of their racovery. All persons in-debted to said estate please make

(/pum

...tanks

Faison, NC 28341 4-28-4t-KJA-pd

STATE OF NORTH CAROLINA COUNTY OF DUPLIN FILE NO. 83 SP 30 :.. I HE GENERAL COURT OF

JUSTICE SUPERIOR COURT DIVISION BEFORE THE CLERK NOTICE OF SALE KEN BALL, executor of the Estate of Sybil Thippen,

REBA WHALEY BALL and hus-band, CHARLIE BALL: BERNICE L. FOSTER and husband, ERNEST FOSTER and BUDDAL. FOSTER BOYETTE and husband, KEN-NETH BOYETTE: RODNEY J. FOSTER and BAPTIST CHIL-DREN'S HOMES OF N.C., INC.

Under and by virtue of an Order of the Superior Court of Duplin County, made in that certain special proceedings entitled "Ken Ball, Executor, vs. Reba Whaley Ball, et als" and signed by the Honorable John A. Johnson, Clerk of Superior Court of Duplin

The undersigned Commissioner, will on the 30th day of April, 1983 at 12:00 noon, on the premises, offer for sale, to the highest bidder, for cash, but subject to confirmation by the Court, that certain tract of land, lying and being in Limestone Township, Duplin County, North Carolina and more particularly described as

That certain lot, tract or parcel of land lying in Limestone Township, Duplin County, North Carolina, bounded on the North by N.C. Hwy #24, on the West by Jerry Jarman and on the South by Arthur Langley and on the East by a field road.

BEGINNING at a stake on the South side of N.C. Hwy #24, said stake stands South 73 1/2, West 47 feet from power pole #38 said stake also being 60 feet from the center line of said N.C. Hwy #24.; thence, tine of said N.C. Hwy #24,; thence, with the side of said N.C. Hwy #24, South 85. West 105 feet to a stake, said stake being 60 feet from the center line of said N.C. Hwy #24; thence, South 25, East 221 feet to a inch iron pipe, and North 09 degrees 22 minutes 20 seconds West 452.00 feet to a 1/2 inch iron rod at the head of a ditch, the stake; thence, North 85 East 105 feet to a stake on the side of a field Northeast corner of Allen Teachey and V.H. Rouse's land; thence road: thence, with the side of the With the ditch and the line of Teachey and Rouse North 77 degrees 55 minutes 00 seconds field road North 25, West 221 fee

to the beginning containing. (1/2) of (1) One acre, more or less. West 209.08 feet to a 1/2 inch iron And being part of the Deed rod, the Southeast corner of W.B recorded in Book 412, page 147 of the Duplin County Register of Deeds office.

Registry to which reference is had. This sale will be subject to prior

open for ten (10) days for upset

This the 28th day of March, Fredric C. Hall, Commissioner,

NOTICE OF SALE

Hawes land; thence 7. With the Hawes' line, and to and with a ditch North 09 degrees And also being the same land 47 minutes 00 seconds East 579.18 feet to a 1 inch iron pipe at the described in that certain deed dated November 8, 1960, from intersection of two ditches, the Southwest corner of T.T. Harrell's Arthur Langley and wife, Thelma Langley to Linwood Ralph Kenland (Book 602, page 191); thence nedy and wife, Eva Elizabeth With the Harrell line and a Kennedy, as recorded in Book 540, page 416 of the Duplin County ditch South 81 degrees 23 minutes

05 seconds East 266.11 feet to a 1-1/4 inch iron pipe at the inter-section of two ditches, the Southliens and encumbrances, if any. A east corner of T.T. Harrell's land; ten percent (10%) deposit will be required of the highest bidder at the sale and all bids will remain

With the Harrell line and a ditch North 06 degrees 22 minutes 45 seconds East 136.55 feet to a 1-1/4 inch iron pipe at the inter-section of two ditches, the South-west corner of Joe McMillan's land

(Book 440, page 195); thence 10 With the McMillan line and a ditch South 60 degrees 24 minutes 15 seconds East 150.66 feet to a 1-1/4 inch iron pipe at the

Intersection of two ditches, the Northwest corner of Allen Teachey and V.H. Rouse's land (Book 558, page 51); thence With the Teachey and 11.

use line and with a ditch South 07 degrees 42 minutes 10 seconds West 687.38 feet to a 3/4 inch iron pipe at a turn in the ditch; thence 12. With the Teachey and Rouse line and with a ditch and beyond, South 10 degrees 07 minutes 00 seconds East 753.51 feet to the point of beginning.

CONTAINING 9.08 acres, more or less, shown as Tract 1 on a map entitled. "Survey for Hilburn Moore Estate," dated Nov. 29, 1982, as recorded in Map Book 11, page 107, of the Duplin County Registry, and being that land de-scribed in a Deed to Hilburn Moore

and Rena H. Moore, his wife, as recorded in Book 411, page 492, and being part of that land described in a Deed to Hilburn Moore and his wife, Wilma Cavenaugh Moore, as recorded in Book 487. page 303, of the Duplin County SECOND TRACT: BEGINNING at a railroad spike in the center of S.R. No. 1148, the Northwest corner of William T. Smith's lot (Book 805, page 751), said railroad spike being located North 72 degrees 50 minutes 25 seconds West 685.91 feet, North 80 degrees

1148 North 81 degrees 26 minutes 00 seconds West 110.00 feet to a 14 minutes 50 seconds West 1715.07 feet, and North 81 degrees 24 minutes 30 seconds West 627.17 railroad spike, the Northwest corner of William T. Smith's lot: feet, and North 81 degrees 26 minutes 00 seconds West 110.00 feet from a nail and cap in the centerline intersection of S.R. No. 1148 and N.C. Hwy. No. 11, and

> With the Smith line South 10 degrees 07 minutes 00 seconds East 418.00 feet to a 1 inch iron pipe in a ditch and in the line of Marion Sasser's land (Book 839, page 645); thence

> With the ditch and the Sasser line North 81 degrees 26 minutes 00 seconds West 122.56 feet to a 1-1/4 inch iron pipe in the intersection of two ditches and in the line of Allen Teachev and V.H. Rouse's land (Book 599, page 395);

With the Teachey and Rouse

line, and with a ditch and beyond North 09 degrees 26 minutes 05 seconds West 413.17 feet to a 1/2 inch iron pipe in the center of S.R. No. 1148; thence

With the center of S.R. No. 1148 South 82 degrees 55 minutes 20 seconds East 116.39 feet to the point of beginning, CONTAINING 1.09 acres, more or lass, shown as Tract 2 on a map entitled "Survey for Hilburn Moore Esuic., dated Nov. 29, 1982, as recorded in Map Book 11, page 107, of the Duplin County Registry, and being part of that land described in a Deed to Hilburn Moore and his wife, Wilma Cavenaugh Moore, as re-corded in Book 487, page 303, of the Duplin County Registry

The foregoing Tract 2 is subject however, to the rights and privi-leges in William T. Smith, his heirs and assigns, in and to that portion of a sectic tank line that is wintin the metes and bounds of Tract 2 hereof.

The highest bidder, at said sale will be required to make a cash duposit of ten percent (10%) of his bid as evidence of good faith. This the 28th day of March,

1983. H.E. Phillips, Commissioner 4-28-4t-P&P-199

NOTICE OF SERVICE OF PROCESS BY PUBLICATION

In the General Court of Justice District Court Divison NORTH CAROLINA

DUPLIN COUNTY THOMAS LEE'SMITH, Plaintiff

CELESTINE B. SMITH. Defendant 4-28-4t-RLW-33

Notice Effective Monday , April 4th **Store Hours: OPEN 8:00 A.M. CLOSE 7:00 P.M.**

Quinn's **True Value & Variety**

Kenansville



SAILING SHIPS

AS EARLY AS 3000 B.C., OR EVEN BEFORE, MEN HAD LEARNED TO NAVIGATE ON THE NILE, AND SHIPS FOR THIS PURPOSE WERE BUILT. SOME OF THE PHARACHS HAD OCEANGOING VESSELS ALSO FORMING THE FIRST NAVIES OF THEIR TIME. MANY OF THE BOATS ON THE NILE WHICH WERE USED FOR FISHING AND FOWLING WERE MADE BY TYING BUNDLES OF PAPYRUS REEDS TOGETHER AND DALIBING THEM WITH PITCH



THE ISRAELITES WERE NOT A SEAFARING PEOPLE BUT THEY CARRIED ON TRADE USING THE SEAWAYS. SOLOMON CONDUCTED COMMERCIAL ENTERPRISES THROUGH HIS FLEET OF SHIPS BUT THESE TRANSIENT EFFORTS WERE MORE OR LESS DEPENDANT ON THE PHOENICIAN SAIL-ORS WHO MANNED THEM. SOME OF THESE SEAGOING VESSELS WERE PROPELLED BY SAILS ALONE - OTHERS BY SAILS AND OARS.



bids.

4-28-4t-L&H-89

NORTH CAROLINA

DUPLIN COUNTY

With the center of S.R. No. 1148 North 82 degrees 55 minutes 20 seconds West 10.02 feet to a 1/2 inch iron rod; thence 3. With Mattie Dail's line runs thence North 08 degrees 41 minutes 20 seconds West 232.27 feet to a 4. With Mattie Dail's line South

79 degrees 32 minutes 40 seconds West 106.37 feet to a 1/2 iron pipe in the line of Allen Teachey and V. H. Rouse's land; thence 5 With the Teachey and Rouse

b With the leachey and House line as follows: North 09 degrees 49 minutes 15 seconds West 21.74 feet to a 3/4 inch iron pipe. North 27 degrees 07 minutes 20 seconds West 40.00 feet to a 1/2 inch iron thence pipe, North 10 degrees 22 minu 40 seconds East 57.00 feet to a 3/4

The Duplin Times-Progress Sentinel, April 7, 1983

TO: CELESTINE B. SMITH

Take notice that a pleading seeking relief against you has been filed in the above entitled civil action. The nature of the relief being sought is as follows: The Plaintiff seeks to obtain an abso-lute divorce on the grounds of one year's separation. You are required to make de-fense to such pleading no later

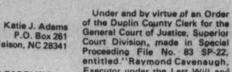
than May 10, 1983, and upon your failure to do so the party seeking service against you will apply to the court for the relief sought

1983.

This the 25th day of March, ROBERT L. WEST Attorney for Plaintiff 202 N. Pine Street Warsaw, N.C. 28398

(919) 293-4919

Page 11



Executor under the Last Will and

Testament of Hilburn Moore, De-ceased, et al vs Aaron Moore and

wife, Nellie Moore, et al," the undersigned Commissioner, will, on the 29th day of April 1983, at 12

on the 29th day of April 1983, at 12 noon, at the Duplin County Court-house door in Kenansville, North Carolina, offer for sale to the highest bidder for cash all those certain tracts of land lying and being in Island Creek Township, Duplin County, North Carolina, and more particularly described as follows:

FIRST TRACT: BEGINNING at a

3/4 inch iron pipe in the center of the pavement of S.R. No. 1148, the

Northeast corner of William T. Smith's Jot (Book 805, page 751),

said iron pipe being located North 72 degrees 50 minutes 25 seconds West 685.91 feet, North 80 degrees

14 minutes 50 seconds West 1715.07 feet, and North 81 degrees

24 minutes 30 seconds West 627.17 feet from a nail and cap in the centerline intersection of S.R. No. 1148 and the N.C. Hwy. No. 11, and rus theore.


With the center of S.R. No.

and runs thence

thence

Now we can take a bit of the edge off that date that strikes terror in the hearts of American taxpayers. With an NCNB IRA, you can ease your taxes by:

ADILLO



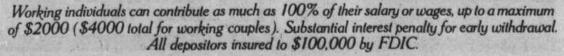
1. Contributing now or before April 15, and taking your deduction in either 1982 or 1983, whichever works best for you. 2. Avoiding taxes on the interest your IRA earns every year, until you start withdrawing money from your account.

And, even people who have a pension plan where they work can also invest up to \$2000 a year in an IRA with us. (If

you're a working couple, you can also invest up to \$4000.)

The new IRA at NCNB. One of the biggest tax breaks in American history is right in your neighborhood.

Come see us. But do it before you file your 1982 taxes. So that you can get started on the first of your many happy returns.





SPONSORS OF THIS PAGE URGE YOU TO ATTEND THE CHURCH OF YOUR CHOICE THIS SUNDAY

HOLMES' JEWELERS Front Street, Kenansville All Occasion Plaques, Jewelry and Repair Needs Ph: 296-1443

CAROLINA MOBILE HOMES

Ph: 298-4447 Beulaville, N.C.

WHALEY'S AUTO & WRECKER SERVICE Beulaville Phone - 298-3844

> JACKSON'S IGA STORES Beulaville - Kenansville - Pink Hill Jimmy Jackson and Employees

KENANSVILLE DRUG STORE & FAISON PHARMACY

Doc Brinson, Earl Hatcher, Julie Lane

QUICK SALES Pink Hill Ph: 568-4450

BEULAVILLE GARMENT COMPANY, INC.

WHALEY SUPER MARKET

Beulaville Monk Whaley

NEW W. H. JONES CO., INC.

Pink Hill Ph: 568-3171

WEST AUTO PARTS CO.

Warsaw- Kenansville - Beulaville

EAST COAST OPTICAL CO.

Worthington B Jg., N. Main St., Kenansville **Complete Eye Glass Service** Ph: 296-1782

BEULAVILLE ANTIQUE & FURNITURE CO.

Orzo Thigpen Hwy 24 E., Beulaville Ph: 298-3476

JONES FOOD STORE, INC. Kenneth Jones Beulaville

MILLER HARDWARE

Main Street, Beulaville Sampson Paints Available! Ph: 298-3337