Legal Notices North Carolina, Chowan County. NOTICE OF RE-SALE OF VALUABLE REAL ESTATE Under and by virtue of the power of sale contained in a certain Deed of Trust executed by F. M. Ward, and wife, Alethia F. Ward, to J. N. Pru-den, Trustee, dated March 27, 1947, made in the payment of the indebted ness thereby secured, the undersigned, J. N. Pruden, Trustee, did on Tee ay, the thirtieth (30th) day of Januar ary, 1951, at twelve o'clock noon, of fer for sale at mubic biddings to the ary, 1951, at twelve o'clock noon, of fer for sale at mubic biddings to the ary, 1951, at twelve o'clock noon, of fer for sale at mubic biddings to the ary, 1951, at twelve o'clock noon, of fer for sale at mubic biddings to the ary, 1951, at twelve o'clock noon, of day, the thirtieth (30th) day of Janu-ary, 1951, at twelve o'clock noon, of-fer for sale at public biddings to the highest bidder for cash at the Cho-wan County Court House door in Eden-ton, N. C., the real estate described in said Deed of Trust and hereinafter of Deeds of Chowan County. described, when and where there appeared, among others, Carolyn J. White, who bid the sum of Twelve cat farm, or that part of the Wildcat Thousand (\$12,000) Dollars for said real estate, subject to 1951 taxes, said described, when and where there apeq; and whereas the undersigned, J. N. Pruden, Trustee, did on the 31ts day of January, 1951, file a written report of said sale in the office of the Clerk of Superior Court of Chowan County, N. C., and whereas on Febru real estate, subject to 1951 taxes, said bid being the last and highest offerary 9, 1951, C. A. Perry paid into the hands of the Deputy Clerk of Superior Course

Court of Chowan County, N. C., the the same being the amount re-

Court House door in Edenton, N. C. offer for re-sale at public biddings to the highest bidder for cash, a certain tract of land lying and being in Cho-wan County and State of North Carolina, and more paricularly described as

formerly belonging to John F. Fore-hand, Dossey Ward, the Welch Mill Pond and others, containing 106 acres, more or less, described in a deed from ning, containing two and one-half more or less, described in a deed from Mary F. Deans, Commissioner, to J. M. Forehand, dated September 19, 1891, recorded in Book "B", page 569, and being the second tract conveyed to J. L. Forehand by J. M. Forehand and wife, by deed dated January 15, 1920, and registered in Book "O", name 124 hoth in the Public Registry page 124, both in the Public Registry of Chowan County, to which deeds and those mentioned therein, reference is made for more particular descrip-tion and chain of title. Being the same real estate conveyed to F. M. Ward by John F. White and wife, by dead duly recorded in the office of the deed duly recorded in the office of the Register of Deeds of Chowan County, North Carolina.

Bidding will start from \$12,650.00, subject to 1951 taxes. Dates and posted this twelfth (12th) day of February, 1951.

J. N. PRUDEN,

Trustee.

white's corner, thence down Virgil White's corner, thence down Virgil White's corner, thence down Virgil White's line a Southerly course thirty-seven yards, thence a Southerly course sixty-six yards to William Drew's line, then down William Drew's feet); thence along said Johnson's line line on Easterly course to thirty-seven wards to 'the first station being the said Speight's to Basterly course to thirty-seven in a Northwardly direction to the Pax-ton Read (being about 140 feet); thence along said Johnson's line in a Northwardly direction to the Pax-ton Read (being about 140 feet); thence along said Johnson's line in a Northwardly direction to the Paxsum of \$650.00, as an upset or yards to the first station, being the ton Road (being about 140 feet); increased bid for said real estate, same real estate conveyed to Frank thence along the said Paxton Road in the first station. the same being the amount re-suired by law, and whereupon on the same date said Deputy Clerk en-the same date said Deputy Clerk enthe same date said Deputy Clerk en-tered an order requiring the under-signed, J. N. Pruden, Trustee, to ad-vertise said real estate for re-sale as required by law; now therefore, under and by virtue of the power of sale con-tained in said Deed of Trust and said Carolina.

bounded as follows, viz: Beginning in Yeopim Road, which follows: That part of the Calvin Brinkley-Deans farm lying on the North side of the Virginia Road adjoining the land the Virginia Road adjoin iron rod; then South 71/2 deg. West, ning, containing two and one-half acres, as per map hereto attached, made by P. Matthew, May 15th, 1916. And being the same real estate con-veyed to the County Board of Educa-tion of Chouran County by W. F. Lation of Chowan County by W. E. Jor-dan and wife, by deed dated June 8, 1916, and recorded in Deed Book M, pages 584, 585, in the office of the Register of Deeds of Chowan County. will be sold separately but the right to sell buildings separate from land is hereby reserved, together with the right to reject any and all bids. Dated and posted this 19th day of February, 1951. THE BOARD OF EDUCATION OF CHOWAN COUNTY, G B Potton Chairman

G. B. Potter, Chairman. W. J. Taylor, Secretary. J. N. Pruden, Attorney. feb22Mar1,8,15,22

EXECUTORS' NOTICE

lic biddings to the highest bidder for

and the instruments in the instruments in the instruments in the instruments in the instrument in the September 12, 1940, recorded Septemruns from Edenton to Perquimans line, at the junction of the road, to Greenfield, thence along last named road South 73½ deg. East, two hun-dred and sixty-two (262 ft.) feet to an income and the South 71½ deg. The to an income and the south 71½ deg. East, two hun-dred and sixty-two (262 ft.) feet to an income and the south 71½ deg. East, two hun-dred and sixty-two (262 ft.) feet to an income and the south 71½ deg. East, two hun-dred and sixty-two (262 ft.) feet to an income and the south 71½ deg. East, two hun-tion mathematical state and the south real estate conveyed by V. D. Jones and wife, Nellie E. Jones, V. D. Jones and wife, Nellie E. Jones, to W. E. Littlejohn by deed duly recorded in the office of the Register of Deeds for Chowan County, N. C. Dated and posted this 30th day of January, 1951.

J. N. PRUDEN, feb1,8,15,22mar1 Trustee.

ADMINISTRATRIX NOTICE Having qualified as Administratrix of the estate of Caleb S. Ambrose, deceased, late of Chowan County, this is to notify all persons having claims against the said Caleb S. Ambrose, deceased, to exhibit the same to the undersigned on or before the 20th Each tract of land above described day of January, 1951, or this notice will be pleaded in bar of recovery thereon. All persons indebted to the estate will please make immediate

payment to the undersigned. Edenton, N. C., this 20th day of January, 1951, A. D.

ALLIE E. AMBROSE, Administratrix of Caleb S. Ambrose, deceased. Jan25,feb1,8,15,22,Mar1c

North Carolina,

feet to the beginning, being lots G 3 on the edge of the Quarter Road Ex-and J containing 7.4 acres and being the same land conveyed by Dr. Dillard to Warren Hassell December 4, 1905, the first station 8 chains, containing whose deed is registered in Bookpage

Tract No. 2: That tract of land be-ginning at "C" in edge of Dillard's Lane, then S. 65 deg. E. 52 4/5 poles NOTICE OF SALE OF VALUABLE 48 poles to stake "D" in Dillard's Lane, then S. 25 deg. W. 32.20 poles along then S. 25 deg. W. 32.20 poles along the Eastern edge of Dillard's Lane to Under and by virtue of the power of the Eastern edge of Dillard's Lane to sale contained in a certain Deed of Trust executed by W. E. Littlejohn to Dillard's Plot registered in Book B. page 267 in Chowan Count, containing

10 acres more or less. Both of the above described tracts of and being the same conveyed to V. D. Jones by Jenny P. Vann and Myra V. Holland, Executrices of C. S. Vann, deceased, Trustee, by deed dated January 4, 1934, and duly recorded in the office of the Register of Deeds for Chowan County, North Carolina.

The lot of land beginning on the edge of Dillard's Lane at station D, then running S. 65 deg. E. 48 poles to a stake in the ditch line between Dillard and W. Y. Warren, then N. 161/2 deg. E. 36 4/5 poles to another stake

poles to station E in Dillard's line, then S. 25 deg. W. 36 poles along the Eastern edge of Dillard's line to station D, place of beginning, being Lot No. 7 on Dillard's Plat which is registered in Book H, page 267 in office of Register of Deeds for Chowan County, to which reference is made, containing 10 acres. Being the same real estate conveyed to V. D. Jones and wife, Nellie E. Jones, by Dr. R. Dillard by deed dated November 1, 1895, and duly recorded in Book D, page 426 in the of fice of the Register of Deeds for Cho. wan County, North Carolina.

The land in Edenton Township, be inning on the edge of the Quarter Road Extended at station No. 4, John R. Clark, Jr.'s corner, thence running Southeastwardly along John R. Clark Jr.'s line to station No. 13, said Clark's Southeast corner, thence running South 47 West 81/4 chains to station 12, thence Northwestwardly parallel with Clark's line to station No.

no Use Despairin' Time for Repairin'!

W. M. RHOADES SHOE REPAIR SHOP

EDENTON, N. C. 429 S. Broad St. Phone 378

18 1/5 acres more or less and being Lot F of the Jones Mill Pont Tract and being the same land conveyed to said R. H. Dick by Dr. R. Dillard by deed dated January 25, 1904, and registerto a stake, a line between Dillard and the W. Y. Warren land, then North 16.50 deg. E. 32 poles to another stake in the same ditch, then N. 65 deg. W. 16.80 deg. E. 32 poles to another stake in the same ditch, then N. 65 deg. W. 1900 a plot made by David Cox registered a plot made by David Cox registered the state of R. H. Bachman, deceas-against the said R. H. Bachman, de-ceased, to exhibit the same to the state the state of R. H. Bachman, deceas-against the same to the state the state of R. H. Bachman, deceas-to the state of R. H. Bachman, deceas-tot in office of Register of Deeds of Cho-wan County in Book H at page 601

wan County in Book H at page 601 b is hereby made for more particular description and chain of title. Being the same real estate conveyed to V. D. Jones by R. H. Dick and wife, by deed dated January 10, 1924, and duly recorded in Book P, page 169 in the office of the Register of Deeds for Chowan County, North Carolina. Be-ing the same real estate this day con-veyed to Wallace White by V. D. Jones veyed to Wallace White by V. D. Jones and wife, Nellie E. Jones, by deed duly recorded in the office of the Register of Deeds for Chowan County, North jan25,feb1,8,15,22mar1c

Dated and posted this 30th day of January, 1951.

J. N. PRUDEN, eb1,8,15,22mar1 Trustee


EXECUTORS' NOTICE

Having qualified as Executors of the estate of R. H. Bachman, deceasdersigned on or before the 20th day of January, 1952, or this notice will be pleaded in bar of recovery thereon. All persons indebted to the estate will please make immediate payment to the undersigned.

Edenton, N. C., this 20th day of January, 1951, A. D.

ANNIE WALKER BACHMAN AUGUSTUS W. BACHMAN Executors of R. H. Bachman.

deceased.



Each \$1.00 invested this year in NATURAL CHILEAN NITRATE of SODA PAYS BIG, EXTRA PROFITS!

300 lbs. of Chil-

ean Nitrate in-

creased yields

bu. per acre.

200 to 300 lbs.

of Chilean Ni-

trate produced 150 to 200

pounds more

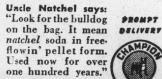
of oats 35-40

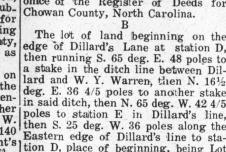
COTTON

HERE'S WHY: Nitrogen content - all nitrate nitrogen ... fast-acting ... completely available . . . the only natural nitrate in the world.

Sodium content - contains 26% sodium (equivalent to 35% sodium oxide) . . . sodium is essential to maximum yields ... substitutes for potassium, where lacking, and makes soil phosphate more available . . . helps 'sweeten" the soil.

Other plant foods-natural traces of iodine, manganese, potassium, magnesium, boron, calcium, iron, sulphur, copper and zinc.



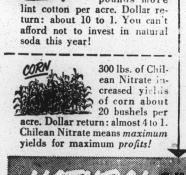


C



For foot health and comfort ask for "STEERHEAD" genuine leather soles.

67



Dollar return: almost 4 to 1.

Chilean Nitrate also improves

the feeding quality and the pro-

tein content of forage crops.

North Carolina Chowan County. NOTICE OF SALE OF VAILUABLE

feb15,22jnpc

REAL ESTATE

Carolina, the undersigned will on Sat-urday, the 24th day of March, 1951, at

1. The public school property (lot and buildings- on the North side of Free-mason Street, Edenton, N. C., being same used for many years for public school purposes, colored race. Being the same real estate described in the Condemnation Proceeding entitled "Board of Education of Chowan County vs Eligib Hathaway and oth-

Straight BOURBON Whisky

Chowan County. The undersigned, having qualified as

North Carolina,

Executors of the Estate of T. W. Berryman, Deceased, late of Chowan Trust executed by Wallace White to Under and by authority of Section County, this is to notify all persons 115-86, General Statutes of North having claims against said estate to present them to the undersigned on or twelve o'clock (12:00- noon at the Chowan County Courthouse door in or this notice will be pleaded in bar made in the payment of the indebted

| This 15th day of January, 1951. | |
|---------------------------------|---|
| T. A. BERRYMAN | |
| D. H. BERRYMAN | |
| Executors of T. W. Berryman. | 1 |
| Jan18,25,Feb1,8,15,22c | 1 |
| North Carolina | ľ |

Chowan County. NOTICE

The undersigned, having qualified County vs. Elijah Hathaway, and oth-ers, Trustees," recorded September 3, 1904, in Deed Book I, No. 1, pages 181-182 in the office of the Register of Deeds of Chowan County, N. C.

Chowan County. NOTICE OF SALE OF VALUABLE REAL ESTATE Under and by virtue of the power of sale contained in a certain Deed of J. N. Pruden, Trustee, dated February 28, 1944, and recorded in Book No. 53, pages 120, etc., in the office of the Register of Deeds of Chowan County, Edenton, N. C., offer for sale at pub-lic auction to the highest bidder for cash the following described school-house sites, together with the build-ings located thereon, lying and being in Chowan County, N. C., to wit: 1 Edenton, N. C., offer for sale at public biddings to the highest bidder for cash, the following described real estate, lying and being in First Township, Chowan County, North Carolina, to wit:

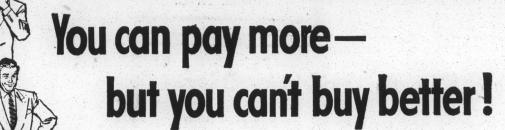
A Tract No. 1: That part of the Makely Tract of land beginning on the edge of East Lane at stake No. 4, the Northeast corner of Allen Johnson's land, then South 16.50 degrees West 736 feet to a ditch, the dividing line between this land and Sam Reeves Deeds of Chowan County, N. C. 2. Bounded on the North by the lands of E. M. W. Moore, on the East by the Virginia Road, on the South by the then South 73.50 degrees East along

> 86 PROOF FOUR YEARS OLD

> > 210 PT.

340 A/5 QT.

PHULAGELPHIA. PA



CHECK FORD IN ALL DEPARTMENTS-, YOU'LL FIND

WE'RE BUYING FOR THE FUTURE WE'RE BUYING A FORD"

Check the colors in Ford's new Luxury Lounge Interiors. They're custom matched with outside colors. Check the dozens of other new features. New Automatic Ride Control blots out bumps. Automatic Mileage Maker squeezes the last ounce of power out of every drop of gas! And new Fordomatic* gives you the finest, most flexible automatic drive ever!

Edenton, N. C.

West Hicks Street

COME IN AND "TEST DAIVE" A

Albemarle Motor Company