PAGE TWO-B

THE CHOWAN HERALD, EDENTON, NORTH CAROLINA, THURSDAY, OCTOBER 22, 1970

Edenton Woman's Club Girl Scout News This Is The Law By Robert E. Lee By Pat Bond, Scribe Contributes To Hospital On Tuesday, October 13, the ily purpose doctrine" in re- that of principal and agent, ligently causes another. I'he in Virginia, could 'I'om Grey FAMILY CAR

Chowan made contrib Edentor Woman's Club.

The check was presented to cials. .

Sunday afternoon at 2 P M Following is a resume con cerning the origin of the Ne-

gro organization:

which to the lives of the people by en- tions by members. couraging them to become ally, aesthetically, economica club.

College Honors Edenton Resident

The names of five outstanding athletes, a former coach and a former publicity director were added to the Waynesburg (Pa.) College Sports Hall of Fame in connection with the 1970 homecoming day ceremonies Saturday.

The athletes are Arnold Koepke of Trafford; Nick George of Edenton, both for football; the late George Karmarkovich for besketball and whose mother resides near Johnstown; George Lewis of near Sharon, for wrestling and George (Sooner) Shelton for track and who

resides at Bridgeton, N. J. The former coach is Dr. James M. Miller, the school's first wrestling mentor and currently residing at Sarasota, Fla., and the publicity director is John L" (Bris) O'Hara, AP's national All - American who still resides at Waynesburg.

Induction ceremonies were held prior to the kickoff be-

of his generation. Never weighing more than

Furnishings for another L. Reeves, parliamentarian, E. room at the new 61-bed L. Byrd, S. N. Fayton, F. A.

Our first project was buy-Thomas M. Surratt, hospital ing equipment for the playadministrator, by club offi- ground and paying for the services of a supervisor for

Surran expressed the con-tinued community support of and varied projects. For the year 1969-70 we gave recognition to a Girl Club graduate, brought Christmas cheer to the shut-ins, honored retired teachers and equipped

who wanted to make her new Chowan Hospital. The community a better place in money for the hospital was live by enriching derived from personal dona-

aware of their needs cultur- Mesdames M. L. Griffith, E. L. Barnes, E. M. Collins, M. ally and provide a wholesome B. Collins, E. G. Bembry, N. recreation for the youth, in- P. Wilson, J. Cole, E. Rascoe, vited the following ladies to S. L. Reeves, R. L. Satterfor the purpose of organizing gen, E. L. Byrd, A. C. Blair, M. G. Horton, L. D. Bond, E.

Mesdames A. C. Blair, M. L. Walker, J. B. Sessoms, F. H. Griffith, treasurer, A. V. Modlin, F. A. Parker, C. C. Sharp, secretary, O. S. Charl- Cox, F. T. Sessoms, F. L. ton, vice president (deceased), Blount, A. B. Slade, B. M. N. B. Hicks, F. L. Blount, S. Twine and Miss Z. R. Banks.



power of a steam hammer." JAis talents were finally re-

warded when he was picked or the Associated Press All-State first team in 1941 and talso an honortable mention on squad.

ATTENDS MEETING

tween Waynesburg and Ge- sistant cashier of Peoples North Carolina, and addi-East 70.8 feet; South 49 deg. 50 min. Page 263, in the office of the NOTICE OF SALE OF REAL East 70.8 feet; South 28 deg. Page 263, in the office of the NOTICE OF SALE OF REAL George wound up his ca- and her guest, Mrs. Mear- farm may be obtained by £5 min. East 99.1 feet; South County, North Carolina. reer in 1941 and played with plene Peeples, attended the contacting the undersigned 3 deg. 25 min. West 139.9 This sale will be subject to Chowan County. brilliance at guard in rnany fall meeting in Wirston- commissioners. of Waynesburg's most notable Salem of the N. C. Group of Dated and posted this 14th

Hospital have been Parker, president, I. J. Evans, possible by a \$1,000 F. H. Modlin, T. M. Clarke ion last week by and Miss E. E. Foreman, who the three parts of the prom-Black recover from Joe White pleasure, is held liable for the the pleasure of the family his composed the club song. stood for the laws.

Mrs. Stutzman gave the pacords. We sang songs to end states there has been adopted implied, of such owner. the meeting.

girls had a Court of Honor. Joe White permits his 18- spect to automobiles. Our troop, No. 757, and Troop years-old son to use the fam- Under this doctrinc, the of the family automobile and cause he is the actual wrong- Brown? 719 were in the ceremony. On ily car on a date. The son, owner of an automobile, the member of his family doer. The father is liable be- No. Virginia does not have a table were three green while carelessly and negli- which is furnished to the driving it. By placing the cause it was his agent that the "family purpose doctrine"

ise and the yellow candles a judgment for the personal negligent acts of any mem- affair and business.

Yes. In North Carolina and be driving it for pleasure to recover damages from tending a football game in sylvania and New Jersey are. trol leaders their patrol a limited number of other with the consent, express or either Joe White or his son. Virginia. If the son negli- among the other jurisdictions what is known as the "fam- The relationship created is the personal injuries he neg- while driving the automobile Continued on Page 5

existing between the owner son is liable in this case be- recover damages from Bill

in respect to automobiles. In Virginia, the son would be

years-old son to use the fam-

The District of Columbia. injuries he has sustained? ber of the family who might Sam Black should be able ily car for the purpose of at- Maryland, Delaware, Penn-

A minor child is liable for gently injures Tom Grey that do not have the "family

Chowan Herald Lega! Advertisements

NOTICE OF RE-SALE West 374 feet; North 60 deg. stitute Trustee, by instru- and wife, Vonda Lee Hall, Highway No. 32 marked by a on October 28, 1970, at 3

Third Township, Chowan County, N. C.

County, N. C., made in the North 55 deg. 30 min. West TOBER 30, 1970, at the Court 90.6 feet; North 44 deg. West bidder for cash the R. O. West 131.5 feet; North 63 deg. scribed as follows: Blanchard Estate Farm, con- West 73.9 feet; North 29 deg.

Chowan County, N. C., and North 23 deg. 45 min. West Hill Road leading from Center restrictive covenants of rec- described as follows: more particularly described 1:6.0 feet; being the Jacob Hill to Cisco Station, and be- ord. Notice of Re-sale.

The Opening Bid on This ed January 5, 1970, and duly feet; North 3 deg. 30 min. Twine and C. F. Coston prop- cess over \$1,000.00 bid. as if hereto attached or branch and South 42 deg. 40 the first call described above \$1,000.00, such increase bid 41 min. East 1,586 feet to an ning. for the terms and conditions

The maps of this property min. West 131.3 feet; South the parties of the first part 1970.

are on file for inspection in 66 deg. East 284.3 feet; South by deed of A. L. Twine and the office of the Clerk of 10 deg. 20 min. East 187.9 wife, dated April 2, 1955, and Mrs. Evelyn B. Keeter, as-Superior Court at Edenton, feet; South 49 deg. 50 min. recorded in Deed Book 11, Oct 8 15 22 29 Bank & Trust Company here, tional information on said East 10.0 feet, South 31 deg feet; South 25 deg. East 214.5 lien of all unpaid taxes.

House door in Chowan Coun- 90.4 feet; North 89 deg. West 13th day of November, 1970, din and wife, by deed dated along said highway North 40 Carolyn B. White, et vir, ty, Edenton, North Carolina, 91.6 feet; N. 84 deg. West the property described in July 18, 1967, and recorded deg. 05 min. East 100.32 feet dated June 11, 1957, and offer for sale to the highest 111.9 feet; N. 60 deg. 30 min. said deed of trust, and de- in the office of the Register to the point of beginning, more particularly described

That certain lot located on North Carolina.

min West 70.3 feet; South 46 the Western edge of said said Clerk.

143.6 feet; South 68 deg. 55 same property conveyed unto

GARLAND L. ASKEW,

Register of Deeds, Chowan PROPERTY

undersigned Commissioner

L. Blount, Defendants," the un-

Under and by virtue of an teet; South 56 deg. 40 min. The highest bidder will be Order of the Clerk of the periods of football greatness. National Association of Bank His style and accomplish. Women Cktober 17-18. His style and accomplish. His style and the style accomplish. His style and accomp

Mrs. Fannie A. Parker, a room for patients in the R. O. Blanchard Estate Farm 15 min. West 308.7 feet; North ment dated September 10, lot, and extending back North- stake and iron pipe at the o'clock P. M., at the Court 15 min. West 308.7 feet; North 1970, recorded in Deed Book erly from Central Drive be- Southeast corner of the land House door in Edenton, 58 deg. 45 min. West 265.9 128, pages 698 and 699, in the tween parallel lines 100 feet of Clemon Holley and running North Carolina, re-sell at feet; North 58 deg. 50 min. Chowan County Public Reg- to the C. B. and Neppie Briley thence North 58 deg. 20 min. public auction to the highest derived from personal dona-tions by members. Members not shown are: order of re-sale of the Su-perior Court of Chowan 38 deg. 15 min. West 163 feet; indebtedness thereby secured, Richard Henry Hardin and running thence along said Those two (2) certain perior court of Chowan County, N. C., made in the special proceedings entitled "Julian D. Blanchard, et als, Petition Ex Parte," the un-56 deg. 45 min. West 229 feet; North 55 deg. 30 min. West 207.6 feet; North 56 deg. 45 min. West 229 feet; North 57 deg. 15 South 17 deg. 39 min. tracts or parcels of land, to-dersigned Substitute Trustee 1954, and recorded in the Special and the formation and running thence along said Those two (2) certain at the direction of the holder wife by Ralph R. Hall and ditch South 17 deg. 39 min. tracts or parcels of land, to-dersigned Substitute Trustee 1954, and recorded in the 39 min. East 133 feet to a cor- in Second Township, Chowan between the biology active to the biology active her home in September, 1945, field, O. G. Jones, V. S. Prid-for the purpose of organizing gen. E. L. Byrd, A. C. Blair, A at NOON ON FRIDAY, OC- North 54 deg. West for cash, at the Courthouse the Identical real property mill. Last our Western line of Garland H. Asbell and wife, 116.5 feet; North 55 deg. West Door in Edenton, North Caro- conveyed to James D. West rod in the Western line of Garland H. Asbell and wife, lina, at 12:00 Noon, on the and wife, by Richard H. Har- N. C. Highway No. 32; thence Ann Asbell, by deed of

of Deeds for Chowan County, containing 3.34 acres.

as set forth on an attachment Spivey-Edward Ward-R. O. ing also on the West side of The highest bidder at said on the West right of way line is North 16 degrees East 841 to and made part of this Blanchard Estate corner and the old right-of-way of the sale will be required to im- of N. C. Highway No. 32, said feet from the Northern edge running thence South 33 deg. Suffolk and Carolina Railroad mediately make a cash de- beginning point being 546.3 of the right of way of the West 104.4 feet; South 41 deg. Company and beginning in posit not to exceed ten per feet Southwest from the road leading from Small's West 104.4 feet; South 41 deg. the Western edge of said cent of the amount of the bid Southeast corner of the John Cross Roads to Tyner, and Farm Will Be \$101,000.00 West 132.6 reet; South 39 deg. right-of-way at the corner of up to and including \$1,000.00, Baker property, said begin- running thence along the subject to a timber deed dat 83 deg. 30 min. West 641.5 the A. L. and Bertha L. plus five per cent of any ex- ning point being also de- edge of said N. C. Highway ed January 5, 1970, and duly feet; North 3 deg. 50 min. erty, thence Westwardly and This sale shall remain open ner of the Joe L. Holley East 7.7 feet to the center of recorded in the office of the East 6.5 feet; North 3 deg. chip, thence decontrol of the days following the heirs property; thence from a ditch; thence South 80 de-Register of Deeds of Chowan 30 min. East 217.3 feet; North along the C. F. Coston prop- for ten days following the heirs property; thence from a ditch; thence South 80 de-Register of Deeds of Chowan 30 min. East 217.3 leet; North erty line one hundred eleven preliminary report of sale for said beginning point North 70 grees, 30 minutes East along County from W. J. P. Earn- 48 deg. 45 min. West 179.0 erty line one hundred eleven preliminary report of sale for said beginning point North 70 grees, 30 minutes East along

G. S. Holler & Sons Lumber West 112.9 leet, South 65 deg. ty-four (44) yards to a point; exceeding the reported sale 48 min. East 120 feet along at the line of W. T. Eason Company, Inc., which timber West 85.0 feet; South 42 deg. ty-four (44) yards to a point; exceeding the reported sale 48 min. East 120 feet along at the line of W. T. Eason deed is by reference express- 40 min. West 126.2 feet to the thence Eastwardly and keep- price of ten per cent of the the run of the swamp to an- thence North 80 degrees West deed is by reference express. 40 min. west 126.2 feet to the there baseward of and heep price of the per other point in the run of the 350 feet along the said Eason ly made a part of this notice center of a bridge over said ing exactly forty-four (44) first \$1,000.00, plus five per other point in the run of the 350 feet along the said Eason is if hereto attached or branch and South 42 deg. 40 yards between this call and cent of any excess above swamp; thence South 70 deg. line to the point of begin-

the termination of the Ward- one hundred therein edge of Clerk of Superior Court, in of way line of said N. C. of the ditch above referred

map. Substitute Trustee. tate" prepared by W. Leslie thence along the line of other

therein as follows: 3. A one-half undivided in- 1. Beginning at an iron ituate in Third Township, 4 deg. 20 min. East 54.4 feet; the West side of the Center This property is subject to terest in that tract of land pipe on the East side of N. C. Beginning at an iron pipe of W. T. Eason, which pipe scribed as the Northeast cor- No. 32, North 16 degrees County from W. J. P. Earn- 43 deg. 45 min. west 179.0 (111) yards to a point in the advance bid, and anyone deg. 41 min. West 1,588 feet the center of said ditch 350 tardt, Jr., and Russell E. feet to a branch, thence down (111) or F. Control to making a point in the advance bid, and anyone deg. 41 min. West 1,588 feet the center of said ditch 350 Lardt, Jr., and Russell E. feet to a branch, thence down (11) gates to a point in the making an advance bid shall to a point in the run of the feet; thence South 16 degrees Twiford, Commissioners, to said branch South 72 deg. said C. F. Coston property making an advance bid shall to a point in the run of the feet; thence South 16 degrees H. S. Hofler & Sons Lumber West 112.9 feet, South 65 deg. the four (44) words to a point; exceeding the reported sale 48 min. Fact 120 four of the line of the line to the line to the line of the

the termination of the Ward. one hundred eleven (111) being deposited with the iron pipe in the West right 2. Beginning at the center South 49 deg. 45 min. West the aforesaid right-of-way; cash, or by certified check or Highway No. 32; thence South to, which point is North 16 This sale will also be 139.3 feet; North 48 deg. 30 thence Southwardly and along cashier's check satisfactory to 27 deg. 00 min. West 120 feet degrees East 848.7 feet from and a subject to the 1970 deg. 20 min. West 102.9 feet; right-of-way forty-four (44) The property is being sold ginning, and the same being road leading from Small's on the following described 32, North 16 degrees East 282.7 feet to a post; thence Reference is expressly made along the line of other propto a certain map entitled erty of said Carolyn B. "Map of subdivision of prop- White, South 74 degrees East erty of Lawrence Holley Es- 348 feet to an iron pipe;

the said Carolyn B. White by

Carolyn B. White, dated May

24. 1957, and duly filed for

registration in said office of

Register of Deeds for Chowan

County on June 7, 1957, said

plat and deeds and those in-

struments mentioned therein

made part hereof for further

The bid will start to J. B.

A ten per cent cash deposit

J. A. PRITCHETT,

This October 8, 1970.

Morgan, Registered Surveyor property of said Carolyn B. and now duly recorded in White, South 16 degrees Map Book 4, page 74, in the West 250 feet to the center






180 pounds, George played Jordan, Route 2, Edenton, is with new spiritual, fervor one of 1.73 practice teachers and skill which few others from East Carolina University could ever match. Once de- now in 84 public schools in scribed as "a player who North Carolina and Virginia. could wedge through a mere She is teaching at Fike High slit in the line or one play, School in Wilson. dive over the line of scrim-

mage or gallop down field in broken - field puff up a very small insplendid touchdown-all with the grace dividual.



"And what is good for our town is good for us. That's why we're saving our money at home."



Edenton Savings & Loan Assn.

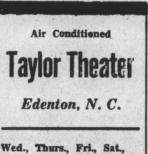
A Safe Place To Slave Since 1905 322.S. Broad St. - Edenton, N. C.

PRACTICE TEACHER

102 West Eden Street, GREENVILLE - Svlvia L. Edenton, N. C. Telephone 482-4441. RUSSELL E. TWIFORD Commissioner. 203 North Road Street, Drawer 709. ElizaLeth City, N. C. Telephone 335-7447.

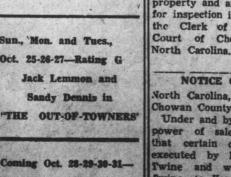
A very small honor can R. O. Blanchard Estate Farm Third Township

> Chowan County, N. C. Beginning at a pine tree. being the common corner of the lands of Earl Parks, E. N. Jordan, C. W. Byrum and R. O. Blanchard Estate, and running thence North 62 deg. 50 min. West 187.4 feet: North



Oct. 21-22-23-24-Rating G Walt Disney's **Double Feature** "THE LOVE BUG"

and "THE JUNGLE BOOK"



Rating R Joe Namath and Ann-Margret in "C. C. & COMPANY"

45 deg. 20 min. East 188 feet; tee ten (10%) per cent of the Proceedings entitled "John South 61 deg. 15 min. East bid at the sale. 194.7 feet; South 70 deg. 30 This the 12th day of Oc- George A. Holley, deceased, min. East 201 feet; South 34 tober, 1970. (s) GERALD F. WHITE, line Holley Jordan, Charlie deg. 50 min. East 134.8 feet; South 70 deg. 30 min. East Substitute Trustee. Frank Holley, Margaret Hol-227.3 feet; South 71 deg. 30 Exp Nov 5

min. East 180.6 feet; North NOTICE OF SALE OF REAL 65 deg. 30 min. East 423 feet; PROPERTY North 78 deg. East 247.7 feet;

South 71 deg. 30 min. East State of North Carolina, 379.5 feet; North 81 deg. 20 County of Chowan.

min. East 244 feet; North 48 Under and by virtue of the on the 2nd day of November, deg. 35 min. East 261.2 feet; power of sale contained in a 1970, at 12:00 o'clock noon, at North 74 deg. 30 min. East certain Deed of Trust exe- the Courthouse door in Eden-2,031.8 feet to a pine tree. cuted by James D. West and ton, North Carolina, offer for for 10 days for advance bid. being the point and place of wife, Dora D. West, dated sale to the highest bidder or beginning, together with all July 19, 1967, and recorded in bidders for cash those tracts easements or rights of way Book 85, page 303, of the of- or parcels of land lying and running with or connected to fice of the Register of Deeds being in Third Township, the title to this property for for Chowan County, North Chowan County, North Caro-64 deg. 45 min. West 177.9 ingress and egress to and Carolina, default having been lina, and more particularly feet; North 61 deg. 50 min. from the State Highway. made in the payment of the described as follows:

This tract containing 163 indebtedness thereby secured 1. Beginning at a point in acres and being bounded on and said deed of trust being the Western right of way line the North by the lands of L by the terms thereof subject of N. C. Highway No. 32 G. Ward: Victoria Ward; Ed- to foreclosure, the undersign- marked by an iron axle, beward Ward; Jacob Spivey and ed Substitute Trustee, Gar- ing the Southeast corner of Earl Parks; on the East by land L. Askew (who was the property of John Baker E. Bunch, late of Chowan Hollowell, Jr., at \$30,080.00. the lands of E. N. Jordan; on designated as Substitute Trus- and running thence North 67 County, North Carolina this the South by the lands of C. tee for the aforesaid deed of deg. 20 min. West 1,458 feet is to notify all persons hold- will be required of the suc-W. Byrum and E. N. Jordan trust by the terms of a cer- along the line of John Baker ing claims against the estate cessful bidder on the day of and on the West by the lands tain instrument dated Oc- to a stake in the run of a of L. G. Ward and E. N. Jor- tober 2, 1970, and recorded in branch; thence down the run them to the undersigned on with the bid. dan and being a portion of Deed Book 29, page 1, in the of said branch South 34 deg. or before the 22nd day of the property described on a office of the Register of 30 min. West 200 feet, South plat prepared by Eugene Jor- Deeds for Chowan County) 40 deg. 21 min. West 190 feet, dan dated November 11, 1968, will offer for sale at public South 26 deg. 08 min. West entitled "R. O. Blanchard Es- auction to the highest bidder, 60 feet, South 58 deg. 08 min. tate" and a certain court map for cash, at the Chowan Coun- West 70 feet, South 24 deg. ertitled "Blanchard vs Ward" ty Courthouse door in Eden- 56 min. West 60 feet, to the in File No. 68-CvD-118, which ton, North Carolina, at 12:00 Northwest corner of the Wamaps are by reference ex. noon on the 30th day of Oc- dell Bonds and Mary Bonds pressly made a part hereof tober, 1970, the property con- Butt land; thence South for a more particular descrip- veyed in said deed of trust, deg. 41 min. East 1,586 feet to tion of the above described the same lying and being in an iron pipe in the Western property and are now on file Edenton Township, Chowan right of way line of N. C. for inspection in the office of County, North Carolina, Highway No. 32; thence North the Clerk of the Superior bounded and described as fol- 27 deg. 00 min. East 426.3 Court of Chowan County, lows: feet, along said highway to

That certain lot with all the point of beginning con-Oct 22 29 buildings and improvements taining 17.31 acres, excepted - thereon located on the North herefrom are those five tracts

North Carolina, North Carolina, Chowan County. Under and by virtue of the power of sale contained in that certain deed of trust of Lot No. 60, as designated power of sale contained in that certain deed of trust of Lot No. 60, as designated power of sale contained in the "Property of R. D. Dixon" Fwine and wife, Katherine rwine, to Kenneth G. Cum-C. E., dated May 20, 1940, and 10, 1955, and recorded in Book 69, page 135, in the of fice of the Register of Deeds Book 1, page 13, in the of Carolina, and under and by margin of Central Drive, and wife, Linde Book 69, page 135, in the of Carolina, and under and by margin of Central Drive, and wife, to kenther the subdivision of tract of land and being con-very ed by George A. Holley, Jr., Made-C. Hollowell, to J. A. Prit-Book 69, page 135, in the of-fice of the authority vested feet to a point, the Southerst the Northers margin of Central Drive, and wife, Linde Book 69, page 135, in the of-fice of the authority vested feet to a point, the Southerst the undersigned as Sub-corner of the Balph R. Hall the Western line of the Western side beginning at a point in the of the subdivision of tract of land and being con-very ed by George A. Holley, Jr., Made-C. Hollowell, to J. A. Prit-ment. Exp Nov 12 Mortics OF RE-SALE Book 1, page 13, thence West-State of Deeds in the Balph R. Hall the Western line of N. C. bidder of mid doed of trust FOR QUICK RESULTS NOTICE OF SALE side of Central Drive, and abutting on the Western side

virtue of the authority vested feet to a point, the Southeast 2. Beginning at a point in I will, at the request of the in the undersigned as Sub-corner of the Raiph R. Hall the Western line of N. C. holder of said deed of trust,

W. Graham, Administrator of porated with the descriptions 30 minutes West 350 feet to of the tracts of land above the point of beginning. described and made part Both of said tracts con-hereof. Both of said tracts con-taining 2.2 acres in the ag-Petitioner, vs. Winnie Made-

This sale is made subject gregate and being a part of to taxes for 1970 and subse- the same land conveyed to ley Boatwright, George Holquent years. ley, Jr., and Bertha Holley The highest bidder for each Tract No. 5 of deed duly re-Blount and husband, Herman

tract shall make a deposite of corded in the office of the ten per cent (10%) of the Register of Deeds for Chowan dersigned Commissioner will first \$1,000.00 bid and five per County in Book of Deeds No. cent (5%) of the amount in 10, page 289; and being described as per plat of W. excess of \$1.000.00.

Leslie Morgan, Surveyor, dat-cd June 10, 1957; also see This sale will remain open This 2nd day of October, the Prudential Insurance 1970. Company of America to said

JOHN W. GRAHAM, Commissioner.

Oct 8 15 22 29c

EXECUTOR'S NOTICE In the General Court of Justice Superior Court Division

Before the Clerk Having qualified as Execu- description and chain of title.

cf said deceased to present sale to guarantee compliance April, 1971, or this notice

will be pleaded in bar of any recovery thereon. All per- Pritchett, Cooke & sons 'indebted to said estate Burch, Attorneys, will please make immediate Windsor, N. C. payment-

This 15th day of October, 1970. LENA I. BUNCH and

LEWIS E. BUNCH. Executors of the Estate of Thomas E. Bunch, Deceased Merrill Evans, Jr., Attorney at Law,

P. O. Box 74,

70

Edenton, N. C. Exp Nov 12

TRY A HERALD

Oct 15 22 EXECUTOR'S NOTICE

Trustee.

In the General Court of Justice Superior Court Division Having qualified as Execu-tor of the estate of Myrtle Davis Watson, late of Chowan

> is to notify all persons holding claims against the estate of said deceased to present them to the undersigned on

County, North Carolina, this