THURSDAY, JANUARY 27, 1949

Mississippi River, while two-thirds of the meat is eaten east of the file with copies for defendants, or Mississippi.

NOTICE OF SUMMONS

STATE OF NORTH CAROLINA. CHEROKEE COUNTY. IN THE SUPERIOR COURT

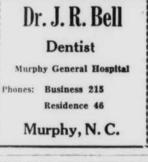
Summons Docket No. 3827 CHEROKEE COUNTY. AND THE 27-4tc TOWN OF ANDREWS, Plaintiffs VS.

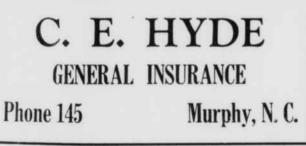
J. H. Gregory, and wife, Geneva Gregory, and C. A. Gregory, Guardian of J. H. Gregory. Defendants

The defendants, J. H. Gregory, and wife, Geneva Gregory, will take notice that an action entitled as above has been commenced in the Superior Court of Cherokee County. close the lien of taxes due plaintiff by defendants for the years 1928 through and including 1948, against the lands of said defendants in of Andrews. Valleytown Town Township, Cherokee County, North Carolina, to-wit

Lots 7 and 8 in Block 9 of the Wells Addition of the Town of Andrews, Cherokee County, N. C. said lands being fully described in the complaint now on file in this action, reference to which is hereby made for more full description.

And for the further purpose of condemning the said lands to sale to satisfy said taxes, tax liens. interest and costs of this action, and to forever bar and foreclose all right, title, estate, interest, claim and lien of defendants in and to or upon said lands; and the said defendants will further take notice that they are required to be and appear before the Clerk the Superior Court of Cherokee County, North Carolina, at his office in the Courthouse in Murphy. N. C., within Twenty (20) Days after the 17th day of February, 1949, to-wit, on or before the





in this action, which is now on the plaintiff will apply to the This the 17th day of January. 1949

J. L. HALL Clerk of the Superior Court of Cherokee County, N. C.

NOTICE OF SALE OF REAL ESTATE NORTH CAROLINA.

CHEROKEE COUNTY IN THE SUPERIOR COURT Summons Docket No. 3773 CHEROKEE COUNTY, Plaintiff

VS. Fred F. Dalrymple and Wife, Cas-Dalrymple; P. B. Ferebee North Carolina, to fore- Judgment Creditor, Defendants By virtue of authority vested in me by a judgment of the Superior Court of Cherokee County, North Carolina, in the above entitled action, I will on Saturday, February 12, 1949. at 12:00 Noon, at

the Court House door in Murphy. Cherokee County, North Carolina offer for sale to the highest bidder for cash the following described lands in Notla Township, Cherokee County, North Carolina:

Being 30 acres more or less, in Notla Township, Cherokee County and bounded as follows: On the North by Eliza Hughes on the East by Hobart Hughes; on

the South by Sam Hughes; and on the West by Ross Hatchett. This the 12th day of January 1949

HOBART L. MCKEEVER 27-41c Commissione

NOTICE OF SUMMONS STATE OF NORTH CAROLINA.

IN THE SUPERIOR COURT Summons Docket No. 3864 CHEROKEE COUNTY, Plaintiff

T. Cook and Wife, Annabelle Cook; Euggene Cook and Wife Defendants The defendants Eugene Cook and wife, Gladys Cook, will take notice that an action entitled as above has been commenced in the Superior Court of Cherokee County, North Carolina, to foreclose the lien of taxes due plaintiff by defendants for the years 1930, 1931, 1932, 1933, 1934, 1936. 1938, 1941, 1946, 1947 and 1948

FIRST PARCEL: A certain claim and lien of defendants in H. Smith adjoining the lands of Whitcombs said defendants will further take Smith and All Unknown Heirs at Court for the relief demanded in and Cozads and others, and bound- notice that they are required to be Law of James H. Smith, will take ed as follows, viz.

BEGINNING on a large Span- Superior Court of Cherokee ish Oak on the point of a ridge County. North Carolina, at his ofrunning from thence North 75 fice in the Courthouse in Murphy, East 160 poles to a pine near on top of a ridge; thence South 15 East 100 poles to a leaning Chestpoles to a stake; thence North 15

West 100 poles to the Beginning, as by the plat hereunto annexed doth appear, together with all woods, waters, mines, minerals, bereditaments and appurtenances of the said land belonging as appertaining, containing 100 acres in

Cherokee County, North Carolina Book No. 8 (33) page 576, dated 26-4tc September 10, 1901 Being the land conveyed to W

B. Cook by Governor Charles B. Aycock (State Grant) recorded in Book 33 at page 576.

Being also the lands conveyed to S. T. Cook and wife, Annabelle Cook by W. B. Cook by deed dated December 7, 1929, and recorded in Book 102 at page 184, reference to which is hereby made.

Certair SECOND PARCEL: tracts or parcels of land in Cherokee County, North Carolina, ad-

top ofthe top of Cook Mountain to a Boundary line of the-

acres more or less.

Isaac Lovingood, containing 25

H. Lovingood, et ux Gillie May Lovingood to S. T. Cook and wife September 22, 1924, and registered in Deed Book 39 at page 373.

by deed dated November 3, 1947, and recorded in Book 165 at page 225, reference to which is hereby made. Said lands being fully described in the complaint now on file in

this action, reference to which is hereby made for more full de scription And for the further purpose

condemning the said land to sale to satisfy said taxes, tax liens

interest and costs of this action

with copies for defendants, or the

plaintiff will apply to the Court

NOTICE

IN THE SUPERIOR COURT

UNIVERSAL C. I. T. CREDIT

VS

menced against him in the Super-

after the 10th day of February.

complaint in said action, or the

plaintiff will apply to the court

for the relief demanded in said

This the 12th day of January

NOTICE OF SUMMONS

IN THE SUPERIOR COURT

Summons Docket No. 3749

CHEROKEE COUNTY. Plaintiff

VS.

J. L. HALL

Clerk Superior Court

complaint.

1949

NORTH CAROLINA.

CORPORATION.

CHEROKEE COUNTY

J. L. HALL

Plaintiff.

complaint

1949

Two-thirds of the country's 10th day of March, 1949, and ants in Murphy Township, Chero- and to forever bar and foreclose Taylor; Mrs. James H. Smith, and ridge to a black oak on an old Donner's line to Delaware Hamby's Two-thirds of the answer or demur to the complaint kee County, North Carolina, to-wit: all right, title, estate, interest, all unknown heirs at haw of James H. Smith, and Defendants parcel of land in Cherokee County, and to or upon said lands; and the The defendants, Mrs. James H.

and appear before the Clerk of the notice that an action entitled as above has been commenced in the Superior Court of Cherokee Coun-North Carolina, to foreclose North Carolina, within Twenty (20) the lien of taxes due plaintiff by Days after the 10th day of Februdefendants for the years 1930 to ary, 1949, to-wit, on or before the 1947, inclusive, against the lands of nut; thence South 75 West 160 3rd day of March, 1949, and said defendants in Shoal Creek answer or demur to the complaint Township, Cherokee County, North in this action, which is now on file

Carolina, to-wit

DESCRIPTION

A certain piece, parcel or lot of for the relief demanded in the land, situate, lying and being in Shoal Creek Township. Cherokee This the 7th day of January County, on the Waters of Shoal Creek adjoining the lands of Ficklesimer and others, and bound-Clerk Superior Court ed as follows

> BEGINNING on a post oak near chestnut tree known as the John Roberson and George Payne corner and runs North with John Picklesimer line down a hill crossing a branch at a beech tree; then up a

small drain near north to the head of said drain near a poplar tree JAMES LEDFORD, Defendant, still running North with John The defendant, James Ledford, Picklesimer line to the top of a will take notice that an action enridge to a black oak tree in A. titled as above has been com-E. Nichelson's line; thence Northeast with Nichelson line to chestnut tree; thence East with the line of John Roberson (Junior) to a rock corner; thence South with ourchase of an automobile, and to said John Roberson's line to a post oak, point of beginning, containing to satisfy said indebtedness; the 100 acres more or less and being parts of tracts Nos. 305, this known as part of George Picklesimer land, heretofore known as part of Rogers land.

EXCEPT one-half minerals. Being the same land describe in a deed dated July 2. 1912, from

George Picklesimer to T Taylor and registered in the office of the Register of Deeds for Cherokee County in Book 58 page 303. reference to which is hereby made for more full and complete descrip-

SECOND PARCEL: A certain tract or parcel of land in Cherokee County, North Carolina, adjoining the lands of A. E. Nichols, G. F. Payne, Elisha Lee and Weldon Payne and others and bounded as STATE OF NORTH CAROLINA. follows BEGINNING on a post oak run-

ning Northwest a conditional line down a hill crossing a branch at a beech at mouth of small branch up said small branch to the top of T. M. Taylor and Wife, Josephine the hill: thence with the top of the

line the A. E. Nichols line; thence line; then an East course with line Southwest with said line to a pine: of Shoal Creek: then up Shoal thence an East course 27 poles to Creek on North side to the begina stake at a wire fence; thence a ning, containing 50 acres, more or South course to a rock on William less, Payne's line; this being a condi-

Payne's line less line and J. F.

dead post oak on the line of G. F

said line with said Payne's to a

post oak, the beginning point.

containing 57 acres of land. more

Being the same land described

n a deed dated May 12, 1923.

from J. H. Smith and wife, Emma

Smith to T. M. Taylor (erroneous-

y shown as I. M. Taylor) recorded

in the office of the Register of

Deeds for Cherokee County in

Book 87 at page 190, reference to

which is hereby made for more full

THIRD PARCEL: A certain tract

or parcel of land in Cherokee

County. State of North Carolina.

adjoining the lands of George

Payne and T. M. Taylor and Dela-

BEGINNING at the mouth of a

crossing on Payne line; then a

line to T. M. Taylor line; then

north with T. M. Taylor's line to

James Donner line; then with 26-4te

and complete description.

or less.

ware

bounded as follows:

n Shoal Creek Township.

Being the same land described tional line; thence East with said in a Deed from T. M. Raper and William Payne's line to a Chest- Lon Raper and wife, Cora Raper, nut; thence Southeast with William to T. M. Taylor, dated November 1st. 1923, and registered in Book Payne's line to a pine knot: thence 107 at page 211 in said office, rea little East to a dead pine in a ference to which is hereby made, iand; thence a North course to a for more full and complete descrip-Payne's; thence Northeast with

Said lands being fully described in the complaint now on file in this action, reference to which is hereby made for more full description

And for the further purpose of ondemning the said lands to sale to satisfy said taxes, tax liens, interest and costs of this action, and to forever bar and foreclose all right, title, estate, interest, claim and lien of defendants in and to or upon said lands; and the said de fendants will further take notice that they are required to be and appear before the Clerk of the Superior Court of Cherokee County. North Carolina, at his office in the Courthouse in Murphy, N. C., within Twenty (20) Days after the Hamby and others. and 11th day of February, 1949, to-wit, on or before the 3rd day of March In District No. 8 on Shoal Creek 1949, and answer or demur to the complaint in this action, which is now on file with copies for defendbranch that runs by John Rober- ants, or the plaintiff will apply to on old house, runs North side of the Court for the relief demanded

the Branch to George Payne's line in the complaint This the 11th day of January Northwest course with Payne's 1949.

> J. L. HALL Clerk of the Superior Court of Cherokee County, N. C

For Staple Groceries Feed - Family Medicines See Us **Compare Our Prices ROBERT BARKER** NEAR PEACHTREE SCHOOL

NOTICE!

LIST YOUR PROPERTY-GIVE YOUR POLL

NOTICE IS HEREBY GIVEN that the List Takers for Various Townships in Cherokee County will sit at the following places at the time named.

MURPHY PRECINCT

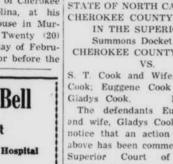
ED WALDROUP, Lister January 13-31

VALLEYTOWN TOWNSHIP

VIC RAXTER, Lister January 10-31

Andrews

Court House



against the lands of said defend-

January Bargains

Men's Overalls-Big Ace, N & W and all other		
brands	\$2.59	F
Boys' Overalls-Sizes 4 to 16	\$1.59	r

ior Court of Cherokee County joining the lands of D. W. Deweese North Carolina, to recover the sum and others, and bounded as folof \$689.12 due by contract on the BEGINNING on a Black Jack on subject the said automobile to sale -branch ridge running down a ridge in a West direction same having already been seized to a small birch on a branch crossing the same and running up a ridge about the same direction to

small piece and pointers the West Lov ingood Homeplace; thence North with the boundary line of said homeplace with its several mates 1949, and answer or demur to the to the beginning, containing 25

Also a certain tract of land Grant No. 10856. conveyed by Deed from E. C. Freeman to acres in the County, State and


26-4tc District aforesaid, adjoining the other parcel of land. Being the lands conveyed by J. CHEROKEE COUNTY

Annabelle Cook by deed dated

Being also the lands conveyed by S. T. Cook and wife. Annabelle Cook to Eugene Cook and wife Gladys Cook

in claim and delivery; and the said defendant will further take notice that he is required to appear at the office of the Clerk of the Superior Court of said County in the courthouse in Murphy, North Carolina, within twenty (20) days

Doys Overalls Sizes 4 to 10		
Boys' Woolen Jackets-Sizes 3 to 8	\$1.98 each	
Boys' Fancy Woolen Plaid Jackets-Sizes 8 to 16	\$2.98 each	
Boys' and Girls' Sanforized Flannel Sport Shirts-Sizes 8 to 18	\$1.65 each	
One lot Boys' and Girls' Flannel Shirts—Sizes 3 to 8	\$1.00 each	
Big Stock Men's Dress Pants	64.95 and \$5.95	
1,000 Yards L. L. Sheeting 4-yard weight		
500 Yards Washfast Prints	25c yard	
1,000 Yards Quadriga Print Regular 5	9c value for 39c	
Sheet Blankets large size		
Single Cotton Blankets		
Double Blankets 5% Wool Satin bound		
Children's Shoes—Boys' and Girls' 250 p Heavy Rubber Soles Star Brand and St	rs. 9's to 11's	
Men's Heavy Solid Back Star Brand Shoe		
One Lot Men's Dress Oxfords		



NOTLA TOWNSHIP **BILL HATCHETT, Lister Every Saturday At My Home** SHOAL CREEK TOWNSHIP FRANK SPARKS, Lister OID I

Oak Fark, Lon Kaper's Store	January	12-13
Dockery's Store	January	14-17
Hiwassee Dam	January	18-19
Collis	January	
Suit	January	22-25

HOT HOUSE TOWNSHIP

See C. C. FOSTER, Lister, at his home after January 16

BEAVER DAM TOWNSHIP

FRED MARTIN, Lister Unaka, Crow's Store January 15 to 31

FINAL CLOSE ON FEBRUARY 1ST.

ALL male persons between the ages of 21 and 50 years are to list their polls during the same time .-- Return of property and giving in of polls are required, under penalities imposed by law.

E. L. SHIELDS, Cherokee County TAX SUPERVISOR