PAGE TWO

## THE CHEROKEE SCOUT, MURPHY, NORTH CAROLINA NOTICE OF SALE OF REAL

ESTATE

-VS-

1924, fromI. S. Thompson and Ad-

die Thompson to T. A. Thompson

and wife, Maude Thompson, refer-

SECOND TRACT: BEGINNING

on a Locust Stake and runs E 1614

THIRD TRACT: BEGINNING on

with the Branch a North direction

36 poles to a rock in the branch,

then Northwest 65 poles to a Black

ence to wheh Deed is made.

DEFENDANTS.

**THURSDAY, MAR. 25, 1954** 


LEGAL der for cash the following describ- Also, a certain tract or parcel of ADVERTISING IN THE SUPERIOR COURT ed lands in Murphy Township, land in Cherokee County, adjoin-Cherokee County, N. C .: ing the lands of A. J. Ashe. Jim SUMMONS DOCKET NO. 3892 NOTICE OF SALE OF REAL A certan tract or parcel of land Dockery, and others, and bounded NORTH CAROLINA ESTATE in Cherokee County State of N. as follows: CHEROKEE COUNTY IN THE SUPERIOR COURT C., adjoining the lands of Milton Said land situated in Murphy CHEROKEE COUNTY SUMMONS DOCKET NO. 3860 Ashe, L. E. Mauney James Dock- Township, on the waters of Bates NORTH CAROLINA ery and others, and bounded as fol- Creek, BEGINNING on a small CHEROKEE COUNTY Black Oak near A. J. Ashe's res- THEODORE T. THOMPSON and G. OSCAR HICKEY and wife, lows: CHEROKEE COUNTY, PLAINTIFF Part of Section No. 9, Grant No. Dockery line 261/2 poles to a small idence, and runs N. with Ashe and wife, MAUDE THOMPSON, VS. . BEGINNING on a stake, near A J. ASHE and wife, JULIA a Spanish Oak Stump, on James Spanish Oak on top of ridge; then By virtue of authority vested in By virtue of authority vested in ASHE, and LEONARD ASHE, and Dockery line, on N. W. corner of S 66 W 34 poles to a small Black me by a Judgment of the Cherokee me by a Judgment of the Cherokee L. E. Mauney's line, and runs Oak near bank of A. J. Ashe road; Superior Court dated the 19 day of Superior Court dated the 11 day of wife, NET ASHE, North James Dockery's line and then S 29 degrees W 912 poles to March, 1954, in the above entitled March, 1954, in the above entitled DEFENDANTS. By virtue of authority vested in Melton Ashe line West 1185 feet to a Black Oak in line of A. M. Ashe action. I will, on Thursday, the action, I will, on Thursday, the me by a Judgment of the Cherokee a stake on Milton Ashe line in the and A. J. Ashe; then E with said 22nd day of April, 1954, at 12 o'- 22nd day of April, 1954, at 12 o'-Superior Court dated the 9th day middle of the road, on the South line 34 poles to Beginning contain clock noon at the Courthouse door of March, 1954 in the above entit- bank of a branch; then with said ing 3-8/10 acres, more or less. in Murphy, North Carolina, offer led action, I will, on Wednesday. road S. 36 W 72 feet to a stake; This the 9th day of March, 1954. for sale to the highest bidder for the 14th day of April, 1954, at 12 then South 58 E 600 feet to a stake o'clock noon at the Courthouse on ridge; then S 36 E 300 feet door in Murphy, North Carolina, to a stake on a ridge; then S 6712 kee County, N. C .: E 535 feet to a stake on top of a NOTICE OF SALE OF REAL a stake and runs North East 11 ridge on L. E. Mauney's line; then ESTATE with L. E. Mauney's line North IN THE SUPERIOR COURT

POLITICAL ANNOUNCEMENT

I am a candidate for Solicitor of the Twentieth Judicial District, subject to the wishes of the Voters of the Democratic Party.

I will appreciate your support and influence.

> **GROVER C. DAVIS** 36-11tp



Aren't you glad now, mister, that all of your valuables are safe and sound in a safe deposit box in the Citizens Bank and **Frust** Co.

We have boxes adequate for family needs that rent for a little as \$3.50 plus 20% Federal Tax a year.

## Citizens Bank & Trust Co.

Murphy-Andrews-Robbinsville Hayesville

Serving Southwestern North Carolina Member Federal Deposit Insurance Corporation Resources Over Five Million Dollars

offer for sale to the highest bld- in Book No. 67 page 491.

758 feet to the Beginning, contain- SUMMONS DOCKET NO. 2179, ing 1112 acres, more or less. Being a part parcel of land conveyed NOTICE OF SALE OF REAL ing a part of a lot of land formerly

ESTATE owned by J. P. Bates, and being HEROKEE COUNTY the same tract or parcel of land *SORTH CAROLINA* conveyed to A. J. Ashe and wife, CHEROKEE COUNTY, Julia Ashe, by James H. Dockery PLAINTIFF

and wife, R. Leasey Dockery by -VSdeed dated January 27, 1917, and 3. W. GREEN and wife BIRDIE recorded in the office of the Regist GREEN. DEFENDANTS By virtue of authority vested in er of Deeds for Cherokee County ne by a judgment of the Superior

Court of Cherokee County, North voles to a Locust stake; thence Carolina, in the above entitled 4poles to a Locust stake; thence action. I will on Wednesday, the S. W. 19 poles to apine and Locust 14th day of April 1954, at 12:00 stake; thence South east 15 poles Noon, at the Courthouse Door in to the Beginning, containing 246 Murphy, Cherokee County, North square rods. Said above described Carolina, offer for sale to the high- tract being the same land conveyed est bidder for cash the following by Deed dated January 22, 1930, described lands in Notla Township, from I. S. Thompson and wife, Ad-Cherokee County, North Carolina: die Thompson to T. S. Thompson

A certain tract or parcel of land and wife, Maude Thompson, referin Notla Township. Cherokee Coun ence to which deed is made. ty State of North Carolina, adjoining the lands of Bill McMil- a stake on the bank of the road at lan. Manuel Stiles and others, and the branch near the barn and runs

bounded as follows, viz: BEGINNING on a small white hence about South with the line of Wack corner in the line of W. H. thence East with the old original line to the line of Manuel Stiles and corner of said land; thence Verific thence North 2014 and 2015 to a take: thence East 3 poles to a North with the Stiles line to a take: thence North 2312 poles to black oak, corner of J. I. Green; a pine, then as East direction 2312 Green lived on September 4, 1946.

Woodbury: then South 36 poles to

less.

thence about West a straight line poles to a stake; then South 31 to the Beginning corner, contain-ing 45 acres more or less and being the lands upon which the S. W. to the Beginning containing 25

In the Deed from John A. Green Garren line near Miles Green's line to S. W. Green and his heirs, dated to the Stiles line near Miles February 6. 1922. recorded Octo- Green's land and 34 interest in the HYDE INSURANCE ber 24, 1924, in Book 87 at page minerals and mining privileges. 394. in the office of the Register This the 10th day of March 1954 of Deeds. J. A. Green excepts a H. L. McKeever vagon road running from J. I. 36-4tc Commissioner

NOTICE OF SALE OF REAL ESTATE IN THE SUPERIOR COURT MMMONS DOCKET NO. 3826 NORTH CAROLINA CHEROKEE COUNTY CHEROKEE COUNTY. PLAINTIFF, PLAINTIFF.

-VS-MARTHA HICKEY

DEFENDANTS.

acres, more or less, said tract being H. L. McKeever Commissioner cash the following described lands the land conveyed by I. S. Thomp-36-4tc in Beaverdam Township, Chero-kee County, N. C.: February 13, 1934, reference to FIRST TRACT: BEGINNING on

which is made for more complete poles to a stake; then North 8 description.

poles to a stake on the Bank of the Also another boundary not menroad; then West 10 poles to a stake, tioned in the above Deeds or par-3460. and 3853, Consolidated Cases South 10 poles to the Beginning. cels of land. This boundary is two containing 80 square rods more or rods South of a stake to a White Oak; then South East 17 poles to a Being the same land as describbranch; then with said branch to ed in the Deed of November 3, the Public Road.

This the 19 day of March, 1954. H. L. MCKEEVER, Commissioner 37-4tc

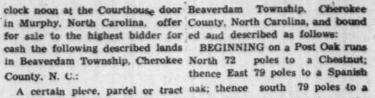


is a "must". . . , the tall of theft is staggering . . . and the only size protection iinsurance. For expect, un biand advice on hurday incurance and to her cove ares, and in touch -



## **Only the Price Tag Tells You**

**Pontiac is a Low Priced Car!** 

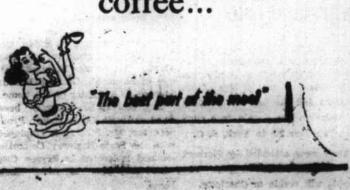


of land in District No. 5, part of stake; thence West 72 poles to the Tract No. 252 lying and being in (Continued on Page 7)



ways gives you that kich smooth flavor because every ounce is "Premium Flavor" coffee ....

Of The Meal





The good news on the price tag is the only evidence that Pontiac is priced near the very lowest.

You get every pride-promoting qual-ity when you buy a Pontiac-impres-sive size, distinguished beauty, luxurious interiors and masterful, fine-car performance.

You get everything for extra personal satisfaction, too-wonderfully roomy comfort, a road-level-ing ride, superlative handling ease and instant response to the accelerator.

And you also get th plus -

manufacturing so fine and sound that Pontiac is world-famous for economy and dependability.

Add to these fine-car features the fact of Pontiac's modest cost and you get this answer: Here's all you've ever wanted for the least you'll ever pay. See and drive the car that challeng the finest-and lowest-priced!

BOLLAR FOR DOLLAR YOU CAN'T BEAT A



Phone 243

D. & L. Pontiac Co.



Murphy, N. C.

and a motor tor metalisme

DUAL-RANGE HYDRA-MATIC teamed with Pontiac's mightiest engine, delivers fine-car performance with peak economy. Power Brakes, Power Steering, Comfort-Control Seat, Electric Window Lifts also optional at extra cost.

