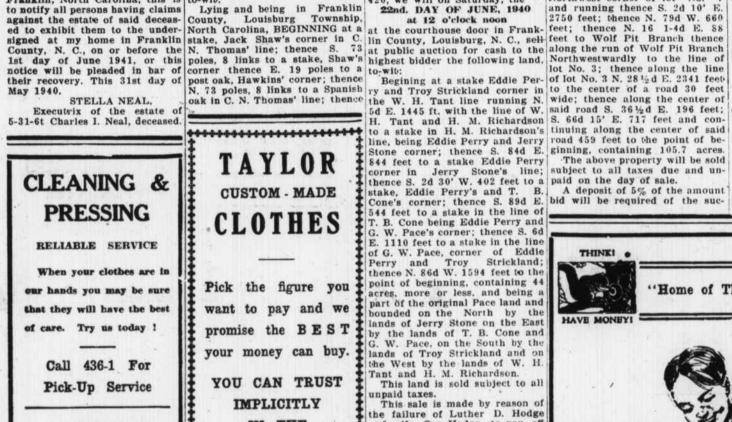
FRIDAY, MAY 31, 1940

Malaria 7 days and COLDS iid - Tabletssalve - Nose symptoms first Drops day

tate will please make make in the syment.Court of Frankin in the purpose of action brought for the purpose of selling the lands hereinafter described for partitition, entitled, deceased.This is is selling the lands hereinafter described for partitition, entitled, in the under signed Commissioner, will, on MONDAY, JUNE 17, 1940, at or about the hour of noon at the courthouse door in Louisburg, bedden and sell to D. HodThis is is an about the hour of noon at the courthouse door in Louisburg, bedden and sell to D. Hod

Yarborough & Yarborough Attorneys 5-31-6t.

Franklin, North Carolina, this is to notify all persons having claims against the estate of said deceas-



to-wit:

Lettuce fields this season, reports J. P. Herring, county agent at Jarge. NOTICE NOTICE This May 13th, 1940. North Carolina, In The ranklin Co. Superior Court Before the Clerk Betty Bibby, Administratrix, Franklin Co.

.G. M. BEAM,

Commissioner.

the

J. D. NEELY, J. D. NEELY, Trustee. SALE OF VALUABLE FARM Under and by virtue of the J. D. NEELY, Trustee. J. D. NEELY, Trustee. Foad S. 47 ½ d E. 263 feet; S. 55d E. 363 feet; S. 46 1-4d E. 651.5 feet to the line of lot No. 5; thence along the line of said lot No. 5 N. 30d E. 1261 feet; thence S. 87 ½ d W. 1546 feet

PROPERTY S. 87 ½ d W. 1546 feet to the Under and by virtue of the au-thority conferred upon us in thence along the Eastern line of CREDITORS the courthouse door in Louisburg, Deed of Trust executed by Luther said lot No. 4 A, Southwardly to Having qualified as Executrix N. C., offer for sale and sell to D. Hodge and wife, Ora Hodge, the point of beginning, contain-

420, we will on Saturday, the 22nd. DAY OF JUNE, 1940 Lying and being in Franklin

corner in Jerry Stone's line; subject to all taxes due and un-thence S. 2d 30' W. 402 feet to a paid on the day of sale.

. B. Cone being Eddie Perry and . W. Pace's corner; thence S. 6d E. 1110 feet to a stake in the line of G. W. Pace, corner of Eddie Perry and Troy Strickland; thence N. 86d W. 1594 feet to the point of beginning, containing 44 acres, more or less, and being a part of the original Pace land and bounded on the North by the lands of Jerry Stone on the East by the lands of T. B. Cone and W. Pace, on the South by the lands of Troy Strickland and on the West by the lands of W. H. Tant and H. M. Richardson.

This land is sold subject to all unpaid taxes. This sale is made by reason of e failure of D. Hodge

Tip burn has developed to an alarming extent in New Hanover lettuce fields this season, reports lets; and being the lands convey-Company, Trustee, on the 1st H. Allen, cessful bidder at the hour of sale. This notice dated and posted

THE FRANKLIN TIMES, LOUISBURG, NORTH CAROLINA

the undersigned Trustee will, on

W. 1597 feet; thence S. 64¹/₂d W. 1919 feet; thence N. 86¹/₂d W. 100 feet; thence N. 26d 53' E. 3010 feet; thence N. 21¹/₂d E. 100 feet; thence N. 21¹/₂d E. 1st this 4th day of May, 1940. orded SOUTHERN LOAN & INSUR-ANCE CO., Trustee. By Worth & Horner, Attorneys, in book 324, pages 592-583, de-fault having been made in the conditions of said deed of trust, 5-10-5t Elizabeth City, N. C.

NOTICE OF SALE By virtue of the authority con-tained in that certain deed of

11th DAY OF JUNE, 1940, trust executed by E. O. Eakes,

Drogsday
aryTy "Rab-My-Tis i" - Wonderful
LiaineantEnfore the Clerk
Ada Bryan, et al.5-17-41Commissioner.Be fore the State Mill and
and Horace Williams,
and wire, Mary Young, Amanda
wire, and Prace Williams, Minor, and Horace Williams, Minor, Beel and Bould and Contract Minor Williams, Minor, Alex Mary Minor, Minor, And Horace Williams, Minor, Beel and Bould and Minor Minor Minor, Minor, And Horace Williams, Minor, Beel and Bould and Minor Minor Minor, Min

LIKE NEW !

Get out your old clothes and. though they may look hopeless, the courthouse door in Louisburg. Deed of Trust executed by Luther said lot No. 4 A. Southwardly to send them to us. We'll clean them and renew them and return

> NOTE-We have added a SHOE SHOP to our business BENNIE MANN.

> > Expert Shoe Repairer.

SHOE SHOP

Stake, Eddie Perry's and T. B. A deposit of 5% of the amount Cone's corner; thence S. 89d E. bid will be required of the suc-544 feet to a stake in the line of

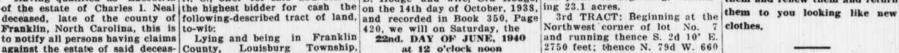
'Home of The Thrifty'

THINKI

100

HAVE MONEY!

Call Us





F. C. Hight Louisburg, N. C.



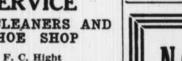




THINK

C

HAVE MONEY



Phone 366-1




The holidays are over and we have a number of articles we would be glad to dispose of at a big saving to you for quick removal to make room for regular stock.

PAGE SEVEN

RENEW YOUR SUBSCRIPTIONS

Oils

Louisburg, N. C.






more or less.

bid

5-10-5t

Louisburg	I
Dry Cleaners	I
Louisburg's Oldest Cleaner with Franklin County's mo modern equipment.	
O. R. Sykes Ed Stova PHONE 486-1	•
Corner Church & Nash St LOUISBURG, N. G.	

IN THE SERVICE WE GIVE YOU ! **Osmond Hale** Louisburg, N. C. ****************



and wife, Ora Hodge, to pay and discharge the indebtedness secured by said deed of trust. A deposit of 10% will be re-quired from the purchaser at the sale. This the 20th day of May, 1940. INTERSTATE TRUSTEE CORPORATION, Trustee. Durham, N. C. Yarborough & Yarborough, 5-31-4 Attorneys. TRUSTEE'S SALE OF REAL ESTATE By virtue of the power of sale contained in that certain deed of

trust executed by H. C. Radford and wife, Annie C. Radford to the undersigned Trustee, on the 14th day of April, 1936, record-ed in Book 251 at page 430, Franklin Registry, default hav-ing been made in the payment of the indebtedness secured thereunder, I will at or about the hour of noon on

MONDAY THE 10th DAY OF JUNE, 1940, sell at the Courthouse Door in Louisburg, the following proper-

Lot No. 2 in the division of the Lot No. 2 in the division of the Wesley Radford estate, and des-cribed as follows: Beginning at a stake corner of No. 3 in line of No. 1; thence N. 2d E. 56 poles, to a stake, corner of No. 4; thence N. 88d W. 86 poles 8 links to a stake W. A. Radford's cor-ner; thence S. 3-4d W. 51 poles 2 links to a stake W. A. Radford's corner; thence S. 88d E. 76 poles 17 links to a stake; thence S. 2d 17 links to a stake; thence S. 2d V. 3 poles 20 links to a stake corner of No. 1; thence S. 88d 8 poles to a stake, the place of beginning, containing 27 acres, more or less, said division recorded in office of Clerk Superior Court, Franklin County in Order and Decrees No. 10, at 445, et seq. Dated and posted this 3rd day of May, 1940. T. W. RUFFIN,

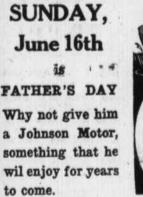
W. L. Lumpkin, Attorney. Trustee. 5-10-5t

HAVE MONEY

NOTICE OF SALE By virtue of the authority con-tained in that certain deed of







See the models on display and buy from

