Thursday, March 20, 1969

Classified Ads. Classified Ads Classified Ads. RATES REGULAR CLASSIFIED CHEAP transportation - 1960 Chevrolet with good mo-.05 per word minimum \$1.00 tor, and tires. Cannot say per insertion--.50 per run too much for other parts but to be sure it's worth service on keyed ads.

terial. 48-pg. Planting

Guide Catalog in color, on

request. Salespeople want-ed. WAYNESBORO

NURSERIES, Waynes-

boro, Virginia 22980. 3/6,

FOR RENT

13, 20, 27 ch.

a the a

20 pd.

IT'S

\$100.00. Harold Dicker-CLASSIFIED DISPLAY son. 853-2551. 3/18, 20 84 per column inch. ch. MEMORIAMS same **Classified Display.** LOTS FOR SALE - 3 miles All Classified ads must be East of Louisburg on Murpaid in advance.

FOR SALE

SPOTS before your eyes-on your new carpet - remove them with Blue Lustre. Rent electric shampooer \$1. H. C. Taylor. 3/20 ch.

FOR SALE - '64 Chevrolet Impala. Extra clean. Call 494-2244. 3/18, 20, 25, 27 pd.

FOR SALE - 14 foot fiberglass boat, 45 hp motor. good condition. Call 494-7840 Franklinton after 5 p.m. 3/18, 20 ch.

FOR SALE - Coca-Cola drink machine. Water fountain attachment included. Can be see at Louisburg Florist. Call or contact Bill Bartholomew. 496-3385. 3/18, 20, 25, 27 pd.

FOR SALE - 1964 F-85 Olds sports coup with straight gears. Can be seen at Farmers Tractor & Truck during day or call 496-3090 after 5 o'clock. 3/18, 20 pd.

1963 Chevrolet 2 Dr. H.T. 4 Speed Transmission like new. \$56.00 per month with down payment. Call George Baughman, 496-3143. 3/20 ch.

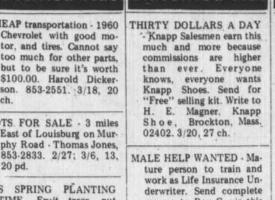
1964 Chevrolet, 4 Door, Ra dio, automatic transmis-sion, local car. \$46.00 per month. Small down payment. Call George Baugh man, 496-3143, 3/20 ch

1958 Chev. Body like new. New tires needs some minor motor work. Excellent buy \$150.00. Call George Baughman, 496-3143. 3/20 ch.

1964 Buick, 4 Door, radio, straight drive in good condition. \$58.00 per month with down payment. Call George Baughman, 496-3143. 3/20 ch.

FOR SALE - Duroc crossed boar, 1 year old. Phone 496-4014, Louisburg, J. B. Cooper, Jr., Route 1. 3/20, 25 pd.

burg



25, 27 ch. THIS OPPORTUNITY is for metics, have a pleasing per-

FOR RENT - 6300 lbs. tobacco. 12 cents per pound. Call Gy6-4855 after 5 p.m.

Louisburg. 3/20, 25, 27 FOR RENT - Nice mobile homes. Twin Oak Trailer Park. Phone. 496-4255. 2/11 Tu & Th tf ch.

ch.

per my ch.

WANT TO RENT · 2450 27 pd.

TRYING to locate kinfolks still living in North Caro-lina or Virginia to complete supplement to 600 page book already published on family history. Interested in kin of William Parke and Sinah Perry (father may have been mas) married 1787, Granville. Related families are Sledge, Hammonds, Estes, Wilson, Harris, Cooper, mation about these families please write to me?

TIME. Fruit trees, nut resume to Box C, c/o this trees, berry plants, grape vines, asparagus, rhubarb, and landscaping plant ma-

> sonality, can spend 4-5 hours daily away from ager, P. O. Box 355, Roan-

537-3177. 3/18, 20

WANTED

WANTED TO RENT - 5,000 pounds tobacco. Will pay not more than ten cents pound and move to farm. Write "Tobacco", P. O. Box O, Henderson, N. C. 27536. 3/20, 25

pounds tobacco at 8 cents lb. Move off farm. Willard Pace, P. O. Box 597, Spring Hope, N. C. Phone 478-5535 nights. 3/20, 25,

NOTICE

17th day of March, 1969, by the Honorable Ralph S. Knott, Clerk of the Superior Courty of Franklin County. North Carolina, in the above entitled matter, the undersigned Commissioners will, on Saturday, the 5th day of April, 1969, at or about 12 o'clock noon, Eastern Standard Time, at the Courthouse Door in Louisburg, North Carolina, offer for resale at public auction to the highest bidder for cash, that certain

paper. All replies held strictly confidential. 3/20,

YOU. If you wear Coshome Avon Cosmetics offer you a splendid earning opportunity. Write Mrs. Jean Parker, Avon Man-

Rapids, or call

Elmer Griffin, Route 4, SECRETARY WANTED Sharp, intelligent, competent, must take shorthand, must be settled and looking for per-manent job. (If not, please do not apply). Minimum salary \$100 per week. Possibility of becoming office manager Wake Forest area. Apply Box A, c/o The Franklin Times.

Legal Notice

EXECUTOR'S NOTICE

Having qualified as Executor of the estate of John Young Beasley, deceased, late of Franklin County, North Carolina, this is to notify all persons having claims against the estate of said deceased to exhibit them to the undersigned on or before the 13th day of September, 1969, or this notice will be pleaded in bar of their recovery. All persons indebted to said estate will please make immediate payment. This 11th day of March, 1969.

Sam Jones Beasley,

Executor, Route 3

Louisburg, N. C. 27549 Yarborough and Jolly, Attornevs 3/13, 20, 27; 4/3

ADMINISTRATOR'S NO-TICE

Having qualified as Administrator of the estate of William J. Shearin, deceased, late of Franklin County, North Carolina, this is to notify all persons having claims against the estate of said de ceased to exhibit them to the undersigned on or before the 14th day of September, 1969, or this notice will be pleaded in bar of their recovery. All persons indebted to said estate will please make immediate payment. This 13th day of March, 1969.

the North side of the Needmoor road corner for R. C. White and the land herein conveyed: thence along the line of R. C. White North 38 degrees 30' West 280.0 feet to a stake; thence North 51 degrees 30' East along a proposed street 100.0 feet to a stake; thence South 38 de grees 30' East 280.0 feet to a stake on the North side of the Needmoor road, thence South along the Needmoor road South 51 degrees 30' tract or parcel of land lying West 100.0 feet to the place and being in Gold Mine Township, Franklin County, of the beginning. The successful bidder at said sale will be required to North Carolina. known as the Dr. Wheless land, located on deposit ten per cent (10%) of the amount of bid with the the road leading from Gupton to Centerville, about 13 miles Trustee, as evidence of good Northeast from the Town of faith. Louisburg, North Carolina, bounded on the North by the

THE FRANKLIN TIMES

Legal Notice

lands of G. W. Alston, on the

East by Kemp Watson land,

on the South by Amy Wester land, and on the West by

Upchurch land and the J. D.

Alston land, and more parti-

cularly described as follows:

the North side of the road

leading from Gupton to Cen-

terville, at or near the old

Upchurch corner; thence

feet to a stake and hickory

pointer, a new corner for this

tract and the Watson land;

thence along the line of the Watson land a new line by

survey of Phil R. Inscoe, Sur-

vevor, in 1952, North 15 deg.

and pine pointer, a new cor-ner for this tract and the

Watson land in the line of the

G. W. Alston land; thence North 86 deg. 15' West 3153

tract in the line of the G. W.

Alston land; thence South 10

stake in the line of the J. D.

2293 feet to the point of

will be offered for sale upon

and said sale will be subject

to confirmation by the Clerk

of Superior Court of Franklin

made by the highest bid-

insure compliance with the

terms of sale, and to be for-

feited upon non-compliance.

Dated and posted this the

acres, more or less.

East 3084 feet to a stake

BEGINNING at a stake on

This the 3rd day of March, 1969. W. P. Pearce, Jr.

Legal Notice

Trustee 3/13, 20, 27; 4/3 NOTICE OF SALE

NORTH CAROLINA FRANKLIN COUNTY IN THE MATTER OF:

Annie G. Young, Executrix of the Estate of Kate B. Green Under and by virtue of the

South 86 deg. 15' East 1268 power of sale contained in the will of Kate B. Green, deceased, said will being of record in the Office of the Clerk of the Superior Court of Franklin County, North Carolina, in Will Book Y, at pages 316-317, the undersigned Annie G. Young, executrix, for the purpose of selling for division the lands hereinafter described, will offer for sale by public auction for cash at the Courthouse door feet to a stake, corner for this in Louisburg, North Carolina

TUESDAY, APRIL 8, 1969. deg. 15' West 99 feet to a TWELVE O'CLOCK NOON

Alston land; thence South 15 all that certain tract or parcel deg. East 330 feet to a white of land situate in Franklin oak; thence South 61 deg. 30' County, North Carolina, and East 808 feet to a post oak more particularly described as stump, Upchurch corner; follows thence South 6 deg. 45' East

BEGINS at the southeast corner of lot No. 3 in the beginning and containing 140 center of the Raleigh-Oxford road and runs along said road The aforesaid real estate 11.85 chains to the Northeast corner of lot No. 5 thence an opening bid of \$10,550.00 along the line of lot No. 5 N W 47,55 chains to the 871/2 center of Horse Creek thence up said Creek 8.99 chains to County, North Carolina and the southeast corner of lot to an upset or advanced bid No. 3 thence along line of lot as provided by law. A cash No. 3 S 871/2 E 52.40 chains deposit of 10% of the amount to the BEGINNING and conof the bid will be required to taining 43.81 acres being Lot No. 4 in the division of the der at the time of sale to H. Green land except such W. part of this lot as is actually covered by the old Gin House.

A deposit of ten per cent (10%) of the first \$1,000.00 of sale to guarantee com pliance.

1969.

Legal Notice

of the Register of Deeds of Franklin County, North Carolina, in Book 664, at pages 28-31, default having been made in the payment of the indebtedness thereby secured and said Deed of Trust being by the terms thereof subject to foreclosure, the undersigned Trustee will offer for sale at public auction to the highest bidder for cash at the Courthouse door in Louisburg, North Carolina, at 12:00 O'CLOCK NOON FRI-DAY, APRIL 4th, 1969

the property conveyed in said Deed of Trust, described as follows.

That certain tract or parcel of land lying and being in the Town of Franklinton. Franklin County, N. C., situated on the North East corner of Sterling and Mill Street intersection and being Lot No. 24 of Sterling Mill Property according to Map and Survey by Wm. F. Freeman, C. E Map of same being recorded in Map Book 4, pages 8 and 9, Franklin County Registry. reference to said map being hereby made for a more adequate metes and bounds description thereof, and being the same and identical tract of land as conveyed to gran tors herein by deed as recorded in Book 516, page 688. Franklin County Registry.

The successful bidder at said sale will be required to deposit ten per cent (10%) of the amount of bid with the Trustee, as evidence of good faith

This the 3rd day of March, 1969. William P. Pearce, Jr.,

TRUSTEE'S NOTICE OF SALE

Trustee 3/13, 20, 27; 4/3 Default having been made in the payment of certain bonds secured by a Deed of Trust, executed by Herbert Durham and wife, Georgiana A. Durham to James D. Gilliland, Trustee, dated September 12, 1963, recorded in the office of Register of Deeds of Franklin County in book 591, page 279, the undersigned Administrator of the Estate of James D. Gilliland, Trustee, deceased, will sell at public auction to the highest cash bidder at the courthouse door in Louisburg, North Carolina, at twelve o'clock noon on the second day of April, 1969, those certain tracts of land in Gold Mine Township, Franklin County, North Caro-

lina described as follows: TRACT NO. 1 - Beginning at the center of the road to Gupton, corner of James




ed by rock on the East side of the road; thence along said road North 45-34 deg. East 17 poles 10 links to the center of the Shocco Road; thence along said road South 511

Book 170, page 155, Franklin County Registry, and Book 409, page 89, Franklin County Registry.

having been conveyed to Herbert Durham by deed from Elisha Williams and Lucille Williams (both unmarried) dated February 17, 1947, re-corded in Book 421, page 237, Franklin County Regis-

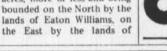
the East by the lands of



ruary, 1969. Banzet and Banzet, Attorneys

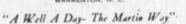
The above described land Warrenton, N. C. 3/6, 13, 20, 27 The best way to get somewhere in life is to know where you are going and get up sufficient steam for the journey:

try. TRACT NO. 2 - Being the Jack Durlands inherited by Jack Durham from his father, William Durham and containing 11 12 acres, more or less and being



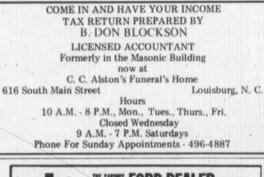


tor



N. C. LICENSE NO. 2 MANLEY S. MARTIN

DAY: 257-3651 NIGHT: 257-3392





Legal Notice

Tollie Hagwood, on he South

by the lands of Dr. Buck

Williams Estate, and on he

West by the lands of O. J.

Gupton, and being the iden-

tical lands conveyed to Her-

bert Durham by deed duly recorded in Book 409, page

175, Franklin County Regis-

try. The above premises will be

of land will be sold separately

and then sold together. The

successful bidder or bidders

will be required to deposit 5%

of his or their bids as evi-

dence of good faith, which

will be applied on the pur-

chase price or returned to the

maker, if his bid is rejected.

Upon failure to make such

deposit, said land will be sold

This 27th day of Feb-

Walter J. Harris,

Administrator,

cta. dbn, of the

Estate of James

D. Gilliland, Trus-

tee, Deceased.

to he next highest bidder.

The above described tracts

sold subject to 1969 taxes.

Legal Notice