INDIRECTION **REED'S**

THE BAG OF ENGINEER JOE HAGUE TAGGED TO HIS CARE HERE FROM THE WEST.

FULL LIST OF DISCHARGED MEN.

With Their Ages, Terms of Service, Wages and Other Details--Bounced Without Notice, and Most of Them Were Strong, Experienced Men With Wives and Little Children -- Five Western Men Thus Far Put On .-. Three Engineers at Abbeville, One Braka-Wrecker Here.

Master Mechanic, Superintendent of Motive Power and Machinery of the S. A. L., W. T. Reed, formerly of Montreal, later of St. Paul, now of Raleigh, must have read the stories that appeared a few days ago in the NEWS AND OB-SERVER concerning his underground importation to this city of Western men intended to take the places of competent Southern men now at work on the road.

For some of them, at least, as will appear later on, have been restored to their positions; but from whatever cause their restoration took place, it is a matter of some curiosity to the public to know just how much shoveiling out Manager Reed has done. Therefore, with some labor, the NEWS AND OBSERVER has obtained names and other pertinent details, a complete list of which will appear below.

It will be remembered that Manager Reed has said that he would keep men already at work where they were compe tent. The public can judge whether most of those in the list are competent or not. But this is not all. Manager Reed has been acting in a very strange way with the workmen on the road in his professions. For he professed not to have known anything of the Western men who came here, and some of whom are here now. But let the interview with him by a reporter of this paper last Thursday night speak for itself. If it be believed by this people that Manager Reed is not acting frankly with them. it may as well be said to Vice-President St. John now as at any other time that Manager Reed may not be the most valuable man he could get for the place of Mr. McGlenn, which he Lok. These statements are made in or der to put forward this fact plainly that the Raleigh and Gaston road per se is more essentially a Raleigh road than any other, and that the people in North Carolina do not want to see what has become to be almost a part of them handled in a way that is not for the best interests of public and road. So that it is merely for the upholding of the road that this paper has alluded to the displacement of home men.

Mr Reed has not been frank with the people

Now here is the interview above referred to:

"He said he had never put a single new man on the road here one he believed, who also, he believed, was a Western man, but who had "drifted in here promiscuously."

"Asked as to the "bouncing" of the score or more men lately from the Raleigh force, he said that no one had been put in their places, and that they had been discharged for good cause, b-cause they were not competent; that, as to Mr. Albert Johnson, the road could not afford to pay men eighty-five years old to work for it. That in the case of the others, they were "let off" ' because they were not competent to do the work as ie wanted it done; that he had no preference for Western men per se, that on the contrary he proposed to take the men hereabouts by preference where they were competent; that there was no cause for uneasiness among these man; everything would be all right; that they were crying out before they were hurt. Mr. Reed was running at such delight-ful speed that by way of blowing down brakes on him, I suggested that it had Seen rumored that yesterday morning, six workmen from the West, engineers, had invaded the city; had come to his office during his interview with the Abbeville men, had been given an appointment with him at 10 o'clock this morn. ing, and how about all that ? "Well," said Mr. Reed, "I never saw any of the mythical Western men, don't know anything about them, couldn't have any engagement with them tomorrow morning at 10 because I am going to Norfolk in the morning." Now Mr. Reed is back from Portsmouth, and may or may not have read the story of Hambrecht, who said he and Hague and Spearman had wo ked for Reed for several years, and -p arman is the man he saw in the lobby before the breath of the interview had scarcely passed his lips, and Spearman came with Hague, Joe Hague. Does Mr. Reed know Joe Hague, or is he mythic d, or did he never hear of him, or if so, did he prefer not to let the fact be known. Why all this secrecy? There was nothing to keep secret; but there is one thing not a secret, and that was that competent men here did not like any or ganized movement to bring in a sneak mody of men to displace them from places that had been the bread winning source for years for their little homes. Then, too, they were 'bounced" ruthlessly without notice. and without any assignment of reasonable cause Then in their babies eyes they saw the strange light of hunger, and there was a cry of Endignant distress along the line

question policy. But the distinctly made that such indirectness of method has not commended the career here of Mr. Reed to this people and, therefore, his actions have been hurtful to the interest of a road whose prosperity the people along its line have deeply at heart. The following is a list of the men who

have been displaced since the arrival of Mr. Reed and by him: The foundry was closed on the last Saturday of March, letting off five

moulders, two core-makers, one cupola attender and four helpers.

On that day, Foreman James McDou-gall went, 52 years of age, been with the company since 1874. Mr. Mc-Dougall was notified by Master Mechaine Sherman Shaw who himself was then bounced. Mr. Shaw is 31 years old, and man at Portsmouth, and a Boss- has a wife dependent upon him, and said that as late as Friday night no one knew anything of the "let off" to be sprung. McDougall got \$2.75 per day

and had a wife and six children. J. T. Nottingham, brass-moulder, age 56, wages \$2.50, with the road 25 years,

wife and six children. Moulder H. F. Hicks, 35 years old, wages \$2 40, with the road 7 years, wife

and three children. Moulder W. H. Riggan, age 33. wages \$2.20, with the road 6 years, wife and

two children. Moulder C. O. Caw, age 25, wages \$1.50, with the road four years, began as apprentice boy, wife.

Core-maker Henry St. Sing, age 42, wages \$1 25, with the road twenty-six years, wife and three children.

Core-maker Peter Watkins, age 35, wages \$1.25, with the road ten years, wife and three children. Mr. Watkins has been reinstated as laborer.

Core-maker Wm. Watkins, age 33, wages \$1.25, with the road seven years, wife and three children. Mr. Watkins was reinstated and changed places with Wm. Schilling.

Painter Wm. Schilling, dropped and put back in Watkins's place. Schilling had been with the road five years and had a wife and one child.

Round-house machinist Henry Clay Johnson, age 45, wages \$2.50, with the company thirty years, wife and no children.

D. T. Bunch, age sixty, wages \$2.25, with the company twenty-nine years, wife and two children and grandchildren all at his house. That completes the foundry.

Then come: Chas. Morris (two days notice).

Foreman Bishop, carpenter, age thirty five, with the company six years, wife and children.

Thomas King, car-greaser, age twentyone, wages \$1.50, with the company ten

years, single. "Judge" Wilton.coach-trimmer, seventy-two, wages \$2 00, with the road thirty years, no tamily.

There were several others who had their pay cut and are still working for the company.

Foreman Bishop, age twenty-three, wages \$2.25, with the road, six years, no family. Mr. Bishop was reinstated on Monday last.

George Coffin, age eighty four, wages \$1.00, with the road twenty years, wife, children and grandchildren.

Three negro laborers at 75 cents per day.

Let Off on April 1st.

T. L. Shaw, age 61, \$75 per month, with the road 22 years, wife, children and grandchildren. Mr. Shaw was first cut \$2 00 per day, and then let off.

G. L Womble, (who is still at work on cut wages) gave notice to Mr. Shaw that he would have no further use for him, with no notice.

Sam Hunter, round house carpenter, age 64, wages \$2 25, with the company

The News and Observer, Thu

Sale of

Notic

the per

listed.

located.

remain

Branna

Grady,

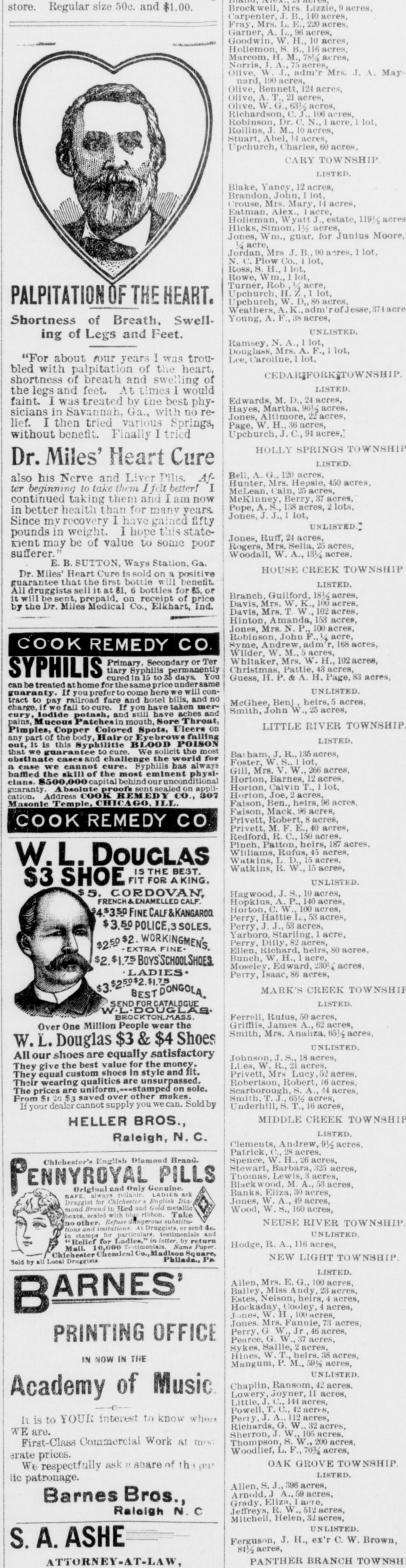
Edwar

В

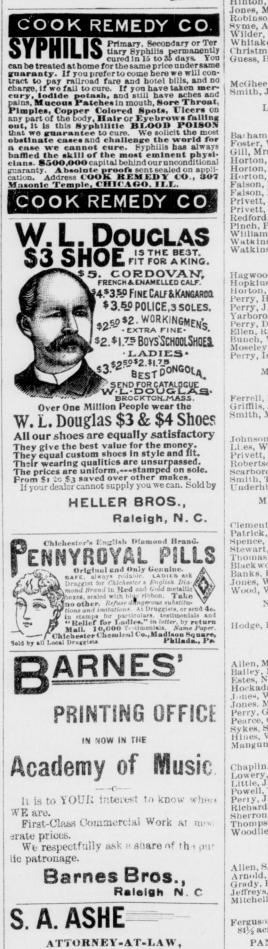
is that they do such a small volume of this business with the Seaboad that it amounts practically to nothing, as far as the decision is concerned. This is the view Mr. Carroll Payne takes of the matter. The Seaboard people, on the other the 6th hand, claim that the position of the court the Court is that the Nashville, Chattanooga and St. Louis cannot be forced into a contract with the Seaboard; but, that if isfy the they contract with other roads on through the year business they must extend the same arrangements to the Seaboard.

A Household Treasure.

D. W. Fuller, of Cansjoharie, N. Y. says that he always keeps Dr. King's New Discovery in the house and his family has always found the very best results follow its use; that he would not be without it, if procerable. G. A. Dykeman Druggist, Catshill, N. Y., says that Dr. King's New Discovery is undoubtedly the best Cough remedy; that he has used it in his family for eight years, and it has never failed to do all that is claimed for it. Why not try a remedy so long tried and tested. Trial bottles free at John Y. MacRae's drug



Thomp



rsday, April 18, 18	95.	
NOTICE. If Real Estate for Taxes for the Year 1894. the is hereby given that on Monday, day of May, 1895, at 12 o'clock m., at urt House door of Wake county, in y of Raleigh, I will sell at public auc- or cash, the lands named below to sat- e taxes remaining unpaid thereon for ar 1894. The owners of the lands, or		Griffis, J. H., 15 acres, Rhodes, W. C., 22 acres, Keaves, G. W., 61 acres, Turner, Seawell, 55 acres, Tomlinson, Mrs. E. S., 145 acres, Norris, Henry W., 50 acres, UNLISTED. Jones, G. W., 20 acres, ST. MARY'S TO WNSHIP. LISTED. Balley, Sarah, 60 acres, Dowd, U. F., 750 acres, Dupree, C. H., 82 acres, 2 lots, Dowd, U. F., 750 acres, Ellington, Alex., 1 lot, CHU & P. 20 acres,
recons in whose names the same the townships in which the same i, the lands to be sold, and the hing unpaid thereon are as follow	ne are taxes	Ellington, Alex., 1 lot, Gill, R. E., 138 acres, Holderfield, Henry D., 2934 acres, Johns, Dallas, 1 lot, Johnson, Mrs. Polly, 33 acres,
ARTON'S CREEK TOWNSHIP		Johnson, Mrs. Polly, 35 acres, Lewis heirs, 385 acres, Powell, A. G., 20 acres, Powell, Wm, 20 acres, 1 lot, Pratt, Jack, 29 acres,
LISTED. an, Frank, 41½ acres, Wm., 25 acres, J. J., 64 acres,	\$ 1 12 61 1 85	Pratt, Jack, 29 acres, Pratt, Jack, 29 acres, Palmer, Sam, 16 acres, Rand, Ed., 200 acres, Yarborough, Mrs. Sallie, 155 acres, Carter, John A., 180 acres,
UNLISTED. ds, Mrs. B. 8, 33 acres, George W., 50 acres, W. W., 88 acres, heirs, 19 acres, oson, John D., 93 acres,	$\begin{array}{cccccccccccccccccccccccccccccccccccc$	Carter Bros., 2 lots, UNLISTED. Hinton, Perry, 39 acres Hill, Marcus, 100 acres, Lane, Mrs. Adeline, 78½ acres, Partin, Amelia, 1 lot, Stuart heirs, 3 acres,
BUCKHORN TOWNSHIP. LISTED.		ST. MATTHEW'S TOWNSHIP.
John, 75 acres, Alex., 24 acres, well, Mrs. Lizzle, 9 acres, iter, J. B., 140 acres, Mrs. L. E., 220 acres, r. A. L., 96 acres, in, W. H., 10 acres, m. H. M., 78½ acres, M. J., adm'r Mrs. J. A. May-, 190 acres, Bennett, 124 acres, A. T., 21 acres, W. G., 63½ acres, dson, C. J., 106 acres, son, Dr. C. N., 1 acre, 1 lot, s, J. M., 10 acres, Abel, 14 acres, rch, Charles, 60 acres,	$\begin{array}{c} 2 \ 366 \\ 61 \\ 31 \\ 3 \ 099 \\ 5 \ 24 \\ 2 \ 31 \\ 4 \ 12 \\ 2 \ 31 \\ 4 \ 12 \\ 2 \ 31 \\ 4 \ 52 \\ 2 \ 31 \\ 4 \ 50 \\ 2 \ 166 \\ 59 \\ 1 \ 97 \\ 2 \ 58 \\ 09 \\ 377 \\ 377 \end{array}$	LISTED. Dunn, E. A., 106 acres, Faucett & Wright, 491/2 acres, Haywood, J A., agent Neuse Manu- facturing Co., 25 acres, Oneal, W. P., 992/4 acres, Poole, E. M., 47 acres, Woods, George, 85 acres, Yarborough, E. M., 56 acres, Holloway, W. H., 70 acres, Marcom, J. C., adm'r Kelley, 131 acres, UNLISTED. Beavers, Lizzie, 115 acres, Perry, W. R., guar. Maria Williams, 100 acres, Pace, T. S., 48 acres, Pulley, Mrs. W. A., 50 acres, Hodge, R. A., 551/2 acres,
	3 39	Gooch, Salley, 50 åcres, SWIFT CREEK TOWNSHIP.
CARY TOWNSHIP. LISTED.		LISTED
Yancy, 12 acres, on, John, 1 lot, , Mrs. Mary, 14 acres, n, Alex., 1 acre, nan, Wyatt J., estate, 119½ acres, Simon, 1½ acres, Wm., guar, for Junius Moore, re.	$\begin{array}{c} 41 \\ 1 & 13 \\ 69 \\ 2 & 19 \\ 3 & 24 \\ 39 \\ 15 \end{array}$	Beine, C. H., 30 acres, Jones, Peter, 5 acres, Jones, S. A., 43% acres, Matthews, W, H., 39 acres, Perry, W. R., 178½ acres, Ranes, G. H., 5% acres, Rand, Thos. J., 145 acres, Stephenson, Thos. J., 57% acres, Wibitaker, W. J., 73 acres,

UNLISTED

LISTED.

LISTED.

UNLISTED."

LISTED.


UNLISTED.

W. A., 50 acres, ., 551½ acres, y, 50 acres, T CREEK TOWNSHIP. LISTED. Beine, C. H., 30 acres, Jones, Peter, 5 acres, Jones, S. A., 43% acres, Matthews, W. H., 39 acres, Perry, W. R., 178½ acres, Ranes, G. H., 5% acres, Rand, Thos. J., 145 acres, Stephenson, Thos. J., 57½ acres, Whitaker, W. J., 73 acres, Woodall, Sarah A., 143 acres, LISTED. UNLISTED. Holman, Robert, 26 2-5 acres, Avent, John W., 91 acres, Bradford, W. J., 39 acres, Emory, A. B., 157 acres, Holman, Dempsey, 16 acres, WAKE FOREST TOWNSHIP. LISTED. Dunn. J. S., 1 lot. Adm. J. S., 1 104, 'leming, Jasper, 55 acres, 'leming, Dr. J. R., 188 acres, 4 lots, 'owler, Dr. J. C., agent Beck with, Sr., 1 lot. CEDAR FORKTOWNSHIP. Fowler, Dr. J. C., agent Local, M. J. 1 lot, Glover, Peter, 1 lot, Gill, J. E., S. D. and A. K., 600 acres, Jackson, Mrs. A. C., 163 acres, Jackson, H. J., 1 lot, King, W. P., 1 lot, Kelley, Norfleet, 64 acres, Powell, C. L., 1 lot, Pace, Miss Laura, 10 acres, Redford, J. B., 273 acres, Young, Martha, 1 lot, Alford, Roxie, 28½ acres, Haywood, J. A., 1,280 acres, Stell, Mary R., 107 acres, UNLISTED. 2 46 HOLLY SPRINGS TOWNSHIP. UNLISTED. 11 68 Watkins, E. N., 22 acres, Green, Rutus, 1 lot, Williams, Pratillia, 32 acres, Local Assembly, 1 lot, Holding, G. W., 1 lot, 1 24 Montague, Caroline, 1 lot, Harris, G. W., 1 lot, Jones, B. C., 150 acres, King, Mrs. C. H., 76 acres, Pace, H. V., heirs, 366 acres, Phillips, Fletcher, 1 lot, HOUSE CREEK TOWNSHIP

44 WHITE OAK TOWNSHIP 4 24 5 60 LISTED. Barbee, Houston, 28 acres, Barbee, Houslon, 28 acres, Bright, Sam., 50 acres, Dowd. C. F., 40 acres, Edwards, D. D., 20 acres, Edwards, D. D., 20 acres, Farrington, Jordan, 1 lot, Jones, Mrs. L. M., 1 lot, Morgan, Mrs. A., 1 lot, Olive, Mabe, 1 acre, Olive, Eliza, 10 acres, 1 lot, Passamore, Mrs. Kildy, 158 acres, Slaughter, Susan, 62 acres, Upchurch, Allas, 33 acres, Williams, J. R., 54 acres, Walden, Lucinda, 1832, acres, Hunter, Louisa, 140 acres, Wade Aaron, 1 lot, UNLISTED. 2 46 2 9724 5 56

Moore, W. H., Oberlin, Morgan, Alex, H., Oberlin, Morgan, Lillie, Oberlin, Murray, Mrs. D. D., Cannon street, New bern avenue, W. Davie street, Myatt, Ferrebee, Fayetteville street, O'Kelley, C. G., Avent Ferry road, Oneal, Aitee, Oberlin, Overby, Mrs. Emma. Rex Hospital, Payne, Mrs. Geo, C., N. Harrington st., Perry, Nannie, Cabarrus street, Perry, Nannie, Cabarrus street, Perry, C. H., Bloodworth and Davie streets, Poole, N. W., guard., Cotton Place, Porter, J. H., Brooklyn, Porter, John A., Saunders street, Price, Edward, Smith Lane, KanBome, Maggle E., South and Lenoir streets, 1 11 15 90 1 97 8 61 5 30 4 42 64 Ransonne, Maggie E., South and Lenoir streets,
Ransome, Simon C., Cannon street,
Richardson, W. R., Avent Ferry road,
Roberts, Robert, Cox avenue,
Rogers, E. R., Oberlin,
Rogers, M. A., Smithfield street,
Rogers, M. A., Smithfield street,
Rogers, Luke and wife, N. Sallsbury
and Fair Grounds,
Royster, D. L., Hargett street,
Royster, Mrs. S. J., Haywood, Cabarrus
and Hargett streets,
Reaves, Elizabeth, South Blount street,
Scott, Bettie, Fayetteville street,
Scott, John, South street,
Separk, Mrs. M. W., Jones street,
Shepard, Augusta, Oberlin, streets. 11 21 Separk, Mrs. M. W., Jones street, Shepard, Augusta, Oberlin, Shepard, Easter. Oberlin, Shepard, Robt., Oberlin, Smith, Edward, near Catholic cemetery, Smith, Robert, Oberlin, Smith, Perrin, East Martin street, smith, Edward, near Catholic cemetery, Smith, Robert, Oberlin,
Smith, Jorn C., East Martin street,
Smith, John C., East Martin street,
Smith, John C., East Hargett street,
Smith, Ellen, East Raleigh,
Spencer, Elizabeth, W. South street,
Sirudwick, John, near Fair Grounds,
Sorrell, Alvis, estate, Cabarrus, Daw-son, Cannon streets,
Taylor, W. A., Polk street,
Terrell, Ralph, Cannon street,
Todd, M. G., guard, S. Bioodworth st.,
Todd, M. G., guard, S. Bioodworth, E.
Davie street and Oberlin,
Tony, Lucy, North East street,
Turner, V. A., East Davie street,
Umstead, Edward, near Catholic cem.,
Upperman, Annie E., Rex Hospital and
W. South street,
Wasson, J. W. B. 7 lots,
Watson, Emily, Smithfield road,
Weeddin, Mrs. M. A., North street,
Williams, Henderson, E. La noir street,
Winters, Harriett, East Martin street,
Winter, Pattle E., Fayetteville st.,
Williams, Henderson, E. La noir street,
Winter, Rargie M., N. Person street,
Winter, Margie M., Nerson street,
Watson, Jos., estate, S. Blount street,
Watson, J., S., entartus street,
Watson, J., S., Hayeod street,
Wintaker, Richard, Oberlin,
Woodall, W. A., adm'r, S. Blount st.,
Watson, J., S., estate, S. Blount street,
Wintaker, Mary, Cannon street,
Watson, J., S., estate, S. Blount street,
Watson, J., S., estate, S. Blount street,
Wintaker, Neubern avenue,
Stronach, Mrs. G. T., 4 lots,
WULISTED. 3 09 1 38 3 53 88 7 07 3 55 30 82 20 82 9 86 $\begin{array}{r}
 13 & 08 \\
 5 & 30 \\
 1 & 33 \\
 1 & 77
 \end{array}$ 11 10 6 35 8 83 UNLISTED.

UNLISTED. Arendell, Sarah, Blount street, Atkinson, Devereux, Cannon street, Banister, Fannie, East Raleigh, Battle, Phoeby, Oberlin, Bartker, Simon, Oberlin, Barker, Simon, Oberlin, Bunn, Edward, Oberlin, Crocker and Woodall, Idlewild, Clements, Algenon, Avent Ferry road, Cates, Alfred, Smith street, Chester, Susan, Hillsboro road, Cocheran, Catherine, near Gos, Lane, Crocker, Jane, Lenoir street, Debnam, Manchester, Dickens, Allen, Brooklyn, Durham, Henry, Oberlin, Evans, Joel, North East street, Grant, Jane, East Cabarrus street, Horner, Sidney, Dawson street, Horner, Sidney, Dawson street, Harris, Thomas, McDowell street, Haris, Susan, Dawson street, Haris, Susan, Dawson street, Horton, Len, Oberlin, Howard, Walter, Oberlin, Hewin, E. H., Oberlin, Hewin, E. H., Oberlin, Howard, Walter, Oberlin, Hewin, E. H., Oberlin, Hewin, E. H., Oberlin, Hewin, E. H., Oberlin, Hewin, E. H., Oberlin, Hewin, K. B., Idlewild, Henderion, Ray, Smithfield street, Hinton, Agnes and S. Jones, Saun-ders street. 3 70 1 24 1 38 7 96 1 77 8 83 3 53 54 27 3 39 5 94 4 91 Hunneycutt, N. B., idlewild, Henderion, Ray. Smithfield street, Hinton, Agnes and S. Jones, Saun-ders street. Ivey, Joe, Oberlin, Johnson, Charlotte, Smithfield road, Jones, Turner R., East Raleigh and Martin street, Jones, H., Martin street, Jones, H., Martin street, Jones, Levy, Old Fair Grounds, Lee, John H., Old Fair Grounds, Lee, John H., Old Fair Grounds, Manly, C. C., estate, Oberlin, Manly, C. C., estate, Oberlin, Manly, Ned, Oberlin, Manly, Mane, Rex Hospital, Pace, W. H., agent, Old Fair Grounds, Perry, W. H., W. South street, Page, Prince, Oberlin, Ray, Mrs, Geo, Oberlin, Stallings, Jane, Davie and Swain st., Scott, Laura, Dawson street, Scott, Laura, Dawson street, Such, Edward, East Raleigh, Stallings, Jane, Davie and Swain st., Scott, Laura, Dawson street, Spencer, Russell, Oberlin, Stallings, Jane, Davie and Swain st., Scott, Laura, Dawson street, Spencer, Paul, Fowle's Vineyard, Thornton, Alfred, Ralroad street, Spencer, Paul, Fowle's Vineyard, Thornton, Alfred, Ralroad street, Williams, Mark, estate, South Wil-mington street, Williams, Mark, estate, South Wil-Milliams, Mark, South Blou 2 35 1 77 Hinton, Agnes and S. Jones, Saun-ders street. 8 68 28 25 1 04 1 90 35 \$ 30 1 05 7 05 8 83 4 42 14 13 8 83 10 61 8 85 1 83 8 53 3 53 3 53 8 83 5 **30** 7 **9**7



But about Joe Hague.

Will Manager R ed deny that Joe Mague's bag was expressed here from the West in care of W. T. Reed?

He will not deny it, for the proof of The tag is in the possession of the reporter of this paper.

Now Mr. Reed may know more about Joe Hague than he thought.

And in having said all this, no question is made of the right of Mr. Reed to may other proper man, and for the purthereby, is a policy which Mr. St. John originating on the Western and Atlantic find to

22 years, children and grandchildren. Round house Fireman Eaves, still

there and promoted. Albert Johnson, assistant in tool-room,

age 85, wages \$1.00, helped lay the foundation of the shops, ran the first engine over the road, with the road 52years, wife, children and grandchildren.

"Bounced" in Abbeville.

H. Hunter, foreman blacksmith J. shop, age 31, wages \$2.75, with the road 15 years, 3 hours' notice, wife and two children, discharged last Friday

Edward Parker, age 20, wages \$1.00, with the road 3 years, single, dismissed by time-keeper Corre five minutes before the whistle blew, without notice.

Henry Brooks, age 23, wages \$1.00, with the company 3 years, single, five minutes notice.

Western Men Put On.

One, the wrecking-boss now in the Raleigh shops; the other on trucks in Portsmouth

At Abbeville, 3 engineers from the West, one running regularly now, and the other two learning the road.

Last and greatest, Master Mechanic McGlenn, who had been a distinguished member of the road's force since 1874 and of which services a full sketch will appear later.

Mr. W. T. Reed has the place of Mr. McGlenn.

THE BOYCOTT CASE.

Interview With General Manager Winder -- What the Other Side Claim.

Atlanta Journal.

General Manager Winder was interviewed on his opinion of the decision, and said:

"I certainly take it that Judge Lump kin has granted the decision which we hoped for and asked. He has restrained the Western and Atlantic and the Nashville, Chattanooga and St. Louis in the very terms of the contract. What could have been plainer?" The Scaboard re gards the asking of the \$15,000 bond as a formality usual in the decision of many equity cases; a bond which virtually they offered to give before the decision was rendered.

Opinions differ on the construction of the decision as an entirety. It is true lic patronage. that Judge Lumpkin has granted in general terms the injunction as prayed; with certain limitations, which he afterwards have Joe Hague, Engineer, to come here names. It is these lightations under with his knowledge, nor Spearman nor which the Western and Atlantic claims it has come out ahead in the matter. pose of taking a place, too, though They say that the application of the in-that, when a competent man is displaced junction has been limited to business be against good | - in other words, on local business; and

f the most eminent physi- apital behind our unconditional e proofs sent sealed on appli- OK REMEDY CO., 307 CHICAGO, ILL.	Gill, Mrs. V. W., 266 acres, Horton, Barnes, 12 acres, Horton, Calvin T., 1 lot, Horton, Joe, 2 acres, Falson, Ben., helrs, 96 acres,
REMEDY CO	Falson, Mack, 50 acres, Privett, Robert, 8 acres, Privett, M. F. E., 40 acres, Redford, R. C., 150 acres, Pinch. Patton, heirs, 187 acres,
DOUCLAS	Williams, Rufus, 45 acres, Watkins, L. D., 15 acres, Watkins, R. W., 15 acres,
OE FIT FOR A KING. CORDOVAN, FRENCH & ENAMELLED CALF.	UNLISTED. Hagwood, J. S., 10 acres, Hopkius, A. P., 140 acres,
4.\$3.50 FINE CALF & KANGAROO. \$3.50 POLICE, 3 SOLES.	Hopkins, A. P., 140 acres, Horton, C. W., 100 acres, Perry, Hattie L., 53 acres, Perry, J. J., 53 acres,
\$2.50 \$2. WORKINGMEN'S	Yarboro, Starling, 1 acre, Perry, Diily, 82 acres, Ellen, Richard, heirs, 80 acres,
\$2.\$1.75 BOYS SCHOOL SHOES	Bunch, W. H., l acre, Moseley, Edward, 230 ¹ / ₄ acres, Perry, Isaac, 86 acres,
\$3.5250\$2.\$1.75 BEST DONGOLA	MARK'S CREEK TOWNSHIP
SEND FOR CATALOGUE	LISTED.
illion People wear the las \$3 & \$4 Shoes	Ferrell, Rufus, 50 acres, Griffiis, James A., 62 acres, Smith, Mrs. Analiza, 65½ acres,
re equally satisfactory	UNLISTED. Johnson, J. S., 18 acres,
t value for the money. n shoes in style and fit. alitics are unsurpassed.	Johnson, J. S., 18 acres, Lites, W. R., 21 acres, Privett, Mrs Lucy, 52 acres, Robertson, Robert, 16 acres,
alities are unsurpassed. form,stamped on sole. red over other makes. not supply you we can. Sold by	Scarborough, S. A., 44 acres, Smith, T. J., 65½ acres, Underhill, S. T., 16 acres,
LER BROS.	MIDDLE CREEK TOWNSHIP
Raleigh, N. C.	LISTED.
English Diamond Brand. DYAL PILLS init and Only Genuine. Iways reliable. LADIES ask for Chichesters Ampliah Dia- and in Hed and Gold metallic and the Hed and Gold metallic timitations. At Druggista, or send 4c. is for particulars, testimonials and food the stimonials. Name Paper. Chemical Co., Madison Square.	Clements, Andrew, 9½ acres, Patrick, C., 28 acres, Spence, W. H., 26 acres, Stewart, Barbara, 325 acres, Thomas, Lewis, 3 acres, Black wood, M. A., 53 acres, Banks, Ellza, 30 acres, Jones, W. A., 49 acres, Wood, W. S., 160 acres,
aled with blue ribbon. Take r. Refuse dangerous substitu- limitations. At Druggists, or send 4c.	NEUSE RIVER TOWNSHIP.
os for particulars, testimonials and f for Ladles," in letter, by return 10,000 Testimonials. Name Paper.	UNLISTED. Hodge, R. A., 116 acres,
Philada., Pa	NEW LIGHT TOWNSHIP.
INES'	LISTED. Allen, Mrs. E. G., 100 acres, Balley, Miss Andy, 23 acres, Estes, Nelson, heirs, 4 acres, Hockaday, Cooley, 4 acres, Jones, W. H., 100 acres,
ITING OFFICE	Jones, Mrs. Fannie, 73 acres, Perry, G. W., Jr., 46 acres, Pearce, G. W., 37 acres, Sykes, Sallie, 2 acres, Hines, W. T., heirs, 38 acres, Mangum, P. M., 59½ acres,
NOW IN THE	Sykes, Sallie, 2 acres, Hines, W. T., heirs, 38 acres, Mangum, P. M., 59½ acres,
y of Music.	Chaplin Ransom 42 acres
	Lowery, Joyner, II acres, Lowery, Joyner, II acres, Little, J. C., 144 acres, Powell, T. C., 42 acres, Perty, J. A., 112 acres, Pichards G W 32 acres
mmercial Work at mon	Richards, G. W., 32 acres, Sherron, J. W., 105 acres, Thompson, S. W., 200 acres,
ly ask a share of the pur	Woodlief, L. F., 70% acres, OAK GROVE TOWNSHIP.
-	LISTED. Allen, S. J., 396 acres,
es Bros., Releigh N.C	Allen, S. J., 396 acres, Arnold, J. A., 59 acres, Grady, Eliza, 1 acre, Jeffreys, R. W., 512 acres, Microbil Helen, 32 acres
UC	UNLISTED.
	Ferguson, J. H., ex'r C. W. Brown, 84 ¹ / ₂ acres,
NEY-AT-LAW,	PANTHER BRANCH TOWNSH LISTED.
Raleigh, N. C.	Adams, A. H., agent, 111 acres, Fish, M. M., 113 acres,

n, Ben., heirs, 96 acres, n, Mack, 96 acres,	4 31	Mitchell, Wm., 1 lot, Matthews, R. H., 100 acres,	-
1, $Haber, 5$ acres, 1, $Robert, 8$ acres, 1, $M. F. E., 40$ acres, rd, R. C., 150 acres, 1, Patton, heirs, 187 acres, 10, 15 acres, 10, 15 acres, 10, 15 acres, 10, 15 acres,	2 09 93	Matthews, R. H., 100 acres, Rogers, W. A., 36¼ acres,	
rd, R. C., 150 acres,	3 70	RALEIGH TOWNSHIP.	
, Patton, heirs, 187 acres,	3 70 4 29		
ins, L. D., 15 acres,	$ \begin{array}{c} 2 & 16 \\ 2 & 54 \end{array} $	LISTED.	1
ins, R. W., 15 acres,	2 54	Adams, Warren, Old Fair Grounds, Andrews, Andrew, 2-3 acre, Oberlin,	-
UNLISTED.		Andrews, Andrew, 2-3 acre, Oberlin, Ashe, S. T., Old Falr Grounds, Barrett, A. M., Tarboro road, Battle, J. M., Oberlin, Biake, Fannie W., Idlewild, Bryan, J. M., Smithfield street, Bryant, Marian, Oberlin, Bunn, Washington, South East st., Busbee, Mrs. E. B., near Bledsoe, Branch, J. H., ex'r, Asylum road, Bagwell, A. W., South Blount street, Bachelor, S. S., Oberlin, Cameron, Almond, Oberlin,	-
ood, J. S., 10 acres,	5 70 8 88	Barrett, A. M., Tarboro road,	-
ood, J. S., 10 acres, ius, A. P., 140 acres, n, C. W., 100 acres, Hattie L., 53 acres,	9 16	Blake, Fannie W., Idlewild,	1
, Hattie L., 53 acres, , J. J., 53 acres,	$ \begin{array}{r} 2 & 78 \\ 6 & 48 \end{array} $	Bryan, J. M., Smithfield street, Bryant Mariah, Oberlin,	4
ro. Starling, 1 acre.	3 94	Bunn, Washington, South East st.,	-
, Diily, 82 acres, Richard, heirs, 80 acres,	$ 4 01 \\ 3 94 $	Busbee, Mrs. E. B., near Bledsoe, Branch, J. H., ex'r, Asylum road,	26
1. W. 11., 1 acre.	61	Bagwell, A. W., South Blount street,	T.a.a.
ey, Edward, 230¼ acres, , Isaac, 86 acres,	14 80 10 49	Broughton, Mrs. C. R., Oberlin,	
		Cameron, Almond, Oberlin,	
MARK'S CREEK TOWNSHIP.		Carr, Louisa, Oberlin, Carver, Cora M., Fayetteville street,	13
LISTED.		Cook, Mrs. Hrzeklah, Oberlin, Cook, Mrs. Hrzeklah, Oberlin, Cowan, H. M., Oberlin, Crowder, Robt., South Dawson street, Curtis, Geneva, Oberlin, Cram, Mrs. Kate F., Martin street, """ 1883, Martin street, "" " 1883, Martin street,	00
1, Rufus, 50 acres, s. James A., 62 acres,	$ \begin{array}{c} 1 & 21 \\ 2 & 16 \end{array} $	Crowder, Robt., South Dawson street,	-
s, James A., 62 acres, , Mrs. Analiza, 65½ acres,	1 61	Curtis, Geneva, Oberlin, Cram Mrs. Kale F., Martin street.	47
		" 1893, Martin street,	46
on, J. S., 18 acres,	4 60	Creech, Mrs. A., Hargett street, Davis Rufus, Haywood street,	4
W. R., 21 acres.	$\frac{4}{2}$ $\frac{72}{58}$	Davis, Amy, Tarboro road,	4.54
tson, Robert, 16 acres,	4 48	Bloodworth and Cabarrus street.	30
UNLISTED. on, J. S., 18 acres, W. R., 21 acres, t, Mrs Lucy, 52 acres, tson, Robert, 16 acres, orough, S. A., 44 acres, , T. J., 65% acres, hill, S. T., 16 acres,	$588 \\ 692$	Davis, Anna, Hay wood street, Davis, Amy, Tarboro road, Denton, Ed. V., agent, Exchange, Bloodworth and Cabarrus street, Denton, Mrs. M. D. D., East Davie, Wilmington and Exchange, East Martin streats	
chill, S. T., 16 acres,	80	Martin streets,	30
MIDDLE CREEK TOWNSHIP.		Dorum & Moseley, Cannon street.	5
LISTED.		Drake, Eliza, Caswell Lane, Dupree, C. H., Souih Blount street, Edwards, L. E., Cannon street, Ellen, Martha B., North East street, Eistat, Jahns B., Borthest at Street,	10 1 00 4 10 W 0 1 00 -4
ents, Andrew, 91/2 acres,	2 24	Edwards, L. E., Cannon street,	4 4
e, W. H., 26 acres,	$ \begin{array}{r} 1 & 04 \\ 2 & 35 \\ 2 & 41 \end{array} $	Fields, Isham, Rex Hospital,	0.4
rt, Barbara, 325 acres,	$2 41 \\ 2 07$	Fields, Isham, Rex Hospital, Fields, Isham, Rex Hospital, Flagg, John F., Oberlin, Ford, Peter, Cotton Place, Foy, Julian, estate, East Lenoir, Geer, John, Cannon street, George Files, Super Book Quarty	0
nts, Andrew, 9½ acres, ck, (1, 28 acres, e, W. H., 26 acres, rt, Barbara, 325 acres, as, Lewis, 3 acres, wood, M. A., 53 acres, s, Eliza, 30 acres, y, W. A., 49 acres, , W. S., 160 acres,	61	Foy, Julian, estate, East Lenoir,	
s, Eliza, 30 acres,	55 · 3 28	Geer, John, Cannon street, Gooch, Eliza, near Rock Quarry,	-
, W. S., 160 acres,	3 70	Goodwin, C. A., East Cabarrus street, Goodwin, C. E. J., Dawson and Cabar-	6
NEUSE RIVER TOWNSHIP.		rnsstreets	29
UNLISTED.		Grant, Cornelia, Oberlin,	1
e, R. A., 116 acres,	7 40	Grant, Cornelia, Oberlin, Grant, Cornelia, Oberlin, Greene, Austin, South East street, Hall, S. S., Fayetteville street, Hardin, Elizabeth, Newbern avenue, Hardison John J. South Person street.	1
NEW LIGHT TOWNSHIP.		Hardin, Elizabeth, Newbern avenue,	10
LISTED.		Indition, Join L., South & Crook Stroot,	2.4
Mrs. E. G., 100 acres,	3 70	Hayes, John, Cotton street, Haywood, W. C., South Lane and Man-	4
, Miss Andy, 23 acres, Nelson, heirs, 4 acres,	85 16	ly streets, Hester, Mary Ann, Oberlin,	
aday, Cooley, 4 acres,	$ \begin{array}{c} 2 & 00 \\ 2 & 46 \end{array} $	Hester, Edward, Oberlin,	3
Action, Deley, 4 acres, day, Cooley, 4 acres, Mrs. Fannie, 73 acres, , G. W., Jr., 46 acres, e, G. W., 37 acres, , Sallie, 2 acres, , W. T., heirs, 38 acres, um, P. M., 59% acres,	2 26	Hester, Nathan, Oberlin, Hinton, Cornelius, Smithfield street.	3
$G W_{\cdot}, Jr, 46 \text{ acres}, G W_{\cdot}^{37} \text{ acres}$	$ \begin{array}{r} 2 & 94 \\ 1 & 09 \end{array} $	Hinton, Ellen, Oberlin, Hodge Buffin East Martin street.	5
, Sallie, 2 acres,	15	Holderfield, W. B., Cotton Place,	1
, W. T., heirs, 38 acres, nm, P. M., 59% acres.	$ \begin{array}{c} 1 & 69 \\ 2 & 40 \end{array} $	Holloway, Mrs. W. H., N. Person street, Hunnevcutt, Mrs. A., Smithfield street,	8
UNLISTED.		Hinton, Ellen, Oberlin, Hodge, Ruffin, East Martin street, Holderfield, W. B., Cotton Place, Holloway, Mrs. W. H., N. Person street, Hunneycutt, Mrs. A., Smithfield street, Hunter, Vester, Oberlin, Hutchings, J. Booker, Oberlin, Harrison, Emily, Cannon street, Haywood & Hogan, Caswell Lane, Hughes, H. J., Haywood street, Jackson, William, Oberlin, James, H. M. and sister, Dawson street, James, Lovey, Oberlin,	10
in, Ransom, 42 acres.	3 09	Harrison, Emily, Cannon street,	I
ry, joyner, 11 acres,	69 7 10	Haywood & Hogan, Caswell Lane,	4 2
, J. C., 144 acres, 1, T. C., 42 acres,	2 46	Jackson, William, Oberlin,	ĩ
, J. A., 112 acres, rds, G. W., 32 acres,	6 16 76	James, H. M. and sister, Dawson street,	4
on, J. W., 105 acres, pson, S. W., 200 acres,	4 63	James, Lovey, Oberlin, Jeffreys, Andrew, Oberlin, Jones, Marcellus, East Davie street,	
pson, S. w., 200 acres, lief, L. F., 70 ³ / ₄ acres,	$17 26 \\ 1 97$	Jones, Marcellus, East Davie street, Jones, Wash., South Dawson street,	32
OAK GROVE TOWNSHIP.		Jones, John A, Oberlin, Jones, E. N., East Lenoir street, Jones, E. M., East Lenoir street,	6
LISTED.			6
S. J., 396 acres,	14 65		88
, S. J., 396 acres, d. J. A., 59 acres, , Eliza, I. acre, ys, R. W., 512 acres, V. H. 2012 acres,	$\begin{array}{c}1 \ 63\\12\end{array}$	Johnson, Jacob, South East street, Johnson, Sarah C., Rex Hospital prop-	1
ys, R. W., 512 acres,	14 80	erty, Josiah Fast Davie street	34
ell, Helen, 32 acres, UNLISTED.	80	erty, King, Josiah, East Davie street, King, John '., East Davie street,	6
son, J. H., ex'r C. W. Brown,		Lassiter, Elizabeth, S. Sansbury street,	23
acres,	5 43	Malone, Martha, Manly street,	
ANTHER BRANCH TOWNSHIP		Lockhart, Chas., Oberin, Malone, Martha, Manly street, McGowan, Mrs. E. R., Salisbury streat, McGowan, P. W., Salisbury street, M. Koy, Sam., Tarboro road, Michol Altoone, Worth street.	81
LISTED.		M. Koy, Sam., Tarboro road,	4
s, A. H., agent, 111 acres, M. M., 113 acres,	8 09 2 78	Mitchell, Altoona, Worth street, Mitchell, Wm., S. Wilmington street,	23
	2.10		

 $\frac{4}{2} \frac{01}{78}$ 10 27 2 58 3 69 Holleman, W. J., 1 lot, 15 Hunnicutt, C. B., 1 lot, 1 23 Jenks, J. L., 80 acres, 4 31 Mitchell, Wm., 1 lot, 2 09 Matthews, R. H., 100 acres, 93 Rogers, W. A., 36½ acres, 93 UNLISTED. 1 24 10 80 31 4 94 1 97 RALEIGH TOWNSHIP. LISTED, LISTED, dams, Warren, Old Fair Grounds, ndrews, Andrew, 2-5 acre, Oberlin, she, S. T., Old Fair Grounds, arrett, A. M., Tarboro road, attle, J. M., Oberlin, lake, Fannie W., Idlewild, ryan, J. M., Smithfield street, ryant, Mariah, Oberlin, unn, Washington, South East st., usbee, Mrs, E. B., near Bledsoe, ranch, J. H. ex'r, Asylam road, agwell, A. W., South Blount street, achelor, S. S., Oberlin, arr, Louisa, Oberlin, arr, Louisa, Oberlin, arr, Louisa, Oberlin, arr, Louisa, Oberlin, arr, Cora M., Fayetteville street, ook, Mrs, H. rzyklah, Oberlin, arver, Cora M., Fayetteville street, obwan, H. M., Oberlin, rutis, Geneva, Oberlin, ram, Mrs. Katle F., Martin street, eech, Mrs. A., Hårgett street, avis, Amy, Tarboro road, enton, Ed. V., agent, Exchange, Bloodworth and Cabarrus street, enton, Mrs, M. D. D., East Davie, Wilmington and Exchange, East Martin streets, orum & Moseley, Cannon street, ita, Canswell Lane, upree, C. H., South Blount street, enter, Martha B., North East street, leds, Isham, Rex Hospital, lagg, John F., Oberlin, ard, Peter, Cotton Place, by, Julian, estate, East Lenoir, ger, John, Cannon street, net, Stan, Rex Hospital, lagg, John F., Oberlin, ard, Peter, Cotton Place, by, Julian, estate, East Lenoir, ger, John, Cannon street, noch, Eliza, Laswell Lane, upree, C. H., South Blount street, leds, Isham, Rex Hospital, lagg, John F., Oberlin, ard, Peter, Cotton Place, by, Julian, estate, East Lenoir, ger, John, Cannon street, noch, Eliza, near Rock Quarry, podwin, C. A., East Cabarrus street, odwin, C. A., East Cabarrus street, odwin, C. A., East Cabarrus street, and, Cornelia, Oberlin, reene, Austin, South East street, odwin, C. A., East Cabarrus street, and, Cornelia, Oberlin, reene, Austin, South East street. LISTED. $\begin{array}{r}
 3 & 34 \\
 3 & 90 \\
 5 & 30 \\
 5 & 30 \\
 44 \\
 1 & 77 \\
 \end{array}$ $\begin{array}{r}
1 & 77 \\
4 & 56 \\
88 \\
3 & 66 \\
26 & 50 \\
4 & 42 \\
7 & 56 \\
\end{array}$ 88 3 09 $\begin{array}{r}
 88 \\
 13 & 03 \\
 3 & 53 \\
 66 \\
 2 & 07 \\
 1 & 77 \\
 \end{array}$ 2 65 30 34 30 92 ant, Cornella, Oberlin, eene, Austin, South East street, all, S. S., Fayetteville street, urdin, Elizabeth, Newbern avenue, urrison, John L., South Person street, tyes, John, Cotton street, ywood. W. C., South Lane and Man-y streets.

 $\begin{array}{c}
 2 & 21 \\
 1 & 33 \\
 4 & 42
 \end{array}$

44

 $\begin{array}{c} 6 & 41 \\ 6 & 18 \end{array}$

 $\begin{array}{r}
 3 & 76 \\
 4 & 42 \\
 6 & 18 \\
 2 & 65 \\
 3 & 09 \\
 \end{array}$

83

For Sale.

A Book Store,

Valuable Copyrights,

A Long Established Business.

A Long Established Business. By virtue of authority conferred upon us by E. G. Harrell individually, and as sur-viving partner of the late firm of Alfred Williams & Co. (composed of said Harrell and the late J B. Neathery) and for the purpose of winding up the busicless of said firm we offer for sale the stock in trade: copyrights and book plates of Moore's School History of North Carolina, Mrs. Spencer s First Steps in North Carolina History. Williams' North Carol na Reader. North Carolina Speaker, North Carolina Speller, Busbee's Justice and Form Book, North Carolina Song and Hymns for Schools, business, store, trade and offic-furniture, fixtures, appliances, good will and all the property and effects conveyed to us, save and except the choses in action and other demands. The business has heen established nearly thirty years and is the largest book house in the State. We invite offers and would be glad to commu-nicate with intending purchasers. A. W. HAYWOOD, THOMAS M. PITTMAN, True tees.

Summer School of Medicine, University of Virginia.

J. W. Mallet, M. D., Chemistry; W. E. McConville, M. D., Physiology: W. G. Christian M. D., Anatomy: W. W. Luck, Histology: W. A. Lambeth, M. D., Materia Medica. Opens July 1st; clo-es August 31, 1895. A school for beginners and for those d-siring to review the fundamental branches of medicine. For full particulars address the Secretary. Dr. W. A. Lambeth, University Station, Charlottesville, Va.

SPINAL wearness easily cured by Dr. Miles' Nerve Plasters