
HG SISTER

A Fruitless Search


By LES FORGRAVE











LOOK FOR THE RED TAPE OPENER



ERMINE ISAWHITE ES WEASEL HAVING A BLACK-TIPPED TAIL FUR VERY VALUABLE-IN EUROPE FUR IS OFTEN USED AS LININGS FOR JUDGES ROBES



TUNING FORK GIVE YOU THE RIGHT KEY TO OPEN A PIANO? BUDDY WHYTE. TERRE HAUTE, IND.

DEAR NOAH - DO YOU THINK IT WOULD SOOT A BODY IF HIS CHIMNEY FLUE AWAY, MAKING A GRATE FUSS AND SMOKE SEND IN TENETTE BULKLEY,



NOTICE OF SALE.

By virtue of the powers contained in a Deed In Trust executed by L D. Stainback and wife on February 6th, 1930 and recorded in the office of the Register of Deeds of Vance, County, North Carolina in Book 162 at Page 13; default having been made in the payment of the notice therein secured and upon request of the holder of the same I shall sell for cash at the Court House door in Henderson N. C., to the highest bidder on Sats urday the

18th. day of March, 1933 at 12:00 noon, for the satisfaction of said indebtedness the following de

scribed property: It is that lot situate on Mitchell Street in the City of Henderson and is bounded by the lands of Mrs. C. B. Church, Mrs. A. P. Newcomb, Mrs R. B. Powell, other lands of Mrs. Flor ence Stainback, Mitchell Street. Said lot fronts Seventy-Five feet on Mitchell Street and runs back therefrom between paralel lines One Hundred nineteen feet and long known and referred to in the partition of the lands of the estate of Lewis H. Kittle, deceased, between his devisees as "The Orchard Lot."

EDISON T. HICKS,

February 14th, 1933.

Administrator of the Estate of Bettiel Sommerville, deceased. This the 31st day of Jan., 1933.

fried or broiled for 50c. Phoco your reservation by Wednesday Henderson, N. C. morning at 10 o'clock. FOR SALE-COAL \$6.50 PER TON. Call 38, 268, or 196, ADMINISTRATOR'S NOTICE GROCERY STORES, FISH DEAL Having qualified as acministrator ers and others can save money on of the estate of Bettie Sommerville, their wrapping paper by buying old deceased, late of Vance county, North papers for 10c per bundle at the Carolina, this is to notify all persons Dispatch office. Also fine for having claims against the estate of kindling fires. said deceased to exhibit them to the undersigned at its Banking House in SALE OF PERSONAL PROPERTY Henderson, N. C., on or before the 31st day of January, 1934, or this no-North Carolina: Vance County:
The undersigned as administrator tice will be pleaded in bar of their recovery. All persons indebted to said The undersigned as administrator of the estate of E. L. Farmer, will on the 6th day of March, 1933, at 11 O'clock, A. M. at the homeplace of the estate will please make immediate CITIZENS BANK & TRUST Co. late E. I. Farmer, just North of Hen-

> I. H. MURPHY, Admr. of Esate of E. L. Farmer.

derson cotton mill, offer for sale by

public auction, to the highest bidder

for cash, the following personal pro-A lot of cows, horses, mules, and

hogs, meat, and farming implementa This 13th day of February, 1933.

Dispatch

Get Results

CORN FOR SALE-PHILIP HAR

WANT TWO MORE PASSENGERS

day, return Sunday. Call 603-W.

LOST LADY'S WHITE GOLD 15

jewel Bulova wrist watch some

where on streets Saturday night

Reward to finder in return to Mrs

WASHING, GREASING AND POL

ishing, U. S. Tires, WUBCO Batter.

ies, Gulf Gasoline and Supreme

Motor Oil. A complete service

promptly rendered. City Service

BIG CHITTERLING SUPPER AT

the American Tourist Camp Wed-

nesday night. All you can eat

to Washington. Cheap. Leave Fri.

ris. Phone 633-J.

P. L. Hagwood.

Station, Phone 756.

NOTICE OF SALE OF REAL ESTATE

Pursuant to judgment in the consolidated action of Frances Strickland, W. N. Strickland and wife Belle Strickland, vs. Samuel Coghill, Jos. eph Coghill, James Coghill, partner trading under the firm name of Coghill Brothers, and J. C. Kittrell, Trustee.

The American Agricultural Chemical Company vs. Frances Strickland, W. N. Skrickland and Belle Strick

Southern Grocery Company vs. Frances Strickland, W. N. Strickland and Belle Strickland, signed by Judge N. A. Sinclair at the October term of Vance Civil Court, 1925, and a judgment signed in the foregoing consolidated actions by Judge F. A. Daniels on February 2, 1933; the undersigned commissioner will offer for sale at public auction to the highest bidder for cash at the Court House door in Henderson, N. C., at 12 o'clock, Noon on the 20th day of March, 1933, the following described parcel of real estate.

Begin at a stone, corner of tract No. 4, and the Waller Beckham corner, and run thence N. 46 W 17.10 chains to a stone on the Creek, Young's line; thence down said creek as it meanders, in a southwesterly direction to a stone, Young and Booth corner; thence S. 70 E. 0.6 chains to stone; thence S. 22 1-2 E 1.7 chains, S. 27 1-2 E. 4.00 chains S. 33 E. 2.25 chains, to stone and maple, thence S. 73 W 2.7 chains to stone! thence S. 10 1-4 E. 7.00 chains to stone, old Moss corner in Eaton land, thence S 88 E 11.30 chains to stone in Beckham line, thence N 7 1-2 E 6.00 chains to a stone, the place of beginning, containing fifteen and one fourth (15 14) acres more or less, which we value at \$292.00. The same being tract No. 5 in the partition of the Strickland land in the partition proceedings brought by Frances Strickland, Widow, et al vs. American Agricultural Chemical Company, et al, dated April 15, 1931. This 14th day of February, 1933.

J. H. BRIDGERS, B. H. PERRY, Commissioners.

SALE OF VALUABLE FARM PROPERTY Under and by virtue of the author-

ity conferred upon us in a deed of

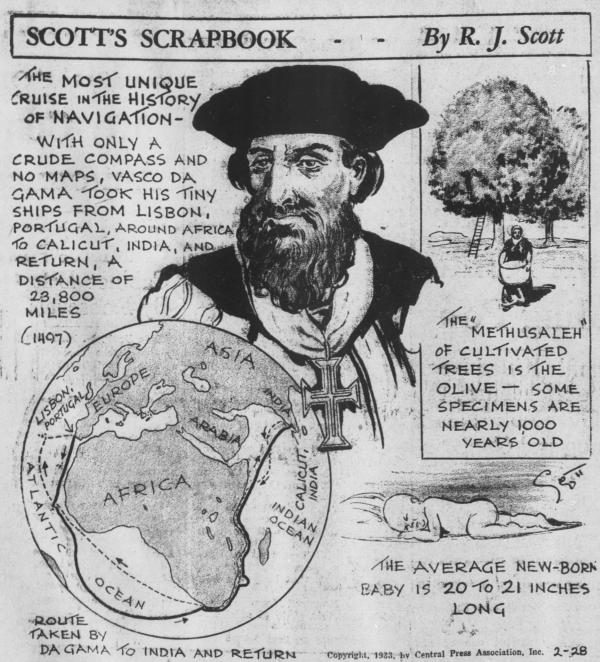
trust executed by S. W. Johnson

(unmartied). on the 29th day of March, 1926, and recorded in book 127, page 283, we will on Saturday the 11th day of March 1933, 12 o'clock noon at the Courthouse door in Vance County, Henderson, N. C., sell at public auction for cash to the highset bidder the following land to-with Beginning at a stake, corner of land this day sold to W. E. RO.S. and run thence N. 1-2 E. 32.85 chains to stake and stone; thence S. 85 1-2 E. 15 chains to a stone; thence S. 74 E. 21.20 chains to a stone; S. W. Clark's corner; thence along Clark's line S. 1 W. 7.45 chains to stone, Clark's corner; thence S 11, W. 17 chains to stake in road in W. W. Reavis line 8 ft. beyond stone; thence along said road and Reavis and Ross line S. 87 1-4 W. 32.25 chs. to beginning, containing 100 acres. more or less and being the tract of land conveyed to J. S. & G. B. Whitted by Robert Baker and wife less one acre of land sold to R. B. Crowder in the year 1921 This sale is made by reason of the failure of S. W. Johnson (unmarried)

to pay ff and discharge the indebt cdness secured by said deed of trust A deposit of 10 per cent will be required from the purchaser at the sale. This the 2nd day of February, 1933. Interstate Trustee Corporation.

Substituted Trustee. Edison T. Hicks. Attorney for Trustee.







THE GUMPS-THE CLOUDS ARE DARKENING

