Warrenton, N. C.

THE WARREN RECORD

Warrenton, N. C.

COMMISSIONER'S SALE

Directed by judgment of Superior

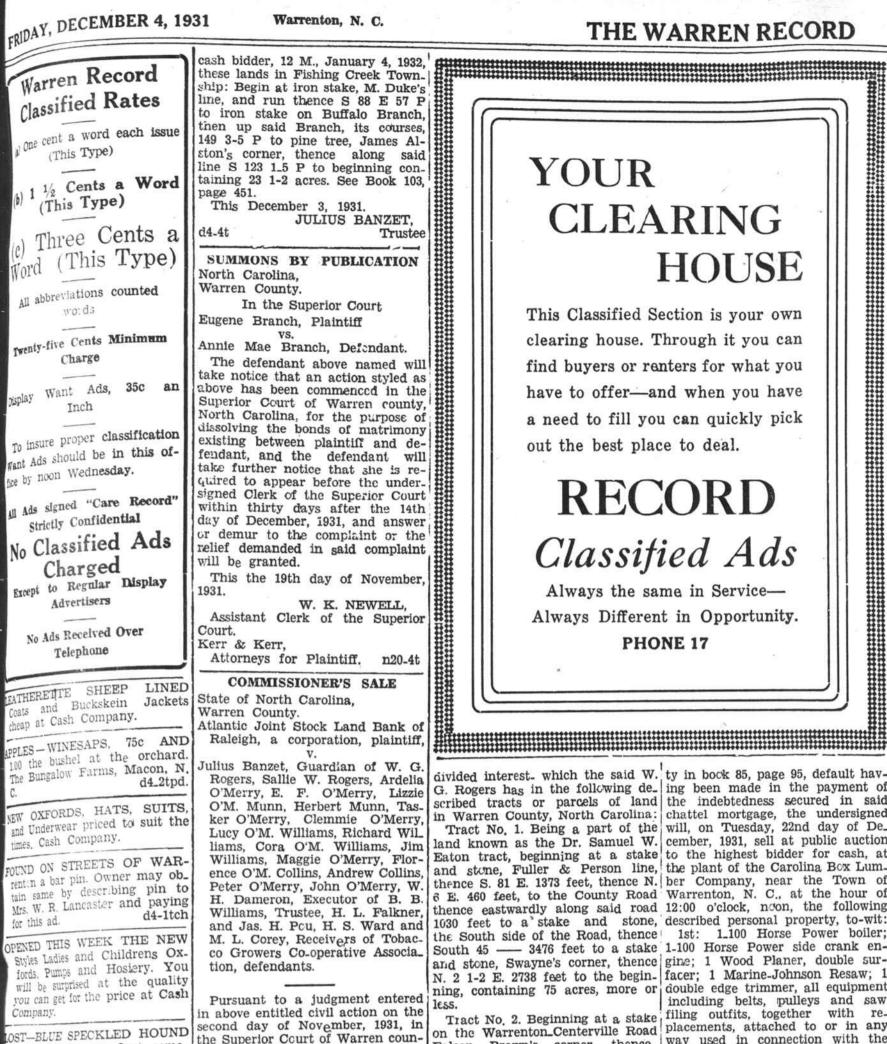
meda Faulkner on South, the Street

on Road on West, and lands of

Adam Williams on North and East.

JULIUS BANZET,

This December 1, 1931.



the Superior Court of Warren counfemale, brown cars. Lost somety by the Clerk, I will on the sev. where around Vicksboro comenth day of December, 1931, at 12 spot, Return to Warren Record o'clock M., at the Courthouse door in Warren County sell at public office and receive reward. R. P. auction to the highest bidder there. Lassiter, Warrenton, N. C. for the following described lands

ICE YOUNG COW-FREST IST situated in Hawtree Township, Warof the Fuller & Person Tract. This the 28th day of November, for said land. 931. January; gentle; child can lead ren County, North Carolina, com-\$35 will cause change of prising 231.2 acres, more or less, and of the Fuller & Person Tract. bounded and described as follows: W. E. Davis, Creek, All that certain tract of land situ W. J. PINNELL, d27-2tpd ated in Hawtree township, Warren d4_4t County, North Carolina, being bounded on the North by the lands ADMINISTRATRIX NOTICE of N. B. Baskerville and W. G. Having qualified as Administrao9-tfc Rogers, East by Hawtree Creek and trix upon the estate of W. W. Pe-Wortham's Branch, Hicks Estate, gram Jr., late of Warren county. ize, any length. Delivered any. South by Wortham's Branch. lands where in Warren County. H. C. of Ed. Stegall and Bob Carroll; N. C., this is to notify all persons having claims against said estate West by Public Roads, lands of W to present same to me properly verified, on or before October 27th, W. Cawthorne, T. J. Holt and W. G. WOOD. Rogers, containing 231.2 acres, as ANTED-OAK CORD 1932, or this notice will be plead tate description, price and loca- per survey of C. E. Foster and W. in bar of recovery. All persons intion. J. Edward Allen, Superin- E. Spruill, Maps to be found in debted to said estate will please Book 72, page 414, and map Bock make immediate settlement. 1, page 29, Warren Registry, as per This the 27th day of October, map of J. W. Taylor made Decem. ber 12th, 1924, and attached to the 1931. LEGAL NOTICES MRS. W. W. PEGRAM, Jr. abstract on file wth the Atlantic Joint Stock Land Bank of Raleigh o30-6t Administratrix

> All bids will be received subject to rejection or confirmation by the

> Clerk of Superior Court of Warren

County and no bid will be accepted

Notice is now given that said

JULIUS BANZET,

NOTICE OF SALE UNDER

EXECUTION

In the Superior Court

Commissioner.

lands will be resold at the same

This 2 November, 1931.

North Carolina,

Warren county.

C. C. Hunter

W. G. Rogers.



Always the same in Service-Always Different in Opportunity. PHONE 17

divided interest- which the said W. ty in bock 85, page 95, default hav- 4 1932, these lands in Warren G. Rogers has in the following de_ ing been made in the payment of County: In Sandy Creek Township. scribed tracts or parcels of land the indebtedness secured in said bounded on the north by the lands in Warren County, North Carolina: chattel mortgage, the undersigned of Nat Davis, on South by lands of Tract No. 1. Being a part of the will, on Tuesday, 22nd day of De_ James Henry Davis and the lands land known as the Dr. Samuel W. cember, 1931, sell at public auction of Billy Mayfield; on East by lands Eaton tract, beginning at a stake to the highest bidder for cash, at of James Henry Davis; on West by and stone, Fuller & Person line, the plant of the Carolina Box Lum- lands of Billy Mayfield, containing thence S. 81 E. 1373 feet, thence N. ber Company, near the Town of 85 acres, more or less. 6 E. 460 feet, to the County Road Warrenton, N. C., at the hour of thence eastwardly along said road 12:00 o'clock, noon, the following 1030 feet to a stake and stone, described personal property, to-wit: d4-4t the South side of the Road, thence 1st: 1_100 Horse Power boiler; South 45 - 3476 feet to a stake 1-100 Horse Power side crank enand stone, Swayne's corner, thence gine; 1 Wood Planer, double sur-

1931.

Attorneys.

Sherift

J. T. PRUITT,

Yarborough & Yarborough,

COMMISSIONER'S SALE

Court in that Tax Suit entitled:

Warren County vs. Peter T. Wil_

liams, June P. Alston, Florence M.

Alston, Peter R. Alston, and Christ-

cbel Alston, I will sell publicly to

GET RID

Directed by judgment of Superior

Mortgagee.

d4_3t

Tract No. 2. Beginning at a stake filing outfits, together with re-South 1 1.2 East 283 feet to a stake, which is now situated upon the 50 cent size, 3 oz. is enough for thence S. 81 E. 1949 feet to a stake, which is now situated upon the 50 cent size, 3 oz. is enough for thence along said Road in a West- ty, occupied by the Carolina Box erly direction to the beginning, containing 17 acres, more or less, and being tract No. 4 cm the map ties of the first part in the lesse Number 10 and guaranteed by W.

Court in that Tax Suit entitled: Warren Couny vs. Wilson Goode et ux I will sell publicly to highest cash bidder, courthouse door, War. renton, N. C., 12 M, January 4th, 1932, these lands in Warren county: In Sandy Creek Township, a tract of land containing 73 acres, described as the Largo-Goode and Champion land listed and, or, owned by. William Goode for 1928 taxes. This December 1st, 1931. JULIUS BANZET, d4-4t Commissioner COMMISSIONER'S SALE Directed by judgment of Superior Court in that Tax Suit entitled: Warren County vs. Charlie Brodie, I will sell publicly to high_ est cash bidder, courthouse door, Warrenton, N. C., 12 M. January This December 1, 1931. Commissioner. RATS DIE N. 2 1-2 E. 2738 feet to the begin- facer; 1 Marine-Johnson Resaw; 1 so do Mice, once they eat RAT DIE. ning, containing 75 acres, more or double edge trimmer, all equipment And they leave no odor behind. including belts, pulleys and saw on the Warrenton_Centerville Road placements, attached to or in any package. CATS and DOGS won't Falcon Brown's corner, thence way used in connection with the touch it. Rats pass up all food to South 1 1.2 East 283 feet to a stake above described property all of get Rat Die. Two sizes.

ning.

d4-4t

The life estate of Peter T. Wil-

liams will first be offered for sale;

if sufficient sum is not bid for such

life estate to satisfy the judgment

the fee simple will then be offered

COMMISSIONER'S SALE

JULIUS BANZEL.

Commissioner

for sale to the highest bidder.

This December 1, 1931.

thence N. 5 E. 463 feet to the Road, Tasker Polk land in Warren coun_ Pantry, Kitchen and Cellar.

Sold and guaranteed by W. A.

highest cash bidder, courthouse COMMISSIONER'S SALE door, Warrenton, N. C., 12 Noon, Directed by judgment of Superior January 4 1932, these lands in Fish-Court in that Tax Suit entitled: Court in that Tax Suit entitled: ing Creek Township Warren coun_ Warren County vs. Lucy Shearin Warren Couny vs. Washington ty: A tract of land containing 88 acres, more or less, part of the and Sam Shearin, agent, I will sell Davis and wife, Lillie Davis, I will Tucker Tract; listed in the name publicly to highest cash bidder, sell publicly to highest cash bidder of Maggie Alston for 1928 taxes, beginning at a stake on the East courthouse door, Warrenton, N. C., 12 M., January 4, 1932 these lands side of the public road, Lot No. 2 12 M., January 4 1932, these lands in Warren County, Warrenton corner, thence along said road in Warren county Fishing Creek Township: 1 acre, more or less. about S. 45 E 1850 ft. to a white Township: A tract of land contain-, owned by and listed in the name cak, thence E 270 ft. to a hickory, ing 8 acres, adjoining lands of of Washington Davis for 1928 taxes, thence N 22 E 3003 ft. to a dogwood, Gartha Carr, owned and listed in being a parcel of land 1 acre more thence N 45 W about 502 feet to a the name of Lucy Shearin for 1928 or less, near Petars, in Ridgeway, stake, N. 2 corner, thence with No. taxes, listed by Sam Shearin, agent, adjoining lands of Alfred and Al-2 line S 52 W 2970 feet to begin-This December 1, 1931. JULIUS BANZET,

d3-4t Commissioner. COMMISSIONER'S SALE Directed by judgment of Superior

Court in that Tax Suit entitled: Warren County vs. Lee Clanton et ux and William Clanton et ux, I will sell publicly to highest cash

bidder, courthouse door, Warren_ ton, N. C., 12 M., January 4 1932, these lanas in Warren County Jud-Directed by judgment of Superior kin3 Tewr ship: 12 acres described as Home, listed in the name of A. B. Clanton for 1928 taxes. This December 1, 1931. JULIUS BANZET,

d4-4t Commission

When HEADACHE Is Due To Constipation

OFTEN one of the first-felt effects of constipation is a HEADACHE. Get at the bottom of the trouble with a dose or two of Thedford's Black-Draught. Don't strangle nature's outcry with mere pain-killers, but relieve the constipation - enjoy

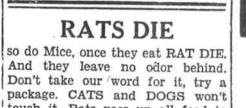
the refreshing relief which thousands of people have reported from the use A of Black-Draught in such conditions. Black-Draught is made of finely powdered leaves and roots of ap-proved medicinal plants.

Mr. L. P. Duncan, 329 W. Lincoln St., Tullahoma, Tenn., writes: "A few weeks ago I had headache. Having Black-Draught on hand and knowing it was good, I took it and it relieved me. A few nights ago I took it again with splendid results." Thedford's



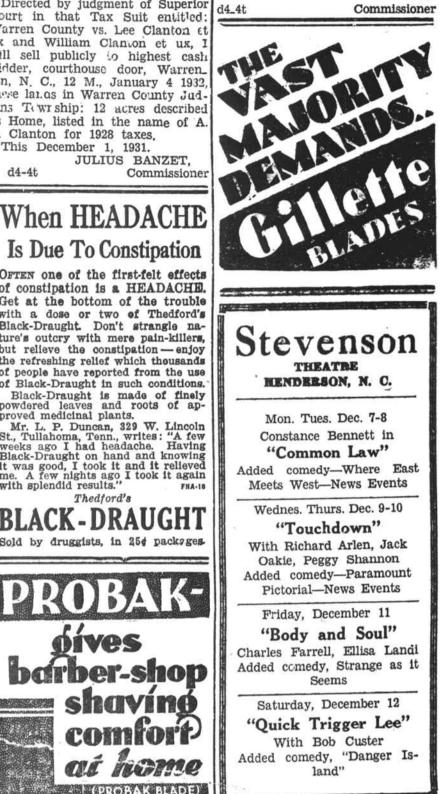
dives

JULIUS BANZET.



75 cent size, 6 oz. for Chicken

at home (PROBAK BLADE



OR SALE - WOOD OF ANY ength, \$2.50 per load. Telephone 1220. W. B. Crinkley. R SALE-CEDAR POSTS-ANY

Davis, Inez, N. C

undent of Schools, Warrenton.

TRUSTEE'S SALE

described as follows: owered by trust deed executunderto the ed trustee, by Austin Harris wife, Mourning Harris, record, in office of Register of Deeds of aren County in Book 128, page upon default and note holder's lest, I will sell publicly to highcash bidder at courthouse door, C., 12 Noon, Decemthese lands in War-County: Beginning at a stake thence down the said Branch, it side of Macon and various courses, 4930 feet to a stone; oro road in Walter Hunt's line. thence South 79.30 W. 310 feet to nce with said Hunt's line S. 84 a stone; thence North 89.30 West grees E 168 feet to a stake. 1330 feet to the beginning, and beence N. 201.2 degrees E. 300 feet ing tracts No. 1 and No. 2 heretoa stake, colored school lct corfore conveyed to said W. G. Rogers er. Thence with said lot N. 811-2 by deed of Tasker Polk and B. B. grees W. 223 feet to a stake on Williams, Trustees, and duly record side of Macon and Embro ed in the office of the Register of and. Thence with said road S. 9 Deeds of Warren County, North grees W. 289 feet to beginning, Carolina. ng 11-2 acres, more or less. The Terms of sale are Cash.

This Nov. 18, 1931. W. Y. BICKETT, Trustee. 20_4t-c-wbc

TRUSTEE'S SALE OF LAND or reported unless its maker shall Empowered by a deed of trust John E. Williams deposit with said Clerk at the close of the bidding the sum of \$193.18 ed October 29, 1919, and reided in the Register of Deeds of either in cash or by certified check Warren County, N. C., in as a forfeit and guaranty of com. tok 107, page 72, default having pliance with his bid, the same to an made in the payment of the be credited on his bid when acceptids thereby secured. I will at the ed. owners of the same, auction to the highplace and upon the same terms oldder for cash at the Courtsaid Warren County at 2 o'clock P. M. of the same day unless said deposit is sooner made. the 29th day of Defollowing de_ Every deposit not forfeited or acthe situated in Shocco cepted will be promptly returned to Warren County, N. C .: | the maker. as Guilford Hill tract of on the North by East or South-East N13_4t of Henry Christmas, by the lands of Person, West outh-West by the lands of Wil-Johnson, containing 50 acres, the 25th day or November,

WILLIAM T. POLK Trustee.

By virtue of an execution direct. TRUSTEE'S SALE ed to the undersigned from the by trust deed exe- Superior Court of Warren County Anthony J. Alston and in the above entitled action, I will the B. Alston, March 1, on the 6th day of January, 1932, to the undersigned trustee, at 12 o'clock. M., at the courthouse in Warren Registry, book door of said County, sell to the Page 299, upon default and highest bidder for cash to satisfy request, I will sell pub_ said execution, all the right, title y at courthouse door to highest and interest (being a one-half un_


Beginning on the East side of the MORTAGEE'S SALE OF VALU-County Road, and thence along said ABLE PERSONAL PROPERTY road in line with Cawthorne, Holt Under and by virtue of the power and Rogers 3078 feet to a stone on contained in a certain chattel East side of County Road; thence mortgage executed by L. V. Parker South 87 East 1120 feet to a stone and L. V. Parker, trading as the thence North 1.45 West 409 feet to Carolina Box Lumber Company, to a stone; thence S. 87 E. 2210 feet J. T. Pruitt, duly recorded in the to Hawtree Creek; thence down the office of the Register of Deeds of Creek 1100 feet to Wortham's Franklin County in book 294, pages! Branch in line with Hicks' Estate 129_130, and in the office of the

OF DISEASE GERMS in nose mouth and throat Let Zonite cleanse away the accumulated secretions, kill the germs, prevent disease. Highly germicidal. Soothing to membranes. Register of Deeds of Warren coun-

Where There's LIFE Insurance There's Hope

Sad enough . . . the widow . . . suddenly alone and bereaved. But doubly sad . . . the widow whose husband refused to face facts and insure himself against the inevitable . . . the widow who is left at the mercy of an indifferent world.

Protect your loved ones! Insure with



BUY YOUR PRINTING AT HOME

0 2000000000000

soccesecood

We are equipped to take care of your orders for printing. Modern machinery, a large stock of paper, tags, envelopes, cards and card boards carried at all times. Experienced and capable workmen. We strive in all cases to give conscientious service and do work that will please the customer.

The trade-at-home idea should apply in the printing business. Why give your work to an outside solicitor when you can but it at home, and probably get a better price by so doing. We'll be glad to come see you.

> Call on us for information concerning your Christmas Advertising. We can furnish you with a lay-out and all the newest in cuts to put force into your message.

Press Publishing Co.

Printers -:- Publishers

Warrenton, N. C.