Plummer Spruill

Shocco, 141 acres

Shocco, 47 acres

Shocco, 87 acres

Fishing Creek, 141 acres

Fishing Creek, 9 acres

Warren Record Classified Rates

934

hence

L. to

acres,

pre-nton,

by bid.

a) one cent a word each issue (This Type)

b) 1 ½ Cents a Word (This Type)

(c) Three Cents a Word (This Type)

All abbreviations counted words

Iwenty five Cents Minimum Charge

Display Want Ads, 35c an Inch

To insure proper classification Want Ads should be in this ofhe by neon Wednesday.

il ids signed "Care Record" Strictly Confidential No Classified Ads Charged Except to Regular Display

No Ads Received Over Telephone

Advertisers

TRNIP SEED-WE HAVE ALL streties new crop turnip seed. W. The Federal Lank Bank Miles Hardware Company.

worker clover seed—Superior to D. P. McDuffie, Trustee not and we look for still higher Defendants. pries. W. A. Miles Hardware

gested, call or write A. B. Wesm Insurance-Rentals, Hendera10-2t

FRUIT JAF:S - MASON - BALL pints 80c. quarts 90c, half gal. \$1.20, 1-2 pint jelly glasses 50c dz. Jar tops, rubbers, wrenches, funnels. W. A. Miles Hardware Company

RSENATE LEAD - MYERS Sprayers-Just recieved shipment

rare Company

ELFOLD LOST—A MASONIC alfold containing few dollars lost Theatre or vicinity last week. nder keep money if billfold is turned. P. D. Jones, Record a10

HE PRICE OF WOOD WILL ADwinter. Jones Brothers.

OHNSONS PASTE WAX-WITH no slipping on floors. W. A. Miles Hardware Company.

RUBBER BILLTING - WE CARRY in stock Red Indian Rubber Belting in all widths from one to eight inches. Cost just a little we - worth a whole lot more the average belting. W. A. Mes Hardware Company.

BOLTS-WE CARRY IN STOCK tolts in all sizes from 1-8 x 1-2 ach to 3-4 x 24 inches. We feel Fure that we can take care of our wants on bolts. W. A. Miles Hardware Company.

EST GRADE BINDER TWINE-Big stock corn knives—all styles. W. A. Miles Hardware Company.

ARDWARE-YOU HAVE HEARD before — "If its Hardware — We have it"--We carry a large stock P in order to live up to this slogan-We challenge you to call for any item in the Hardware line. W. A. Miles Hardware Company.

FOR SALE-RECEIPT BOOK-Small & large—in duplicate—Also Chattle Mortgages and other blank forms. Press Publishing Company.

LEGAL NOTICES

NOTICE OF SALE OF REAL ESTATE

forth Carolina, ounty of Warren.

Under and by virtue of the power and authority contained in that certain deed of trust executed by Stanley W. Powell and wife, Mary Susan Powell and Ruina T. Williams (Widow) to the Raleigh Savings Bank and Trust Company, trustee which said deed of trust is dated January 1 1926, and recorded in Book 118, Page 14, of the Warren County Registry, default having been made in the payment of the indebtedness therby secured and in he conditions therein secured, the indersigned substituted trustee by astrument recorded in Book 138, Page 199, Warren County Registry on Thursday, August 23, 1934 or about twelve o'clock noon, at courthouse door at Warrenton, orth Carolina, offer for sale and all to the highest bidder for cash

outowing described property:

All that certain piece, parcel or bond or note of the purchaser payfrom P. K. Williams and wife to balance due the plaintiff. Stanley W. Powell, of date, August 18th, 1909, said deed being duly re-corded in Deed Book No. 79, at Clerk of said Superior Court and

plete description of the same. will require deposit of 10 per cent guaranty of compliance with his of the amount of the bid as evidence bid, the same to be credited on his bid ground faith. of good faith.

This the 23rd day of July, 1934. JOSEPH L. COCKERHAM, jy27-4t Substituted Trustee. Robert Weinstein and Victor W. Thompson, Attorneys. Raleigh, N. C.

NOTICE OF FORECLOSURE SALE OF LAND

State of North Carolina, County of Warren. of Columbia, Plaintiff,

W CROP HUNGARIAN GROWN James Milam, Emma Milam, iomestic grown seed—Clover crop Citizens Realty & Loan Co., was very short —prices are high and Farmers Loan & Supply Co.,

in above entitled civil action on the of said deed of trust, the under-NOW AND SAVE-DRY PINE 9th day of July, 1934, in the Super-Sib Wood cut stove or heater for Court of said County by the of August, 1934, at 12 o'clock noon, Eigths, \$2.50 per cord delivered Clerk, I will on the 3rd day of Sep-Warrenton. Phone 17. Jones tember, 1934, at 12 o'clock M., at ren County N. C. offer for select temper, 1934, at 12 o'clock M., at the County Courthouse door in said County sell at public auction to the highest bidder therefor the follow-SALE OR RENT-238 ACRE highest bidder therefor the followam in Judkins township. If in- ing described lands, situated in said county and state in Sandy Creek Township, comprising 121 acres, more or less, and bounded and described as follows:

and twenty-one (121) acres, more ers and beginning at a willow tree or less, located, lying and being in on Watson's Spring branch and run Sandy Creek Township, County of thence S. 19 deg. E 28 chains 30 Warren, and State of North Caro- links to a stone on old Telegraph lina, being bounded on the north Road, thence Easterly along old SENATE LEAD — MYERS by the lands of Dr. Gill; East by road about 12 chains to a stone, prayers—Just recieved shipment the lands of Foster et als; south by the lands of Chas. Hunt et als; west the by aforesaid Dr. Gill et als; and to a stone; thence S. 7 deg. E. 24 WSH AND CLOVER BLADES & having such shapes, metes, courses Smath handles — We have all and distances as will more fully aplength blades. W. A. Miles Hard- pear by reference to a plat thereof made by Thos. Taylor, Surveyor, dated May 10, 1917, a copy of which appears filed with the Federal Land Bank of Columbia, S. C."

The terms of sale are as follows: One-fourth (1-4) of the accepted Dam; thence up Watson's Spring bid to be paid into Court in cash, Branch its various courses to the and the balance on credit, payable beginning, containing 366 acres, in four (4) equal annual installments, with interest thereon from in the partition of the Thomas G. per centum per annum.

bid shall be applied toward the G. Plummer Tract, and number 4 payment of the costs of this action, on the Thomas G. Plummer tract, will receive free one set of four including the compensation to the less 95 1-4 acres sold off to H. C. Rug-Taks Holds rugs in place— Commissioner, unpaid taxes assess- Bemis. See Deed Book 74, page 460 ed upon the property and assessments which may be past due and unpaid, and judgment of the plaintiff in the order stated. The credit successful bidder at the hour of portion of the accepted bid due sale. plaintiff shall be evidenced by a bond or note of the purchaser, pay- 30th day of July, 1934. able to the Commissioner secured SOUTHERN LOAN & INSURANCE by a first mortgage over the premises, and the remaining balance of the credit portion of the accepted bld, if any, shall be evidenced by a

tract of land containing one hun-able to the Commissioner, and sedred and thirty-five and one-half cured by a second mortgage over (1351-2) acres, more or less, situate, the premises; the said first mortlying and being on the Ransom's gage over the premises, and the Bridge Road, about twelve (12) bond or note secured thereby shall miles south of Warrenton, N. C., in be assigned by the Commissioner to Fork Township, Warren County, the plaintiff, and the second mort-State of North Carolina, having gage over the premises and the bond such shapes, metes, courses and distances as will more fully appear by by the Commissioner subject to the reference to a plat thereof, made by further order of this Court; provid-J. D. Palmer, surveyor, May 1913, ed, however, that the purchaser shall and attached to the abstract now have the right to pay in cash the on file with the Atlantic Joint Stock whole or any part of the credit por-Land Bank of Raleigh, the same tion of the accepted bid. The purbeing bounded on the North by the chaser shall pay for the preparalands of Mrs. R. T. Williams, on tion and recording of all papers inthe East by the lands of the John cluding the requisite revenue Graham Estate, on the South by stamps; provided, however, that the lands of R. E. Williams, on revenue stamps need not be placed the West by the lands of E. F. and on the deed of conveyance to the M. W. Alston, and being the iden-tical tract of land conveyed by deed chaser, or on the bond securing any

page 215 in the office of the Register of Deeds for Warren County, State of North Carolina, to which reference is made for more com-Five (\$135) Dollars, as a forfeit and

> Notice is now given that said lands will be resold at the same place and upon the same terms at 2 o'clock P. M. of the same day unless said deposit is sooner made. Every deposit not forfeited or accepted will be promptly returned to

the maker. This 1st day of August, 1934. JULIUS BANZET, Commissioner. a3-4t

NOTICE OF SALE By virtue of the authority contained in that certain deed of trust executed on the 1st day of January 1923, by Mary P. Collins, to Southern Trust Company, Trustee, and recorded in book 116, page 214, of the Office of the Register of Deeds for Warren County, N. C., default Pursuant to a judgment entered having been made in the conditions signed Trustee will, on the 31st day ed property:

All that certain tract of land containing 366 acres, more or less. situated on the Henderson road, about 5 miles from the town of Warrenton, in - Township, War-"All that certain lot, tract or par-cel of land containing one hundred the lands of Fate Weaver and othchains 20 links to Phoebes Creek or Tar Kiln branch; thence up said creek or branch its various courses to ford on Old Telegraph road; thence up said road in a Westerly direction 41 chains 96 links to a stone corner for lot No. 4; thence N. 9 1-2 deg. W. 42 chains to Mill being composed of Lots Numbers 1 pur stove and heater wood for date of sale at the rate of six (6%) Plummer tract, and number 6 in the division of the Lucy P. Jones The cash portion of the accepted tract (originally part of Thomas and 79, page 577 and 89, page 239. A deposit of five per cent of the amount bid will be required of the

This notice dated and posted this

CO. TRUSTEE. (Formerly Southern Trust Co.) By Worth & Horner, Attorneys. Elizabeth City, N. C.

NORTH CAROLINA-WARREN COUNTY

Foreclosure Suits For Taxes

Actions instituted during the month of July, 1934

(Third Notice)

Name of Plaintiff		Name of	Township
		Defendants	& Acreage
Warren	County	B. H. Browning	River, 2 lots
(4	"	W. T. Ferrell	River, 2 lots
**	44	J. R. Glasgow	River, 1 lot
66	44	W. B. Gray	River, 1 lot, 35 a
**	44	T. N. Harrison	River, 1 lot
66	44	T. N. Harrison	Judkins, 2 acres
61	66	J. D. King	River, 33 acres
**	66	Mrs. W. H. Nicholson	River, 2 lots
44	**	T. W. Newson	River, 5 acres
46	66	W. M. Perkins	River, 1 lot
66	44	J. H. Riggan	River, 3 lots
66	**	Mrs. M. A. Sillery	River, 2 lots
46	14	F. D. Shearin	River, 55 acres
44	66	Mrs. L. G. Shearin	River, 80 acres
64	66	Mordecai Shearin	River, 30 acres
			,

J. W. Scofield H. L. Salman R. L. Salmon K. B. Topping C. J. Vaughan Ernest Whitby J. W. Warren Lewis Alston Robert H. Brown Jr. Nancy J. Carter Jasper F. Carter Prince Carter Sr. Gertrude Carter D. M. Carter C. C. Fitts Willie Gregory Ed Green Henry Howard J. E. Howard Maggie Jones Z. V. Royster Wilson Robinson Carris Turner Thollie Wilkins Ben Wilkins

Mrs. J. W. Shearin

THE WARREN RECORD

H. L. Bobbitt W. N. Bobbitt H. D. Bobbitt S. T. Thorne Mrs. Lee Currin Mrs. Margaret C. Davis L. R. Harris R. A. Harris Mrs. H. K. Kenyon J. J. and M. W.

Nicholson M. W. Nicholson Mrs. T. V. Overby W. H. Riggan N. M. Thornton R. B. Thornton Est. Mrs. R. E. Thornton Estate

W. H. Davis Hy Davis S. W. Goode S. Green Washington Hawkins

Ben H. Harrison Jeremiah Jones S. A. Long Russell Palmer Anna Somerville Tom Warrick Misses Emma & Helen Palmer

C. Ammons J. E. King Robert Rivers H. C. Weaver Wise Granie Con. Company W. C. Weldon

W. K. Alston Tull Davis W. O. Harris Est. Ed J. Hunt William Jones Lafayette Jones Lucy Mushaw James Moss Jim Mayfield Al Perkinson A. P. Scott W. A. Sturdivant George Walker J. M. Frazier W. G. Fleming N. H. Gholson B. H. Hawks A. B. Laughter P. W. Perry Tom Plummer Bell Rodwell George Sledge Bashaw Shearin Percy L. Vaughan G. A. Daeke W. A. Kimball N. L. Williams Fanny Basket Cyrus Boyd W. O. Evans Cornelia W. Evans A. J. Edwards Wm. H. Henderson Alec Hilliard Betty Kersey Mingo Mosley Annie Parks Tom S. Plummer J. D. Dickerson Louis Dickerson D. C. Evans

Piedmont Supply Company Peter Allen John J. Boyd C. B. Branch Champ Brodie Roger Champion Albert B. Davis Charlie Davis Robert H. Foster Thomas M. Foster Rhoden Green Henry Hayes John T. Kearney James Milam Willie Perry Matthew Plummer Ernest Solomon

John Henry Williams Mrs. Sallie B. Reavis John B. Alston Alfred Alston Ernest Linwood

Alston Al Davis Annie H. Davis Robert Hawkins David L. Jones Tollis Kearney Joseph Kearney Wille Kearney Willie J. Park Thomas Park W. H. Richardson

River, 30 acres River, 1 lot River, 5 acres River, 4 acres River, 1 lot River, 25 acres River, 55 acres River, 1 lot River, 1 lot River, 20 acres River, 25 acres River, 39 acres River, 60 acres River, 18 acres River, 38 acres River, 56 acres River, 24 acres River, 38 acres River, 161 acres River, 217 acres River, 79 acres River, 1 lot River, 10 lots River,/11 acres River, 25 acres River, 20 acres River, 24 acres

Sixpound, 234 acres Sixpound, 24 1-2 acres Sixpound, 108 acres, 2 lots Sixpound, 1 lot

River 35 acres

River, 24 acres

Sixpound, 27 acres

River, 2 lots

Sixpound, 481-2 acres Sixpound, 45 acres Sixpound, 5 acres Sirpound, 1 lot Sixpound, 123-4 acres Sixpound 442 acres

Sixpound, 150 acres, 1 lot Sixpound, 28 acres Sixpound, 371-2 acres Sixpound, 2 acres Sixpound, 1 acre

Sixpound, 144 1-2 acres Sixpound, 1-4 acre Sixpound, 1 acre Sixpound, 17 acres Sixpound, 1 acre Sixpound, 110 acres Sixpound, 1 lot

Sixpound, 162 acres Hawtree, 1 lot Hawtree, 51 acres Hawtree, 18 acres Hawtree, 10 acres

Hawtree, 20 acres

Hawtree, 15 acres

Hawtree, 141-2 acres Hawtree, 8 acres Hawtree, 169 acres Hawtree, 10 1-2 acres Hawtree, 8 acres Hawtree, 8 acres Hawtree, 52 acres Hawtree, 2 acres Hawtree, 13 acres Hawtree, 1 lot Hawtree, 141-2 acres Hawtree, 1 lot Hawtree, 51 acres Smith Creek, 7 lots Smith Creek, 2 lots Smith Creek, 1 lot Smith Creek, 100 acres Smith Creek, 1 lot Smith Creek, 71-2 acres Smith Creek, 1 lot Smith Creek, 5|3-4 acres Smith Creek, 5 acres Smith Creek, 51-2 acres Smith Creek, 109 acres Nutbush, 1 lot Nutbush, 82 acres Nutbush, 12 acres Nutbush, 44 acres Nutbush, 62 acres Nutbush 28 acres Nutbush, 19 acres Nutbush, 15 acres Nutbush, 50 acres Nutbush, 67 acres Nutbush, 42 acres Nutbush, 5 acres Nutbush 84 acres Nutbush, 60 acres Sandy Creek, 115 acres Sandy Creek, 50 acres

Sandy Creek, 15 acres Sandy Creek, 76 acres Sandy Creek, 24 acres Sandy Creek, 182 acres Sandy Creek, 173 acres Sandy Creek, 25 acres Sandy Creek, 158 acres Sandy Creek, 54 acres Sandy Creek, 118 acres Sandy Creek, 75 acres Sandy Creek, 96 acres Sandy Creek, 75 acres Sandy Creek, 103 acres Sandy Creek, 121 acres Sandy Creek, 58 acres Sandy Creek, 30 acres Sandy Creek, 68 acres

Sandy Creek, 66 acres

Sandy Creek, 100 acres Shocco, 31 acres Shocco, 53 acres Shocco, 113 acres

Shocco, 54 acres Shocco, 115 acres Shocco, 37 acres Shocco, 61 acres Shocco, 7 acres Shocco, 91 acres Shocco, 63 acres Shocco, 74 acres Shocco, 25 acres Shocco, 137 acres Shocco, 74 acres

Sherman Williams Rosa Williams J. L. Burgess Daniel J. Alston Lucy Alston Leslie Brinkley James H. Davis James Richardson Enoch Solomon Joe T. Williams Peter T. Williams H. L. Watson H. L. Bobbitt Mrs. S. N. Claygon Mrs. S. G. Daniel J. G. Harriss A. H. Newsom Panacea Springs Co. W. H. Stansbury W. M. Stallings N. M. Thornton Molly Arrington J. A. Alston June Alston J. P. Brown Clarence Brown Geo. W. Carroll Savannah Copeland Eugene Hudgins Robert Manley J. P. & Lucy Neal Jane Nicholson Lee Strong Joe S. Williams Mrs. J. C. Daniel F. R. Hight J. D. Thompson Peter Allen, Sr. Tom Alston W. T. Alston E. M. Bridgeford Thos. H. Bullock Hilliard Cheek Henry Coleman Alfred Davis Annie B. Davis Amanda R. Davis Ben Davis Horace Davis Joseph Davis Julia Davis Marvin Davis Edmund Fields Willie Fogg Eugene Foster Jas. H. Green Alphonso Hicks Walter Hunter Sam Jerman Johnnie Johnson Kernel Johnson James Jones Mary Jane Jones Phil Jones Tommy Jones Walter Jones James Jordan Richard Jordan Oscar Pettus J. Baker Plummer William Plummer H. H. Reavis Joe Solomon

James Taylor Joe Towns Martha E. Tunstall A. B. & J. W. Vanlandingham J. W. Vanlanding-

ham J. Williams Burwell Williams Debnam Williams Geo. W. Williams Johnnie W. Williams Laura T. Williams Nelson R. Williams Sol H. Williams Mrs. A. J. Wright

John D. Alston Mrs. Maria Williams Mrs. Rue Williams Alfred M. Alston Charlie G. Alston Bell Green James Allen Perry Walter Sneed John Williams Sr. Phil B. Williams Robert Williams Rosa Williams Willie L. Williams John T. Woodard

J. A. Bradley & Bro.

O. C. Harrison

J. R. Stark

Fishing Creek, 50 acres Fishing Creek, 46 acres Fishing Creek, 53 acres Fishing Creek, 44 acres Fishing Creek, 35 acres Fishing Creek, 70 acres Fishing Creek, 221 acres Fishing Creek, 31 acres Judkins, 75 acres Judkins, 300 acres Judkins, 2 acres Judkins, 64 acres Judkins, 121 acres Judkins, 178 acres Judkins, 383 acres Judkins, 100 acres Judkins, 266 acres Judkins, 30 acres Judkins, 13 acres Judkins, 20 acres Judkins, 230 acres Judkins, 10 acres Judkins, 129 acres Judkins, 11 acres Judkins, 10 acres Judkins, 12 acres Judkins, 207 acres Judkins, 40 acres Judkins, 5 acres Judkins, 28 acres Warrenton, 50 acres Warrenton, 3 lots Warrenton, 1 lot Warrenton, 25 acres Warrenton, 4 acres Warreton, 3-4 acre Warrenton, 6 acres Warrenton, 22 acres Warrenton, 90 acres Warrenton, 1 acre Warrenton, 21 acres Warrenton, 7 acres Warrenton, 1 lot Warrenton, 3 acres Warrenton, 30 acres Warrenton, 3 acres Warrenton, 2 acres, 1 lot Warrenton, 1 lot Warrenton, 4 acres Warrenton, 2 acres Warrenton, 75 acres Warrenton, 382 acres Warrenton, 5 acres Warrenton, 2 acres Warrenton, 2 acres Warrenton, 1-2 acre Warrenton, 1 acre Warrenton, 51 acres Warrenton, 13 acres Warrenton, 12 acres Warrenton, 25 acres Warrenton, 19 acres, Warrenton, 2 lots Warrenton, 22 acres Warrenton, 125 acres Warrenton, 1 acres Warrenton, 25 acres Warrenton, 1 lot Warrenton, 99 acres Warrenton, 1 acre, 1 lot Warrenton, 25 acres Warrenton, 24 acres

Warrenton, 53 acres

Warrenton, 1 acre Warrenton, 4 acres Warrenton, 24 acres Warrenton, 10 acres Warrenton, 30 acres

Warrenton, 25 acres Warrenton, 2 acres Warrenton, 1 acre Warrenton, 6 acres Warrenton, 4 acres Fork, 386 acres Fork, 925 acres Fork, 129 acres Fork, 44 acres Fork, 75 acres Fork, 49 acres Fork, 98 acres Fork, 60 acres Fork, 22 acres Fork, 48 acres Fork, 42 acres Fork 22 acres

Fork, 40 acres Fork, 10 acres Roanoke, 601 acres Roanoke, 214 acres Roanoke, 57 acres

All persons claiming any interest in the lands above described take notice that actions to foreclose the same for non-payment of 1931 taxes due Warren County have been instituted in the Superior Court of said county, and you are required to appear, present and defend your claim within six months from the date of this notice, otherwise you will be forever barred and foreclosed of any and all interests in and to the lands above described and the proceeds derived from the sale thereof.

This first day of August, 1934.

W. K. NEWELL,

Assistant Clerk Superior Court.

Julius Banzet, County Attorney.



J. B. POINTER CIGAR CO., RALEIGH, N. C., DISTRIBUTORS

THE FACT FINDERS—and Their Discoveries


35 acres


Year Taxes


Delinquent

1931


By ED KRESSY













I.LEWIS CIGAR MFG. CO. Makers. NEWARK. N.

