Friday, August 27, 1948

Miss Gill Honored At Luncheon Here

Miss Emma Vic Gill, brideelect of October was complimented Wednesday, when Mrs. Jerry S. Buffaloe was hostess at a luncheon at 1 o'clock at her home in Zebuthroughout the home.

The luncheon table was centered with an arrangement of asters. Miss Gill was presented china

in her chosen pattern.

A three course luncheon was served to Miss Gill, honoree, Miss Catrina Gill; Mesdames Ruric Gill, mother of the bride-elect, Willard Gill, Irby Gill, Randolph Hend- West side of Foster Street and

at Pilot Mountain, N. C.

NOTICE OF SALE OF LAND FOR PARTITION

missioner will, on Saturday, the 11th day of September, 1948, beginning at 10:00 o'clock, A. M., Eastern Standard Time, at the premises hereinafter described (beginning with Tract No. 4 at 10:00 o'clock A. M. and progressing through Nos. 3, 2, 1 and "Beaver Dam Farm" tract in that order), in or near Wakefield. Wake County, North Carolina, offer for sale to the highest bidder, for cash thise certain tracts or parcels of land lying and being in Little River Township, Wake County, North Carolina, and more particularly described as follows:

LOT NO. 1: Beginning in the center of Bunn Street, and on the East side of Vance Street; thence along the East side of Vance

The Zebulon Record

Vance Street, South 24 degrees degrees West, 60 feet across Bunn 41 degrees East, 441 feet to an iron corner of Bryant Pace heirs, late Alfred A. Pippin.

ginning.

center of Proctor Street, on the ricks and Joe Wotton of Wendell. corner of Ray Gainey; thence

along the said Green's line, South along the Mial lines, South 14 de-66 degrees East 620 feet to the grees 30 minutes East, 472 feet to corner of Mrs. E. T. Jones; thence a stake; thence North 70 degrees Under and by virtue of an order along the Jones line and the line East, 121 feet to a stake on the of the Superior Court of Wake of lot No. 2, South 24 degrees West side of the right-of-way of County, made in the special pro- West, 276 feet to the corner of lot N. C. Highway No. 64; thence ceeding entitled: "Shelton S. Pip- No. 3; thence North 66 degrees North 12 degrees East, 184 feet pin and wife, Elizabeth Pippin: West, 260 feet to the corner of along the same to a stake; thence Rochelle P. Strowd and husband, Hubert Eddins; thence along Ed- North 14 degrees 30 minutes West, W. C. Strowd; Exum E. Pippin and dins line, South 24 degrees West, 309 feet to the aforesaid Mial's wife, Pearl Pippin; Allan A. Pip- 300 feet to the said Eddins corner, corner; thence along the South pin and wife, Lucille W. Pippin; and the North side of Bunn Street; line of the aforesaid road, North and Hugh H. Pippin, unmarried thence along the North side of 70 degrees East, 185 feet to an iron Plaintiffs, vs Doyt D. Pippin, De- Bunn Street, North 66 degrees stake, corner of Joe Tippett; fendant," the undersigned Com- West, 100 feet; thence South 24 thence along Tippett's lines, South

hundredths (11.17) acres.

ning at a stake on the South side along the West line of Foster of the Louisburg Road and corner Mr. and Mrs. Raleigh Alford Street and the lines of Ray Gainey of Turner Bolton heirs; thence spent the weekend with Mr. Al- and Hubert Eddins, North 24 de- along the South side of said road, ford's sister, Mrs. Oscar A. Hunter grees East, 1326 feet to an iron North 70 degrees East, 338 feet to pipe, corner of E. H. Green; thence the corner of Ode Mial; thence

Jubication

6

West, 296 feet to the beginning, Street thence with the South line stake; thence North 28 degrees thence with said Pace line North containing two and one tenth of Bunn Street South 66 degrees East, 185 feet to an iron stake on 12 degrees East, 578 feet to a stake, (2.1) acres, and being the lot on East, 200 feet to Franklin Street; Beaver Dam Creek, and the afore- Pace's corner; thence North 88 dewhich is situated the home of the thence along the West line of said Tippett's corner; thence down grees 30 minutes West, 460 feet Franklin Street, South 24 degrees Beaver Dam Creek with Tippett's across the highway to Gums in the LOT NO. 3: Beginning at the West, 150 feet to the corner of the line, South 64 degrees 30 minutes line of the said Bolton heirs; Northeast intersection of Franklin Wakefield Baptist Church lot; East, 350 feet; North 55 degrees thence along said Bolton line lon. Summer flowers were used and Bunn Streets; thence along thence along the same, North 66 East, 237 feet; North 78 degrees North 15 degrees 30 minutes West, the East line of Franklin Street, degrees West, 200 feet to the corn- 30 minutes East, 448 feet to point- 564 feet to the beginning, con-North 24 degrees East, 300 feet; er of the aforesaid Church lot; ers on said Creek and corner of taining forty and two-tenths thence South 66 degrees East, 100 thence South 24 degrees West, 540 Mrs. Miley Hicks; thence along the (40.2) acres. feet; thence South 24 degrees feet to the center of Proctor Hicks line, South 14 degrees West, West, 300 feet; thence North 66 Street; thence along the center of 1543 feet to a stone, said Hicks 1948. degrees West; 100 feet to the be- the same, North 66 degrees West, corner in C. H. Massey line; thence 260 feet to the beginning, contain- along said Massey lines North 74 LOT NO. 4: Beginning at the ing eleven and seventeen one- degrees West, 515.5 feet to a stake in a branch; thence North 80 de-BEAVER DAM FARM: Begin- grees West, 553 feet to a stone,

Page Seven


This the 11th day of August,

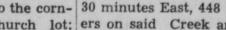
Howard E. Manning Commissioner Attorney at Law 801 Capital Club Building Raleigh, North Carolina

Baby Chicks and Started Chicks **Electric Brooders**

Chicken House Spray for Lice and Mites D. D. T. Fly Spray for Home and Barns


MASSEY'S HATCHERY





Street, North 24 degress East, 139 feet to a point on the East side of the Louisburg Road; thence along the East side of the same, North 33 degrees 30 minutes East, 410 feet to a stake in a drain, and corner of the Massey land; thence up the same, South 2 degrees West, 180 feet; South 24 degrees West, 185 feet; South 45 degrees West, 131 feet to a stake in said drain, and corner of Edgar Stone; thence along said Stone line, and center of Bunn Street, North 66 degrees West, 288 feet to the beginning, containing two and three-tenths (2 3-10) acres.

LOT NO. 2: Beginning at the Northwest intersection of Vance Street and Bunn Streets: thence along Bunn Street, North 66 degrees West, 300 feet to the corner of Lot No. 3; thence along the line of Lot No. 3 North 24 degrees West, 326 feet to the corner of Mrs. E. T. Jones lot; thence along the Jones line, South 66 degrees East, 100 feet to the corner of said Jones lot in the line of S. H. Hoyle's heirs; thence South 24 degrees West, 30 feet to the corner of lot No. 2; thence along the Hoyle line, South 66 degrees East, 200 feet to said Hoyle's corner, in the West line of Vance Street; thence along the West line of



Make Sure His Dome Properly!

-BY FACTORY-TRAINED MEN -ACCORDING TO FACTORY SPECIFICATIONS — USING FACTORY-APPROVED EQUIPMENT

What a thrill to WHIRLAWAY . . . on a Futuramic holiday! Free from work . . . thanks to Oldsmobile's Hydra-Matic Drive. Free from worry . . . thanks to Oldsmobile quality service. That's why it's smart to stop before you go-at your Oldsmobile dealer's for a scientific lubrication and a thorough-going inspection. Oldsmobile lubrications follow factory specifications. And Oldsmobile mechanics are experts when it comes to spotting trouble before it happens. So drop in soon. After we put your car on the lift, you'll note a new "lift" in its performance.



For Bicycle Repair See **BILL STRICKLAND** At Home on Horton St.

OLDSMOBILE YOUR DEALER J. M. Chevrolet Company — Zebulon