PAGE TWO

LEGAL ADVERTISEMENTS LEGAL ADVERTISEMENTS

NOTICE

Notice is hereby given all parties R. S. Jones and Geo. B. Patton, that application is being filed with Receivers of the Macon County the Pardon Commissioner for the Farmers Federation, Defendants. pardon of Bynum Sanders.

This the 22nd day of Nov., 1932.

11-24-2tp-12-1

NOTICE North Carolina,

Magon County.

Notice is hereby given that the undersigned will on the 1st day therefor the following described of December 1932, apply to the lands: Governor for a parole for Verdun

granting the said parole, will file their protest with the Governor being on the Cartoogechaye Road, By Satulah Council of North Carolin on or before about 12 miles southeast from the said date.

1932. N24-2tc-D1

NOTICE OF SALE North Carolina,

Macon County.

vested in the undersigned trustee the lands of C. T. Byrd, Joe & by deed of trust executed by D. J. T. Watts, on the east by the G. Stewart and wife, Goldie N. United States Forestry survey, on Stewart, dated December 15, 1927, the south by the United States and recorded in the office of the Forestry survey and lands of Nor-Register of Deeds for Macon Coun- man Brake and on the west by the ty. N. C., in book No. 30, page United States Forestry survey and 533, and default having been made the M. H. Stamey heirs and T. J. in the payment of the indebtedness Roane. secured thereby, and the holder of The terms of sale are as fol-the notes secured by said deed of lows: one-fourth cash and the baltrust having demanded that the ance in four equal yearly payments. by said deed of trust and exercise and no bid will be accepted or

trustee, will therefore by virtue of of the bidding the sum of Five the power of sale by said deed of Hundred and no-100 (\$500.00) Doltrust in it vested on Friday, the lars, as a forfeit and guaranty of door in Franklin, N. C., at public cepted. auction to the highest bidder for Notice is now given that said cash the following described pro- lands will be resold at the same perty :

A certain lot or parcel of land 2 o'clock P. M. of, the same day in or near the city or town of unless said deposit is sooner made. and more particularly described as to the maker. follows:

Beginning at a stone on the N. 1932. side of White Oak Street and W. side of Riverview Street at the N17-4tc-J&J-D8 intersection of said streets, the same point being 850 feet from the intersection of Riverview and Main Streets and running thence with the W. side of Riverview Selma Holland and husband H. C. in J. M. Moore's line; thence with and fifty dollars dated 18th day of said line S 4 W 70 feet to a stone February 1931 and recorded in

B. M. Moffitt: Finely Moffitt; and Pursuant to a judgment entered in above entitled civil action on MRS. BYNUM SANDERS. the 7th day of November, 1932, in the Superior Court of said County by the Clerk, I will on the 12th

day of December, 1932, at 12 o'clock M., at the County Courthouse door in said County sell at public auction to the highest bidder

All that certain piece, parcel or Reeves; all persons protesting tract of land, containing 265 acres, more or less, situate, lying and shape, metes, courses and distances as will more fully appear by reference to a plat thereof made by A. T. Siler, from a survey made R. H. Munger. November 8th and 9th, 1921, and WHEREAS, power of sale was being bounded on the north by

Anderson.

place and upon the same terms at

LEGAL ADVERTISEMENT the N. side of White Oak Street; Book No. 31 page 403, Records of thence with the N. side of said Macon Co., N. C., and default be day of January, 1933, at 12 o'clock, at the court house door in ginning, being Lot No. 9 and part first note secured thereunder and said county, sell to the highest bidof Lot No. 8 of the J. M. Moore the parties to whom said money der for cash to satisfy said execuis due having declared all of said tion, all the right, title and interest notes due and payable under the which the said J. L. Barnard, determs of said deed of trust and on fendant, has in the following detheir demand. scribed real estate and personal and friends. I will therefore on Saturday the 1 will inference on Saturday the property: 10th day of Dec. 1932 and between 1st TRACT. Beginning at a lothe legal hours of sale, at the cust stake on the southwest margin ville, W. Va., returned home re- spent Thanksgiving with his brothcourt house door in the town of Franklin, in said county, sell at public auction for cash to satisfy situated S 3 W from a rock re-last week for shopping were Mr. By authority of the power of sale vested in the undersigned trus-tee by a certain Deed of Trust ex-ecuted by L. M. Holland and wife Josephine Holland, to George Pat-deed of trust from Selma Holland to C. Holland to O. F. Mores Josephine Holland, to George Pat-ton, Trustee. the 21st day of July, 1928, said Deed of Trust be-ing register of Deeds for Macon Coun-ty in Book of Mortgages and Macon Co., N. C., to which deed ty in Book of Mortgages and Macon Co., N. C., to which deed

A. B. SLAGLE,

North Carolina.

Macon County.

ionity all persons having claims In Highlands Township, Macon

against the estate of said deceased County, North Carolina, on the

to exhibit them to the undersigned waters of Cullasaja River, known

on or before the 28th day of Oct., as Sugarfork River, adjoining the

1933 or this notice will be plead lands of C. F. Redden and others

sons indebted to said estate will NING at a stake in the west line

please make immediate settlement of State Grant No. 900, said stake

in bar of their recovery. All per- and bounded as follows, BEGIN-

Sheriff of Macon County.

ENTRY NOTICE

being South 8 degrees 30" West

365 feet from the beginning corner

of said Grant No. 900; runs South

8' 30" West 780 feet with the west

stake in said boundary line; thence north 45 degrees west 595 feet to

a stake; thence north 61 degrees

This 1st day of November, 1932.

O. E. MOSES, Trustee.

ADMINISTRATRIX NOTICE

be plead in bar of their recovery.

W. A. HAYS, Administrator.



Street S. 86 E. 144 feet to the be- ing made in the payment of the

This 22nd day of November, 1932. COMMERCIAL NATIONAL BANK, Trustee. By: Jones & Jones, Attorneys. N24-4te-D15

NOTICE OF SALE North Carolina,

Macon County.

certain indebtedness in said deed scription of the lands to be sold. 1 1-4 poles to a stake and pointers; Monday of last week. While in This Nov. 9th, 1932 of trust set forth, and default having been made in the payment N10-4tp-12-1 of said indebtedness :

I will, therefore, sell at the Court House door in Franklin, Macon County, North Carolina, on Mon-

day the 19th day of December, of N. H. Ray, deceased, late of then with the southwest margin of improved. 1932, at 12 o'clock noon, to the Macon County, N. C., this is to said Highway S 35 deg. 15 min E highest bidder for cash the following described real estate:

A tract or parcel of land situate to exhibit them to the undersigned acres. in Sugar Fork Township, Macon on or before the 25th day of This the 11th day of November, weeks on business. County, North Carolina, and de- October, 1933, or this notice will 1932. scribed as follows:

Adjoining the lands of A. M. All persons indebted to said estate Holland, General Watkins and Mat will please make immediate settle- N17-4tc-BofF-D8 Bryson and others, and being my ment. This 25th day of Oct., 1932. Elizabeth Ray, Administratrix. home land on which I live. Containing 35 acres more or less, and O27-6tp-D1 being the same land conveyed by ADMINISTRATOR'S NOTICE deed to me by Marion Holland.

This 16th day of November, 1932 GEORGE PATTON, Trustee N17-4tc-BofF-D8

NOTICE OF FORECLOSURE SALE OF LAND State of North Carolina,

County of Macon. The Federal Land Bank of Columbia, Plaintiff,

Mack Moffitt, Administrator of This 28th day of Oct., 1932. the Estate of Geo. W. Moffitt; M. Moffitt; Macon County Supply N3-6tp-D8 Company; Bank of Franklin; A. R. Higdon and Dick Hudson trading NOTICE OF EX. JTION SALE boundary line of said grant to a as Franklin Hardware Company; E. John H. Dalton W. Long; E. A. Dowdle; R. M. Shook; E. B. Rickman; Joines J. L. Barnard

Motor and Tractor Co.; J. R. Pen-By virtue of a writ of venditioni east 630 feet to the BEGINNING, dergrass; Geo. M. Cole; A. B. exponas directed to the undersigned containing four acres more or less. Stagle: J. F. Moffitt; F. D. Mof- from the Superior Court of Macon fitt; Myrtle Moffitt; E. P. Mof- County in the above entitled ac- ALEX MOORE, Entry Taker. fitt; Mack Moffitt; Fred Moffitt; tion, I will, on Monday, the 2nd N3-6te-D8

Deeds of Trust Book No. 31 page as so recorded reference is hereby to a stake and pointers in Horn's Mr. and Mrs. Ed Roper went college. 79, to secure the payment of a made and had for a more full de-19, to secure the payment of a more full de-10, to here hereby to be cold line; then N 31 deg. 30 Min. E to Franklin to attend court on Monday of last weak While in

then N 10 1-2 poles to a stake on town they visited their daughter, top of a ridge, the northwest corn- Ruth, who was a patient at Angel er of the Hood tract; then with Brothers' hospital.

said line S 85 deg. 30 min. E 92 Miss Ruth Roper came home poles to a stake in the southwest Wednesday evening of last week Having qualified as administratrix margin of State Highway No. 286; from Angel Brothers' hospital much

N

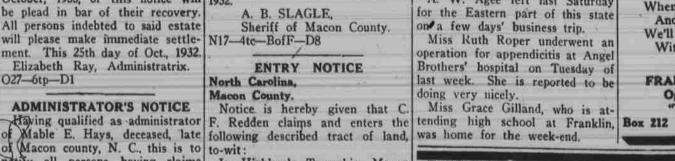
.

Perly Hyde was in Franklin at notify all persons having claims 9 1-4 poles; then S 46 E 11 poles tending court last week. against the estate of said deceased to the beginning, containing 25.6

A. W. Agee is in Asheville, where he is spending two or three FRANKLIN SHOE SHOP SAYS

A. W. Agee left last Saturday for the Eastern part of this state on a few days' business trip. Miss Ruth Roper underwent an operation for appendicitis at Angel Brothers' hospital on Tuesday of last week. She is reported to be doing very nicely.

Notice is hereby given that C Having qualified as administrator F. Redden claims and enters the tending high school at Franklin, Box 212



A Charming Place Where You May Entertain Delightfully. This new 17 Story Club-Hotel affords its guests the perfect home when in New York

THE SUTTON

330 East 56th Street (Sutton Place Section)

NEW YORK

Daily Rate From \$2.50

Special Rate for Groups of Four or More.

Spacious outside rooms from \$11.50 Weekly

Suites from \$20 Weekly

OPEN AIR ROOF LOUNGE

REE SWIMMING POOL

The teachers, Miss Henderson, Kambow Springs Miss Fergueson, Miss Mosley, and Miss Williams spent the Thanks-Paul Vaught and L. O. Bailey giving vacation at their respective made a business trip to Andrews homes,

on Tuesday of last week. Chas. Wilson, of Andrews, spent The Rev. N. C. Duncan, of Thanksgiving with his son, Carl, Franklin, held services Sunday at the Church of Incarnation here. J. E. Danielson, who spent the

Sidney McCarty, of Augusta, Ga., past week on business at Raineser, the Rev. Raymond McCarty. He returned to Augusta Tuesday.

Dinner guests of Mrs. Guy Paul

The time honored custom of

Funeral Service BRYANT FURNITURE COMPANY Franklin, N. C.

When the wind blows And the snow falls We'll mend the holes

With hammer and awls. -Troy Horn.

FRANK' 'Y SHOE SHOP **Opposite** Courthouse "We Buy and Sell"

Troy F. Horn

-

+

-

or pain that Bayer Aspirin

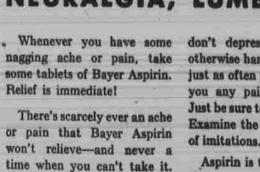
don't depress the heart, or otherwise harm you. Use them just as often as they can spare you any pain or discomfort. Just be sure to buy the genuine. Examine the package. Beware

Aspirin is the trade-mark of Bayer manufacture of monoaceticacidester of salicylicacid.

The tablets with the Bayer cross are always safe. They





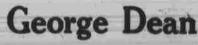


HEADACHES, NEURITIS NEURALGIA, LUMBAGO

PAIN

PAY YOUR TAXES NOW AND SAVE EXTRA EXPENSE

office will remain open each afternoon as usual.



TOWN CLERK

on the second Monday in February, 1933.

The Clerk was directed to go out and collect as much

as possible prior to these sales. Hence, the town office

will be closed part of the time in the mornings while the

Clerk is Collecting delinquent taxes and water rent. The

The 1931 list will be adventioned in Jama