

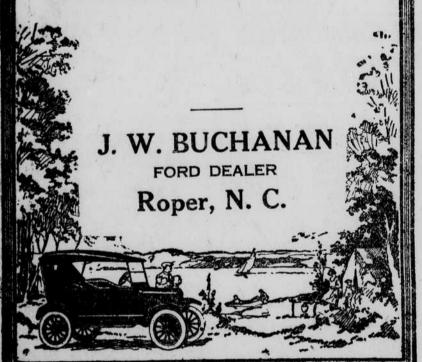
Why waste any more time longing for the pleasures you can get out of a Ford Car? Start now to make the Touring Car or any other type you may select, your own.

Soon you will have it to drive anywhere you want to go-camping-visiting-picnicking-or to your work.

Under the terms of the Ford Weekly Purchase Plan you can enroll for as little as \$5.

We will deposit your payments in a local bank at interest. You can add a little every week. Soon the payments plus the interest, will make the car yours.

You will be surprised how little time it really takes to get a Ford after you make the start. Don't put it off-Enroll today. Come in and let us give you full particulars.



FRIDAY, JULY

High School Auditorium

The Volunteer Fire Co.

O-NIGH

Presents with a large company of home talent singers and performers a grand double bill of unusual merit, featuring in

PARTI

The Burlesque "GAS ATTACK", "SIS HOPKINS AND HER BEAU, BILIOUS" and the Laughable, Burlesque Melodrama

"The Fatal Cup"

or, "The Countess' Long Lost Daughter"

PART II 'The Follies of 1923' **OPERATIC** MINSTREL REVUE!

DRAINAGE TAX SALAE

The land of the Following named persons will be sold at the Court House Door in Plymouth, North Caro-tins, on the 26th day of July, 192: at 12 o'clock noon for drainage as seasments of the Washington County Drainage District No. 5. for the year

1922:	
William D. Evans (Lot No. 69)	\$161.6
In L. Cooper (Lot No. 5)	161.60
J. Dormbousky	7.8
Levi Woodley	41
George Boughden	.80
C. Maxwell	.22
C. Maxwell W. R Swain (W. M. Bateman)	135 1:
Levi Woodley	4.06
L. L. Lewis	.20.
For the year 1923:	
George Gustoff	209 68
M. C. Carr	309.68.
A. C. Carr	619.38.
I. L. Cooper B. C. Chambers	619.36
B. C. Champers	309 68
Ida Mighell Fred W. Burrell	154.84
F. H. Riddle	309.68
Wynn C Mighell	929.04.
Wyne C Migneil	809.68.
W. T. Biggs	309.68
Jean A. Williams	309.68
John K. Radford	154.84.
Edmond Weidman	154.84
M. T. Anderson	
William G. Olvin	619 36.
Fred Fasse	929.04.
H.E. Fasse and wife	625.73
J. K. Eckhart	584.18
Frances L. Ray	545.87
Victor Lewis	24.19.
William D. Evans	.548.40
D. J. Saunders	309.68
Terms of sale cash.	
This the 25th day of June,	1993.
J. K. F	EID.
Tax Co	
Aun v	

NOTICE OF SALE

PURSUANT to power vested in me

described as follows, to-wit:

nning at an iron marker which od as follows, to-wit: Begin-

the intersection of the Pung-

nal with the Eastern right.

2640 feet to an iron marker, a corner thence South 25 deg. 35 min. West 1.20 feet to an iron marker, a corner; thence North 64 deg. 25 min. West 552 feet to an iron marker, a corner; thence North 31 deg. 42 min. Easa 2039 feet to an iron marker, a corner; thence North 25 deg. 35 min. East 176 feet to an iron marker, the place of BEGINNING; Containing Fifty-two and Nine-tenths (52.9) acres, as shown on the Blue Print attached to the deed; being a part o. Lot Number Eight (8), South Division, as shown on the plot of the sub-division of the Eastern Carolina Home and Farm Association, Incor-porated, which is duly recorded in the Office of the Register of Deeds c Washington County, in Registration of

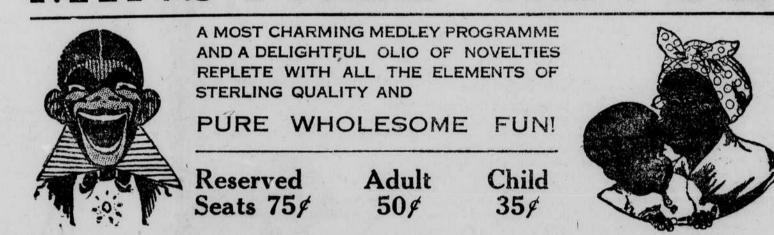
Titles Book No. 1, at Page 25." As shown on the plot of the sub-division of the Eastern Carolina Home Carolina, at the hour of 12:00 o'clock. and Farm Association. Incorporated, Noon, or as near thereafter as practi-which is duly recorded in the Office of the Register of Deeds of Washington bidder for cash, that certain tract of

the Register of Deeds of Washington bidder for cash, that certain tract of pone the safe from time to time a following the safe from time to time a may be necessary or advisable. Number Two (2) at Page One Hun as follows, to-wit: dred and Thirty-two (182). This tract of land is registered unparcel of land, situate in Washington der the laws of ahe State of North County, North Carolina, more par-Carolina for the registration and a ticularly described as follows: (Base of the safe from time to time a may be necessary or advisable. M. S. HAWKINS, Truster By Attorney in Fact. June 18, 1923 NOTICE OF COMsurance of land titles, and is Register-ed Number One Hundred (100).

TERMS of purchase, Cash. The purchaser at this sale will be his bid as evidence of good faith. which will be forfeited if the purchase is not completed by reason default of the purchaser to pay the balance of his bid.

The undersigned reserves the righ

Mueller, dated the 20th day of tober, 1917, and duly recorded in North Carolina, which said deed Truck accurate a superfection of the poly trust secures a purchase money a deed of trust executed by Buck Al-to Eastern Carolina Home and len, of Washington County, North iron marker, a corner; thence North m Association, Incorporated, (now rfolk Southern Land Company, In-dated the 20th day of July, 1917. and iron marker, a corner; the place of duly recorded in Washington County, beginning, being Forty-six and three-porated, which said debt has ma-horth Carolina, book...... page......, tenths (46.3- acres, more or less, as Association, Incorporated, (now and remains unpaid, I will, on maday the 30th day of July, 1923, the Court house door, in the Towr Plymouth, North Carolina, offer index the follow-North Carolina, book...... page......, tenths (46.3- acres, more or less, as a part of Lot No. Five (5), South Di-vision, and seventh-tenths (.7) acres, more or less, as a part of, Lot No. Six INCORPORATED, (now NORFOLK (6), South Division, as shown on the Plymouth, North Carolina, offer sale at public auction, the follow-described property, to-wit: If the following described tract or sol of land, situate in Washington aty. North Carolina, more par-SOUTHERN LAND COMPANY, IN CORPORATED), representing the Carolina Home and Farm Association purchase money of the land described Incorporated, which is duly recorded in said deed of trust, the said Buck in the Office of the Register of Deeds Allen having defaulted in the payment of the notes secured by said deed ' trust, and the said notes naving been declared due and payable, according to the terms thereof, and the said the Norfolk Southern Rail- Buck Allen also having defaulted in nce South 64 deg. 25 min. the payment of taxes, in violation of **540** feet to an iron marker, a the place of BEGINNING; mortgage, the undersigned C. I. M¹¹ South 64 deg. 25 min. East LARD, Trustee, will on Monday,



July 23rd, 1923, at the Court House cent of the amount of his bid as guaranty of good faith, pending condoor in the Town of Plymouth, North firmation.

"Beginning at an iron marker, which is located as follows, to-wit:

Start at the intersection of the East-The purchaser at this sale will be ern right of way line of Norfolk required to deposit at the time of the Southern Railroad, the Pungo River sale twenty (20 per cent) per cent of Canal, and the division line between his hid as evidence of grad faith Lots Numbers Five (5) and Six (6). South Division, as shown on the plot of the sub-division of the Eastern Carolina Home and tamn Association. Incorporated, which is duly recorded in the Office of the Register of Deeds The undersigned reserves the thin in the Onice of the Register of Deter-to continue the said sale from time to time or to postpone it to other days as may be necessary or advis-able. Numbers Twelve (12) and Thirteen C. I. MILLARD, Trustee. By M. S. Hawkins, Attorney 1 Fact. June 25, 1923. NOTICE OF SALE By virtue of the power contained in NOTICE OF SALE By virtue of the power contained in Notice at the place of the power contained in Notice at the place of the power contained in Notice at the place of the power contained in Notice at the place of the power contained in Notice at the place of the power contained in Notice at the place of the power contained in Trustee. Numbers Twelve (12) and Thirteen (13), respectively; thence with said right of way line North 25 deg. 35 min. East 1268 feet to an iron marker, 25 deg. 35 min. East 52 feet to an 164 deg. 25 min. East 2640 feet to an 170 marker, a corner: thence South 170 170 marker, a corner: the south 170 17 By virtue of the power contained in iron marker, a corner; thence South (6), South Division, as shown on the plot of the subdivision of the Eastern of Washington Councy, North Caro-lina, in Registration of Titles Bool Number One (1), at Page 25, sai Lots being Registered Numbers Twelve (12) and Thirteen (13), re-spectively; containing a total of Forty seven (47) acres.

The bidder at such sale will be required to deposit as much as 10 per The Trustee reserves the right t-reject any and all bids, and to post-pone the sale from time to time as

Trustee. By Attorney in Fact. June 18, 1923

NOTICE OF COM-MISSONER'S SALE. Under and by visite of a norder of the superior Court of Beaufort County made on June 11th, 1923 in the case of C. L. Carrow vs W. R. Bowen, Jr., and Lizzie E. Bowen, the undersigned Commissioner will, on Monday the 23rd day of July 1923 at one o clock P. M. before the courthouse door of Washington County at Plymouth, N. C. sell for cash to the highest bid der the following described rea lestate:

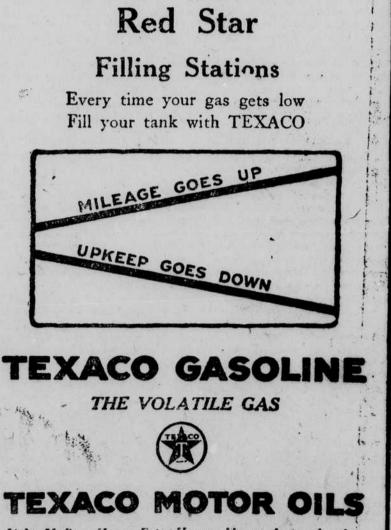
Known and designated as follows:-As the Folly land adjoining the lands of H. L. Bateman, N. L. Freeman a IR. W. Garrett and others containi'; eighty (80) acres more or less. Situ ate in Lee's Mill Township, Washington County, where Andrew Moore row-lives, being that tract of land willed by Mrs. Mary Bateman to the sai Mrs. Lizzie E. Bowen. This June 21st 1923. JUNIUS D. GRIMES.

Commissioner

E J Respects W W Ange Ange and Respess Plymouth, N. C.

Surveyors Engineers General surveying practice, drainage, etc., maps, plans, blue prints, estimates & specifications Prompt Service-Peasonable rates

ELECTRIC THE BEST FOR BITTERS AND KIDNEYS



Shift into Neutral at

Light, Medium, Heavy, Extra Heavy-Always clear, pale color

