
THURSDAY, NOVEMBER 5, 1925

. SDA



that whole wheat contains all the food elements essential to man. Bread is the staff of life, but the nutritive value depends on the

quality of flour that is put into it.

Our Stock of Flour Is the Best

the mills can make, and you have a choice of several excellent brands at this store. We sell also a select line of staple and fancy groceries. Our business policy, as you know, is

Courtesy - Cleanliness - Honesty - Service

JNO. R. CARSWELL

Staple and Fancy Groceries

Telephone 72

The name "DAVIS" has Kept This Town on Time for 50 Years.

Call and let us inspect your trusted time piece. Quotations Cheerfully Given Expert Workmanship Guaranteed.

Diamonds, Watches, Clocks, Jewelry and Optical Goods.

SAVE THE PIECES!

Lenses duplicated and prescriptions filled by Registered Optometrist.



Jeweler and Optometrist

THE WAYNESVILLE MOUNTAINEER

1, 2 and 3, of the T. D. Smith survey of the lands of F. K. May, in the Town of Canton, N. C., which survey and plat are registered in the office of the Medford Furniture Company, will and plat are registered in the office of the said Medford Furniture Company, will said Medford Furniture Company, will the Medford Furniture Company, will said Medford Furniture Company, will the the sequence of the sequence of the sequence of the Register of Deeds for Hay-wood County, N. C., to which plat. This the 4th day of November, 1925. MEDFORD FURNITURE CO. McCLURE FURNITURE CO. McCLURE FURNITURE CO. McCLURE FURNITURE CO. Nov. 26-pd TWO WORLD WAR VETERANS SENT TO SOLDIERS HOME. Clinton, N. C., October 27-corded in book <u>A</u>, page <u>448</u>, recorded by deed dated March 3rd, 1924, re-cords of deeds for Haywood County, N. C. 100% of hid he any moreor other in A daren Strickland barts of Capt. N. C.

be deposited with the Clerk at the time of the sale. This the 23rd day of October, 1925.

be deposited with the clerk at the Sale.
This the 23rd day of October, 1925. GUY WEAVER, Trustee.
INOW-JMQ-c
NOTICE OF SALE UNDER EXE. CUTION.
State of North Carolina, County of Laywood—In the Superior Court.
Haywood Supply Company vs.
vs.
vs.
vs.
dense two, so far as the Legion of claims for undersigned Sheriff of Haywood County from the Superior Court.
Haywood County in the above enricited at the above enricited actions now in my hands for vert and substite, were the asid learse.
delay the above door of said Haywood County, sell to the fighest bidder for exercisions all the right, title and interest which the said state in the said base. Curruis, and these two, so far as the Legion of claims for undersigned Sheriff of Haywood County from the Superior Court.
dilaywood County for the sabove count in the above contited at the said state store.
dilaywood County for the saberior of the applications for adjusted combined for executions now in my hands for vert assistance of the American.
dilaywood County against the said bese. Curruis, the defendant, hain in the furth, title and interest which the said for said far and substate. The RSUANCE OF \$75,000.00 Haywood County, sell to the inghest bidder for exercision and the set. The RSUANCE OF \$75,000.00 Haywood County, sell to the sighest bidder for the said set.
diaywood County, sell to the highest bidder for the said set.
curruit house door of said Haywood County, sell to the fighest bidder for the said set.
curruit house door of said Haywood County, sell to the fighest bidder for the said set.
curruit house door of said Haywood County, sell to the fighest bidder for the said set.
curruit house door of said Haywood County, sell to the highest bidder for the said set.
curruit house door of said Haywood County, sell to the figher at has in the court house door of said Haywood County, ight, title and interest which the said lesse C. Curtis, the defendant, has in the following described real estate, Be it Resolved by the Board of Al-dermen of the Town of Waynes-ville, as Follows: o-wit:

Being Lots Nos. 139, 140, 141, 142 in Block I, of Brookwood survey as per survey and map made by J. W

ELL eries *Cash and Delivery Cash and Cas*

the east side of Balsam Street; thence Section 4. A statement of the debt S. 6° 30' E. with said east side of of the Town of Waynesville has been Balsam Street 55 feet to the begin-ning, this being lot No. 144 in Block to the requirements of the Municipal I. Brookwood survey as per map made Finance Act, 1921, and is open to pub-

I. Brookwood survey as per map made by J. W. Seaver, Jr., surveyor. Third Tract. Lying and being a certain parcel of land on Richland Creek in the town of Hazelwood, N. C. and being Lots Nos. 156, 157, 158, 159, 160, in Block J. of Brookwood by J. W. Seaver, surveyor and bound-ed and more particularly described as follows: BEGINNING at an iron take in the incention of Brook and tition for its submission to the yoters stake in the junction of Brook and tition for its submission to the vot-ra Cedar Streets and corner of lot No. 160 and runs thence with the west Act, 1921, and in such event it shall margin of Brook Street South 11° E. take effect when approved by the 260 feet to a stake, corner of lots 155, voters of the Town of Waynesville stake corner of lots 151, 152; thence N. 10^{*} 30[°] W. 260 feet to a stake at the edge of Cedar Creek; November, 1925, and N. 10^{*} 30[°] W. 260 feet to a stake at the edge of Cedar Creek; November, 1925, and November, 1925, and State Stat

ence with said Cedar Creek N. validity

corded in book _____, page _____, rec-ords of deeds for Haywood County, N. C. 10% of bid by any person other than the holder of the notes, must be deposited with the Clerk at the This the 23rd day of October, 1925.

AN ORDINANCE AUTHORIZING THE ISSUANCE OF \$75,000,00 BONDS OF THE TOWN OF WAYNESVILLE, NORTH CAROLINA, FOR STREET PURPOSES,

S. 3³/₂ W. 29 poles and 7 binss to a large hemlock near an old field branch; thence leaving boundary S. 85° 30° E. 14¹/₂ poles to a stake in Smathers' Road; thence with said road as it Road; thence with said road as it

Totad; thence with said road as it meanders 11 calls as follows: N. 30° E. 20 poles; S. 52° E. 13½ poles to a mountain —; thence N. 77 E. 27 poles to the top of mountain; E. 14 poles N. 64° E. 24 poles; N. 53° E. 12 poles; N. 60° E. 26 poles; N. 75° E. 18 poles; N. 46° E. 16 poles; S. to a stake in J. B. Hyatt's line; thence with said line (NO) N. 24° We ha

Sheriff Haywood County, N. C.

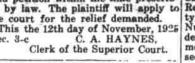
NOTICE OF SALE.

Haywood.

Section 1. Pursuant to the Municinal Finance Act, 1921, bonds of the Town of Waynesville, North Carolina are hereby authorized to be issued fr an aggregate principal amount not exceeding \$75,000.00, for the purposes thence with said line (NO) N. 24° W. 19 poles to a mountain oak on top of

State of North Carolina, County of power and authority vested in the undersigned Trustee, by virtue of the execution by J. C. Whitaker, a widow-er, of the hereinafter described dued of trust to the undersigned, W. G. Fortune, Trustee, for PEARSON GREGORY, the deed of trust bearing date of July 6th. 1925 and hence

Any action or proceeding question



4tc-5Nov.

ADVERTISING EXPERTS.

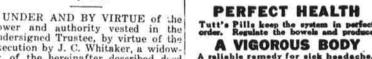
Having had eighteen years experiece in the printing and publishing business, we believe that we are entitled to be considered advertising

W. G. FORTUME,

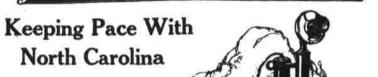
Trustee.

line; 4° W. Brook Street; S. 11 E. 20 feet hereinite 4:5,000.00 for the purposes to a stake in J. B. Hyatt's line; thence with said line (NO) N. 24* W. Section 2. The proceeds of said street S. 83 30 W. 163 feet to a stake in the edge of said street. S. 83 30 W. 163 feet to a stake in the edge of said street, S. 83 30 W. 163 feet to a stake on the edge of said street. S. 83 30 E. 150 feet to the beginning Second Tract. BEGINNING on a stake on the east side of Balsam and Cedar Streets and runs N. 83* 30° E. 150 feet to a stake in roth-east corner of Lot No. 83* 30° E. 150 feet to a stake in the edge of Said street, thence N. 6* 30° W. 55 feet to a stake in the edge of Said street S. 6* 30° E. with said east side of Balsam Street; thence S. 83* 30° E. 150 feet to a stake in the edge of Said runs N. 83* 30° E. 150 feet to a stake in the edge of Said runs N. 83* 30° E. 150 feet to a stake in the edge of Said runs N. 83* 30° E. 150 feet to a stake in the edge of Said runs N. 83* 30° E. 150 feet to a stake in the edge of Said runs N. 83* 30° E. 150 feet to a stake in the edge of Said runs N. 83* 30° E. 150 feet to a stake in the edge of Said runs N. 83* 30° E. 150 feet to a stake in the edge of Said runs N. 83* 30° E. 150 feet to a stake in the function of Lot 145, 150 feet to a stake in the of Lot 145, 150 feet to a stake in the of Lot 145, 150 feet to a stake in the function of Waynesville has been S. 83* 30° E. with said east side of Balsam Street; thence S. 6* 30° E. with said east side of Balsam Street; thence S. 83* 30° E. with said east side of Balsam Street; thence S. 83* 30° E. 150 feet to a stake in the principal and interest of said street to a stake in the printing and interest of said street to the BEGINNING. Street to a stake in the printing and interest of said street to the BEGINNING. Street to the BEGINNING street to the printing and can-the printing the printing the printing the printing We have had seven years experi-

We understand advertising and cannot understand why any printing should leave Waynesville if prices and quality are equal.



Tutt's Pills





WHY work hard scrubbing old, worn floors? Put on a coat of Kurfees Granitoid. It dries hard, smooth and glossy. Easy to clean, just mop it up-the gloss won't rub off. Granitoid is fine for linoleum, too. We have it-any color you like-handy size cans, ready to use. Made especially for home use.

HYATT & CO.

"Every Brush Stroke Means Lest Housework"

CI.

in

m

fie

DI

NOTICE OF SALE. Under and by virtue of the power of sale contained in a certain deed of trust executed by S. M. Hanes, Vir-ginia W. Hanes, his wife, J. R. Hare, and Lucy Hare, his wife, of Buncombe County, N. C., to the undersigned trustee, dated April 16th, 1925, and duly recorded in book 112, page 114 of the records of mortgages and deeds of trust, for Haywood County, and

of trust for Haywood County, and default having been made in the payment of the debt thereby secured and the holder of the notes having City of Canton, Haywood County, made demand upon the undersigned North Carolina, and being Lots Nor

164 feet to the BEGINNING ing must be commenced within thirty days Fourth Tract. Lying and being in after its first publication. (Signed) T. C. BREEDING, the town of Hazelwood, Haywood and being lots Nev. Nov. 19, c. 154, and 155, in Block J. of Brook-

wood survey as per map made by J wood survey as per map made by J. . W. Seaver, surveyor, and bounded and more particularly described as fol-lows: BEGINNING at an iron stake at the corner of Pine and Brook Streets and runs the north margin of Pine Street S. 79* W. 175 feet to a stake, corner of lot No. 155; thence North 10* 30* 117 feet to a stake; thence with the line of lot No. 156, N. 83* 30° E. 1714 feet to the

T. S. Brown, Jule Brown, Eva

said street S. 11 L. Lying and being in Fifth Tract. Lying and being in Haywood County in the town of Ha. Zelwood, N. C., and being lot 151, in Block J. as per survey and map made by J. W. Seaver, surveyor, and bound ed as follows: BEGINNING at a stake on the east side of Balsam and any other persons interested in the estate of Samuel E. Brown, Jr., Hilliary Brown, Jerry Brown, Edd Gray, Neu miah Cray Ered Gray and Pearl Gray, and stake on the east side of Balsam any other persons interested in the stake on the east side of Balsam tuns thence with the line between said bits north 83° 30' E. 16942 feet to a stake; thence N. 10° 30' W. 50 feet to a stake! thence S. 83°-30' W. 155 feet to Balsam Street; thence with said street S. 6° 30' 50 feet to the BEGINNING, the same being lot 151, in said Block J. on said map. Sixth Tract. Lying and being in Haywood County in and near the town of Hazelwood, N. C., and being Lots Nos. 25 and 26 in Block B. of Brook-wood Place as per survey and map made by J. W. Seaver and bounded and more particularly described as follows. Beginning on a stake in the margin of Kentucky Avenue, corner uns thence with the line between said take notice that a summons and nowood Place as per survey and map made by J. W. Seaver and bounded and more particularly described as follows. Beginning on a stake in the margin of Kentucky Avenue, corner they are required to be and appear be fore the Clerk of the Superior Court of Lot No. 24, and running thence N. 2" E. with the line of dot No. 24, 165 of Haywood County, at his office in Waynesville the 12th day of Decem-ber, 1925, and answer the petition which has been deposited in the office

teet to a stake, corner of lot No. 9 thence S. 88" E, 130 feet to a stake corner of lot No. 6; thence S. 20 W. of the Clerk of the Superior Court And let said defendants take notics that if they fail to answer or demor

This is to notify all parties that we are this day selling the stock of goods in the McDowell building, known as

Town Clerk NOTICE OF SERVICE BY PUBLI CATION.

North Carolina, Haywood County The Board of Education of Haywood County.

North 10^{*} 30[°] 117 feet to a stake; thence with the line of lot No. Brown, (Widow) Samuel E. 1 stake; thence with the line of lot No. Brown, Jr., Hillary Brown, Jerry 156, N. 83[°] 30[°] E. 171¹/₂ feet to the edge of Brook Street; thence with said street S. 11[°] E. 100 feet to the tal law of Sam Brown, deceased

ments. The enormous sums of money required

While this work is in progress your service continues day and night at a higher standard of efficiency and in greater volume than ever before.

Our success depends in a large measure upon your continued co - operation, which encourages the telephone workers to strive to serve you better.

MORGAN B. SPEIR, Carolinas Manager

"BELL SYSTEM"

SOUTHERN BELL TELEPHONE AND TELEGRAPH COMPANY



One Policy, One System, Universal Service



HE telephone construction program now in progress in the States of Alabama, Florida, Georgia and the Carolinas is the largest over undertaken by the Southern Bell Company. The additions and replacements this year will cost \$13,320,700.

More than \$1,893,000 will be expended in North Carolina this year for new telephone buildings, equipment, plant and replace-

to meet this development is largely new capital, which must be furnished by investors who have faith in the future of this State, or borrowed in the money markets.