THURSDAY, NOVEMBER 7, 1935

Winners of Haywood **County Fair Premiums**

(Continued from last week.)

POULTRY Ornamental Fowls-Silver Pheasant-G. E. PlottRibbon Ducks-1st-J. H. Beach\$0.50 2nd—Mrs. F. L. Leopard25 3rd—J. H. Beach Ribbon 4th—G. E. Plott Ribbon Turkeys-Ist-J. H. Beach 1.00 Guineas-Pearl-Bantams-2nd-H. W. Burnett, Jr. 3rd-H. W. Burnett, Jr. Chickens White Rocks-1st-Mrs. H. E. Wells 1.00 White Leghorns-1st-Mrs. Roy Haynes 1.00 Black Giants-1st (old trio)-G. F. Plott .. 1.00 Columbian Wyndottes-1st-Mrs. H. E. Wells 1.00 2nd-Mrs. Jessie Kinsland .. .50 Sheep Registered ram over 1 year-Registered ewe over 1 year-2nd-A. C. Walker E.00 3rd-J. B. Campbell. Registered ram under 1 year-Ist-A. C. Walker 2.00 2nd-A. C. Walker 3rd-J. B. Campbell.

ADMINISTRATOR'S NOTICE

Having qualified as administrator of the estate of R.A. Cathey, deceas-ed, late of the County of Haywood, this is to notify all persons having claims against the estate of the said deceased to exhibit them to the undersigned at his home at Waynesville, N. C., Route No. 1, on or before the 31st day of October, 1936, or this no-tice will be pleaded in bar of their recovery. All persons indebted to said estate will please make immediate payment to the undersigned.

This the 25th day of October, 1935, R. E. CATHEY, Administrator of the estate of R.

A. Cathey., No. 400—Oct 31 Nov 7-14-21-28 Dec 5

ALMINISTRATRIX NOTICE

Having qualified as administratrix of the estate of J. B. Potent, deceased, late of the County of Haywood. This is to notify all persons having claims against the estate of said deceased to exhibit them to the to the undersigned at her home in Canton, N. C. Route No. 2, on or before the 25th day of October, 1936, or this notice will be pleaded in bar of their recovery. All persons indebted to said estate will please make immediate payment

to the undersigned, This 22nd day of October, 1935, MRS. KIZZIE POTEAT, Administratrix of the Estate of J.

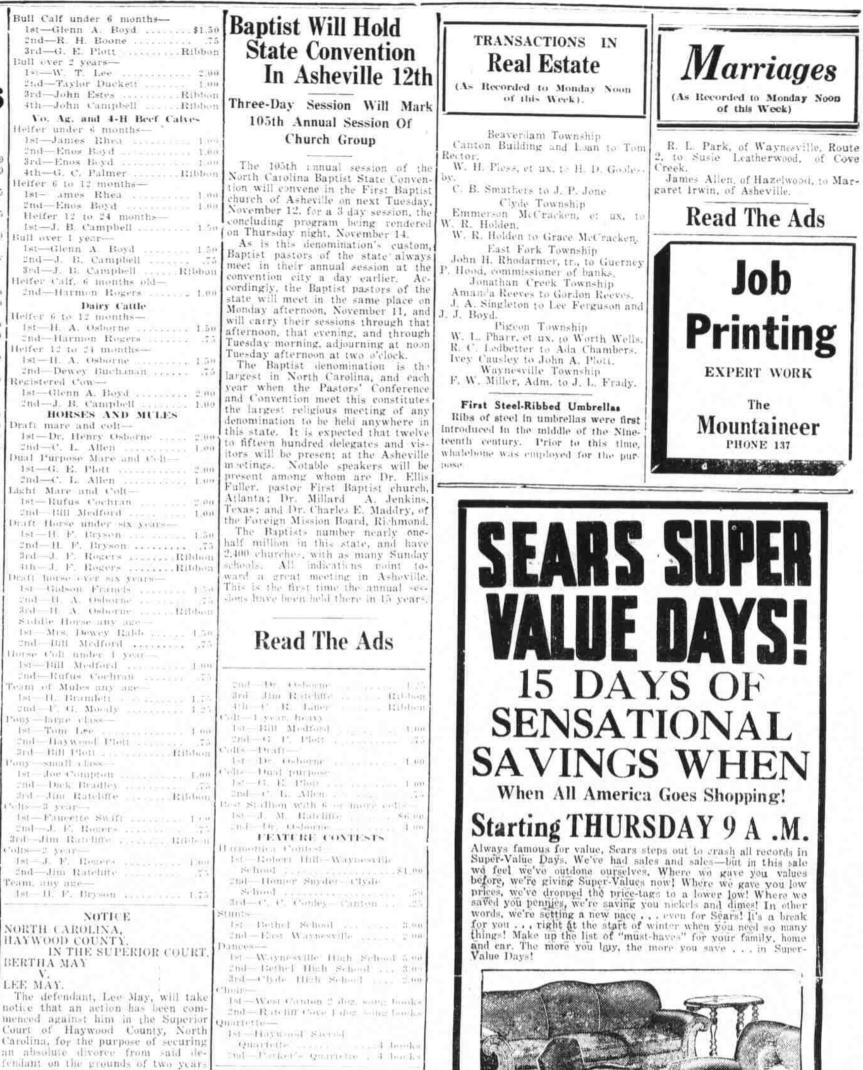
Registered ewe under 1 year-1st-A. C. Walker 2.00 2nd-A, C, Walker 1.00 Ram over 1 year any breed-1st-J. B. Campbell Ewe under 1 year any breed-.75 Best pen of three ewe lambs-1st-A. C. Walker Trophy Swine Sow over I year-1st-Taylor Duckett 2.00 2nd-Herman Kinsland 1.00 sow and litter-1st-Herman Kinsland 3.00 1st-Frank Leopard, Jr. 2.00 Boar Over 12 months-1st-Hubert E. Wells 2.00 4-H AND VO-AG. FAT CALVES alves under 8 months-Ist-Francis Boyd\$1.00 2nd-James Ray 1.00 3rd-John Rogers 1.00 alves over 8 months-1st—John Reno 1.00 2nd—John Reno 1.00 3rd—Jack Rogers 1.00 th-Joe Palmer 1.09 5th-James Ray 1.00 Pigs-1st-John Rogers-Duroc Jersey 1.00 2nd-Bill Laspard-Poland Chim 1.00 VO. JUDGING CONTEST -Livestock School Fines creek-Ist tiethel-2nd a communication 2.9 clyde-3rd Vo. JUDGING CONTEST-Seed 'lyde-und Thes Creek-3rd individuals-Seed Contest Ist-Joe Rathbone 1.00 ADMINISTRATOR'S NOTICE Having qualified as administrator of the estate of J.P. Inman, deceased,

his is to notify all persons having claims against the estate of the said J. P. Inman, to file them with the Clerk of the Superior Court of Haywood County, on or before the 31st day of October, 1936, or this notice will be pleaded in bar of their recovery.

Any person indebted to said estate will please make settlement at once.

This 31st day of October, 1935. T. BEN INMAN, Administrator of J. P. Inman, de-LEE MAY. rensed. No. 402-Oct. 31-Nov. 7-14-21-28-Dec. 5.

COMMISSIONER'S SALE



THE WAYNESVILLE MOUNTAINEER

full over I year-

Registered Cow-

2nd till Medford

any -large class-

'ouy-small class-

tells-3 year-

olis-2 year-

Team, any age-

BERTHA MAY

NORTH CAROLINA,

HAYWOOD COUNTY

Tom Lee .

Ist-

Lst.

B. Poteck, Deceased, -Oct. 24.31-Nov. 7-14-21-28 NORTH CAROLINA HAYWOOD COUNTY.

NOTICE OF SALE OF REAL ESTATE

NORTH CAROLINA, COUNTY OF HAYWOOD.

Under and by virtue of the power and authority contained in that certain deed of trust executed by J. H. Howell and wife, Pearl Howell, to The Raleigh Savings Bank and Trust Company, trustee, which said deed of trust is dated first of September, 1928, and recorded in Book Twenty, page 202, of the Haywood County Registry, default having been made in the payment of the indebtedness thereby secured and in the conditions therein secured, the undersigned sub-stituted trustee by instrument recorded in Book 34, page 380, Haywood County Registry, will on Tuesday, No-vember 26, 1935, at or about twelve o'clock noon, at the court house door at Waynesville, North Carolina, offer for sale to the highest bidder for cash the following described property:

All that certain piece, parcel or tract of land containing one hundred and sixty-seven (167) acres, more or less, situate, lying and being about ten miles in a northwest direction from the town of Waynesville, in Jonathan Creek Township, Haywood County, North Carolina, having such shapes, metes, courses and distances as will more fully appear by reference to a plat thereof made by J.W. Seaver, surveyor, on the 20th day of September, 1928, and attached to the abstract now on file with the Atlantic Joint Stock Land Bank of Raleigh, the same being bounded on the North by the land of J. S. Shelton, J. C. Cagle, and N. W. Carver; on the East by the lands of E. P. Cagle, D. J. Boyd, and J. S. Shelton; on the South by the lands of J. S. Shelton; on the West by the lands of J. S. Sheiton and A. Cagle, and being the identical tract of land in which a one-half (½) interest was conveyed by deed from R. W. Howell and wife, Fannie Queen Howell, of date May 12, 1928, said deed being fully recorded in Book 76, page 376, in office of Register of Deeds for Haywood County, North Carolina, being also the identical tract of land conveyed to E. H. Hewell by A. A. Moody and wife, L. M. Moody, by deed dated January 5, 1898, and recorded in book 10, at page 436, office of Register of Deeds of Haywood County, North Carolina, to which records reference is made for more complete description of same

Terms of sale cash and trustee will require deposit of 10% of the amount of the bid as evidence of good faith. This the 26th day of October, 1935. H. E. STACY, Sustituted Trustee

Sustituted Trustee. Robert Weinstein, Attorney, Ral-eigh, N. C.

Nv. 401-Oct. 31-Nov. 7-14-21.

IN THE SUPERIOR COURT. FEDERAL LAND BANK OF COL-UMBIA, VS

GROVER C. RUSSELL, G. B. BURNETT and wife, ELSIE BURNETT, and S. M. ROBIN-

SON, TRUSTEE. On Mounday, November 25, 1935, at cleven o'clock, A. M., at the Court House door in the town of Waynesville, Haywood County, North Carolina, the undersigned Commissioner of the Court will sell at public outcry, to the highest bidder for cash, the folowing described lands and premises:

All that certain piece, parcel or tract of land containing 94,40 acres, more of less, situate, lying and being about two miles from the town of Canton, N.C., in Beaverdam Township, County of Haywood, North Carolina, having such shapes, metes and distances as will more fully appear by reference to two plats thereof, made

by John C. Haynes, Surveyor, Febru-ary 4, 1922. Lot No. 1, the same being bounded on the North by the lands of Dortah Smathers; on the East by the lands of Jepha Smathers; on the South by the lands of G.C. Russell; on the West by the lands of M. J. Smathers.

Lot No. 2. The same bounded on the North by the lands of G.C. Russell; on the East by lands of Jepha thence S. 2° W. 99 poles to a sour Smathers and M. J. Smathers; on the

by decd dated August 1, 1919, and recorded in the office of the Register of Deeds for Hayfood County, in Book of Deeds for Haywood Coun-ty, in Book of Deeds 58, page 578.

This sale is made pursuant to, under and by virtue of the power of sale der and by virtue of the power of sale poles; N. Ferguson's corner; N. 1½ conferred upon me by an order and E. 81 poles to a stone corner; N. 1½ judgment of the Superior Court of Haywood County, bearing date of Detoher 21 1935 and rendored in the October 21, 1935, and rendered in the October 21, 1935, and rendered in the along the public road 58 poles to the above entitled action, wherein the un-BEGINNING, containing One Hundersigned was duly appointed Com-missioner of the Court to sell the acres, more or less, above described lands to satisfy the Being the same tract of land con-

by the above named plaintiff. The terms of this sale shall be cash. The successful bidder shall be re-

less said deposit is made the said premises will be sold again at two o'clock, P. M. on the same day, upon the same terms. quired to deposit \$100.00 to guaranthe same terms.

This 21st day of October, 1935. M. G. STAMEY, Commissioner of the Court. No, 399-Oct 31-Nov. 7-14-21.

eparation; and the said de TRUSTEE'S SALE OF REAL ESfendant will further take notice that

e is required to appear at the office of the Clerk of the Superior Court of Haywood County in the Courthouse in Waynesville on the 7th day of No vember, 1935, and answer or demur to the plaintiff's complaint or the plaintiff will apply to the Court for he relief demanded in said complaint.

This the 16th day of October, 1935 KATE WILLIAMSON, Asst. Clerk of the Superior Court, No. 394-Oct. 17-24 31-Nev. 7.

NOTICE OF TRUSTEE'S SALE On Monday, November 18, 1935, at cleven o'clock, A. M., at the court

touse door in Waynesville, Haywood County, North Carolina, the undersigned trustee will sell at public outry, to the highest bidder for cash. the following lands and premises, lying and being in Waynesville Town ship, Haywood County, North Carolina:

Lying and being on Richland or Brendle Creek, and commonly known as the W. H. Cole tract of land, the metes and bounds of which are as follows

BEGINNING on a stake on the Shook side of the State Road, and running S. 10° E. 3½ poles to a stake on a bank; thence S. 21° E. 5212 poles to a stone pile on branch; Smathers and M. J. Smathers; on the South by the lands of W.B. Henson; and on the West by the lands of Mrs. W. T. Pressley. This being the same tract of land heretofore conveyed to said J.H. Hen-derson, and Mary Y. Henderson, by deed dated August 1, 1919, and recorded in the office of the Reg. Wood below small chif; thence N. 88 E. 29 poles to three chestnuts on top of mountain; up the mountain S. 59° W. 8 poles; S. 50° W. 18 poles; S. 30° W. 10 poles; S. 24° W. 38 poles; S. 60° W. 10 poles; S. 24° W. 20 poles; S. 60° W. 10 poles; S. 38° W. 32 poles to top of pinnacle; thence down and recorded in the office of the Reg. wood below small cliff; thence N. 88' the mountain N. 30° W. 35 poles; N. 64° W. 19 poles; N. 55° W. 20 poles; N 45° W. 19 poles; N. 22° W. 26 poles to Brendle's sourwood corner; North 27


poles to Brendle's old corner; West 3

above described lands to satisfy the judgment rendered in this cause on the first note secured by deed of trust, taxes and insurance advanced by the above named plaintiff wood County, in Book 35, page 433. Sale made pursuant to power of sale contained in that certain deed of trust executed by C. A. Black and 262, Record of Deeds of Trust of show good faith.

Haywood Coanty. This 18th day of October, 1935. M. G. STAMEY,

Pursuant to the power and author. ity contained in a certain deed of grast dated the 23rd day of June, 1934, ex-ecuted by Hubert J. Liner and wife, DeBrady Liner, to Allen S. O'Neal Trustee, which deed of trust is duly registered in the office of the Register of Deeds of Haywood County, North


TATE



wit Lying and being in Waynesville Township, County of Haywood, State of North Carolina, and more particularly described and defined as follows BEGINNING on a stake in the Reeves line, said stake being in the center of branch, and runs with Reeves line South 86 deg, 5 min. East 1026 feet to a double oak; thence South 7 deg. 10 min. West 396 feet to a stone, Reeves corner; thence due South 252 feet to a stone; thence South 79 deg. 15 min. West 406½ feet to a stake; thence North 42 deg. 15 min. West 335 feet to a stake; thence North 45 deg. West 104 feet to a stake; thence North 22 deg, West 420 feet to a stake; thence North 55 deg. West 150 feet to the BEGIN-NING! containing 101/2 acres, more or less, and being the Northern portion of Lot No. 3 described in the Report of Commissioners in the partition of the lands of Hardy Liner, Sr., recorded in Minute Docket No. 6, page 338, in office of Clerk of Superior Court of Haywood County, and being the identical tract of land conveyed Registry. The purchaser at this sale will be

required to make a cash deposit of 5 per cent of the purchase price to

This the 11th day of October, 1935. T. C. ABERNETHY, Substituted Trustee. Morgan, Stamey & Ward, Attorneys No. 393-Oct 17-24-31-Nov. 7.





Buy your whole living-room . . . pay what the suite alone would usually cost. Seven quality pieces, harmoniously ensembled to give you a comfortable room designed for real living. Just look what you get:

| 1-2. Smart 2-pc. suite of home- | Walnut finished occasional table. |
|---|---|
| spun tapestry in rust or green. Richly carved. | 6. Magazine basket, two-pocket |
| | style. |

3. Occasional Rocker.

7. Ottoman in choice of covers.





Trustee. No. 396-Oct. 24-31-Nov. 7-14.