Konansville, N. C.

LEGAL OTICES

#### NOTICE OF SALE

Under and by virtue of the powand authority in me vested, under a judgment of the Clerk of Su-perior Court of Duplin County in a of their recovery. cial Proceeding entitled, "C. E. This February 20, 1943. Stephens, Administrator, vs. Nora Lee Dann Jones, et al", I will sell to the highest bidder for cash at the courthouse door in Kenansville, dith Carolina, on Monday, April 4-1-6t. L. A. B. 19th, 1943, the following described tract of land:

Lying and being in Glisson Township, Duplin County, Beginning at a pine and runs thence S. 4 W. 60 poles to a pine and stake; thence W. 20 poles to a pine on the south side of the branch; thence N. 25 W. 40 poles to a pine; thence N. 12 E. 55 poles to a post oak; thence S. about 59 E. 39 poles to the beginning, containing 15 3-4 acres, more or less.

Advertised this the 16th day of March, 1943.

John A. Gavin, Commissioner. Gavin and Gavin, Attorneys. 4-8-4t. G. & G.

#### NOTICE OF SALE

Under and by virtue of the power of sale contained in that certain Mortgage deed executed on the 14th day of September, 1940, by Clemmons Brown and wife, Mable A. Brown, to Laura Varker, recorded in the Duplin County Registry, Book 402, page 351, default having been made in the payment

cash, at the courthouse door in Duplin County, on the 19th day of signed will sell to the highest bid-April, 1943, at the hour of twelve der for cash at the courthouse door o'clock noon, all the following de- in Duplin County, on the 5 day of scribed real estate:

A certain piece or tract of land following tract of land in Duplin lying and being in Island Creek County, Faison Township, North Township, Duplin County, State of Carolina described in the judgment North Carolina, and described as follows:

Beginning at a stake at the crook of a ditch at the run of Mile being the same land described in Branch, J. H. Rouse's comer and two deeds, one deed to Bradley runs thence as his line N. 50 W. 135 feet to a stake; thence N. 39 of Duplin County, Book 235, page 1-2 E. 410 feet to a stake in a 355, and the other from Adelle ditch in P. W. Blanton's line; Faison to Bradley Jackson, Book thence as his line S. 49 1-2 E. 483 154, page 172, Duplin County Refeet to a stake at a ditch in J. H. gistry, to which reference is had, Rouse's line; thence as the ditch and being the same land described and Rouse's line S. 80 W. 532 and listed for Taxation by Bradley feet to the beginning, containing Jackson Heirs in Faison Township, 2 9-10 acres, more or less, and ontaining 3 acres. being the same land deeded to This 2 day of March, 1943. I. N. Henderson, Commissioner. party of the first part by party of the second part, and this mortgage 3-25-4t. D. Co.

and the notes secured he.eby are given as part of the purchase price of land herein described." Advertised this the 18th day of

April, 1943.

A. B. Lanier, Assignee. Gavin & Gavin, Attorneys. 4-8-41 G. & G.

Having this day qualified before ville Township, No.th Carolina, dethe Clerk of the Superior Court of scribed in the judgment in said ac-Duplin County as administrator of tion, as follows: the estate of Susie F. Fonville, this is to notify all persons indebted to said estate to make immediate payment. All persons holding liamson, containing 1 acre. claims against said estate will present them to the undersigned, on or before March 18th, 1944, being one year from the date of the first publication of this notice or this notice will be plead in bar of their This 20th day of February, 1943. Branch Banking and Trust Co Warsaw, N. C. Administrator.

will present them to the under-signed, on or before February 25th, 1944, being 1 year from the date of the first publication of this notice. 3-25-4t. D. Co.

L. I. Mercer, D. L. Mercer,

Administrators. Pink Hill, N. C.

NOTICE OF SALE

By Judgment of the Superior Court, Duplin County, in civil action of Duplin County against Mrs. Willie Batson and others, the un-dersigned will sell to the highest bidder for cash at the courthouse door in Duplin County, on the 5 day of April, 1943, at 12 o'clock, noon, the following tract of land in Duplin County, Faison Township, North Carolina, described in the udgment in said action as follows: Being the same land described in 3-25-4t. D. Co. a deed from Thomas Turner to Annie Belle Turner, recorded in Duplin County Registry, Book 307, page 463, to which reference is

had, and being the same land listed for taxation by Mrs. Willie Batson, containing 1 lot. This 2 day of March, 1943. 1. N. Henderson, Commissioner.

## NOTICE OF SALE

of the notes thereby secured, the undersigned will offer for sale and will sell to the highest bidder for tion of Duplin County against Bilin said action as follows: Being the same land described in a deed from Stella E. Williams, lie Jackson and others, the underecorded in Book 190, page 155, and described in a deed from Vir-gil Hill to Faison Hill, Book 180, page 288, and described in a deed April, 1943, at 12 o'clock noon, the

Faison Hill, containing 3 lots. in said action, as follows: This 2 day of March, 1943.

3-25-4t. D. Co.

Situate near Faison, N. G., and Jackson from Board of Education

NOTICE OF SALE

By Judgment of the Superior Court, Duplin County, in civil ac-

Laura Varker, Mortagagee, tion of Duplin County against J. W. Blanchard, Assignee, Richard C. Williamson and others, the undersigned will sell to the ows: highest bidder for cash at the

Book 299, page 71, Duplin County Registry, bounded and described as follows: This 2 day of March, 1943. I. N. Henderson, Commiss

Tract of land in Duplin County, North Carolina, and in the Town 1 Magnolia, adjoining the lands of F. D. Scott and others, and

bounded as follows: Beginning at By Judgment of the Superior

The Duplin Times

NOTICE OF SALE

NOTICE OF SALE

By Judgment of the Superior ourt, Duplin County, in civil ac-tion of Duplin County against M. A. Brown and others, the under-signed will sell to the highest bid-der for cash at the courthouse door in Duplin County on the 5 day of April, 1943, at 12 o'clock, noon, the following tract of land in Dup-in County, Limestone Township, North Carolina, described in the judgment in said action as follows: the same land as that listed for scribed in Report of Committee as recorded in Public Registry, Book 57, page 269, Duplin County, to By Judgment of the Superior attention of Duplin County, to By Judgment of the Superior South 74 1-2 East 89 1-2 feet to a stake on the Western edge of the South 74 1-2 East 89 1-2 feet to a stake on the Western edge of the South 74 1-2 East 89 1-2 feet to a stake on the Western edge of the South 74 1-2 East 89 1-2 feet to a stake on the Western edge of the South 74 1-2 East 89 1-2 feet to a stake on the Western edge of the South 74 1-2 East 89 1-2 feet to a stake on the Western edge of the South 74 1-2 East 89 1-2 feet to a stake on the Western edge of the South 74 1-2 East 89 1-2 feet to a stake on the Western edge of the South 74 1-2 East 89 1-2 feet to a stake on the Western edge of the South 74 1-2 East 89 1-2 feet to a stake on the Western edge of the South 74 1-2 East 89 1-2 feet to a stake on the Western edge of the South 74 1-2 East 89 1-2 feet to a stake on the Western edge of the South 74 1-2 East 89 1-2 feet to a stake on the Western edge of the South 74 1-2 East 89 1-2 feet to a stake on the Western edge of the South 74 1-2 East 89 1-2 feet to a stake on the Western edge of the South 74 1-2 East 89 1-2 feet to a South 74 1-2 East 89 1-2 feet to a South 74 1-2 East 89 1-2 feet to a South 74 1-2 East 89 1-2 feet to a South 74 1-2 East 89 1-2 feet to a South 74 1-2 East 89 1-2 feet to a South 74 1-2 East 89 1-2 feet to a South 74 1-2 East 89 1-2 feet to a South 74 1-2 East 89 1-2 feet to a South 74 1-2 East 89 1-2 feet 57, page 269, Duplin County, to which reference is had. stake on the Western edge of the stake on the Western edge of the guired to deposit ten per cent of said right of way thence along the his bid on the date of the sale. edge of the said right of way Dated this South 15 1-2 East 71 1-2 feet to March, 1943. This 2 day of March, 1943. I. N. Henderson, Commissioner

he beginning, containing 1-8 of an acre, more or less.

4th: Beginning at an elm on Del-ray road, running N. 195 feet to ditch; thence W. 135 feet to a

By Judgment of the Superior Court, Duplin County, in civil acvaluat tree; thence S. 195 feet to tion of Duplin County against Faison H. Hill and others, the under-igned will sell to the highest bidder for cash at the courthouse door a Duplin County, on the 5 day of ..... to ...... recorded in April, 1943, at 12 o'clock noon, the Duplin County, Registry, Book 32, ollowing tract of land in Duplin page 389.

Carolina, described in the judgment Caroll and Railroad Street running West 120 feet to a corner; thence E. 120 feet to Railroad Duplin County, Book 91, page 168. page 288, and described in a deed from Mary J. Hill to Faison Hill, Book 176, page 465, and being the same land listed for faxation by Mathis, J. S. Sutton estate, facing Carlton's Chapel Road. And the homestead of the deceased, con-I. N. Henderson, Commissioner. taining three tracts described in Book 411, page 1, public registry of Duplin County.

7th: Described in a deed from Henrietta G. Mathis to F. D. Scott and wife, Jenny Scott, dated June 12, 1912, recorded in Book 149, page 217.

The above lots or parcels of land entitled, "C. E. Stephens, Admin- will be offered for sale separately strator, vs. G. C. Scott ,et al" on and then in bulk as provided in the

Advertised this the 2nd day of March, 1943. John A. Gavin, Commissioner

Gavin and Gavin, Attorneys.

### NOTICE OF RE-SALE

Under and by virtue of the au-Sale, of the Superior Court of Dup-

courthouse door in Duplin County, bed in a deed from J. A. Mathis ings , entitled, "J. C. Turner, Ada on the 5 day of April, 1943, at 12 and wife to F. D. Scott, dated ministrator, of the Estate of Fide-NOTICE OF ADMINISTRATION o'clock neon, the following tract July 15, 1903, recorded in Book lia L. Turner, vs. J. W. Sheffield et al., the said Commissi ner will re-sell at public auction to the lows: 1st: (The one on which the said highest bidder for cash on Mon-.D. Scott is now merchandiz- day, March 29th, 1943, at twelve ing. Beginning at a stake 65 feet o'clock noon, at the courthouse from the center of the W. & W. railroad track and north edge of Carroll Street running with the ailroad line North 15 1-2 West South 74 1-2 West 89 1-2 feet to a stake: thence South 74 1-2 West 89 1-2 feet to a in the public road, leading from take. stake; thence South 15 1-2 East Hallsville to Chinquapin, on James 71 1-2 feet to a stake on the north E. Judge's line, near the corner of edge of Carroll Street; thence with his field, and runs with Judge's said street North 74 1-2 East 89 line S. 48 E. 73 poles to a pine 1-2 feet to the beginning, contain-ng 1-8 of an acre, more or less. ield's now John W. Hall's corner 2nd: Adjoining the above descrithence S. 39 W. 96 poles to a 2nd: Adjoining the above descri-bed lot: Beginning at a stake on stake in the edge of the cart path; he North edge of Carroll Street, the 4 corner of Lot No. 1 running with said street South 74 1-2 West 89 1-2 feet to a stake! known as the old Wilson corner; thence with said old Wilson line North 15 1-2 West 144 1-2 feet to a stake; thence North 74 1-2 East 89 1-2 get to a stake ; thence South 15 1-2 get to a stake ; thence South 15 1-2 feet to a stake; to the beginning, containing feet to a stake; to the beginning, containing by estimation 70 acres, more or ess.

M. F. ALLEN JR. **General** Insurance **KENANSVIL LE, N. C.** KENANSVILLE'S ONLY INSURANCE AGENCY

tha Southerland, Jewel Ann She perd, Thelma Jones, Annie Ras Raynor.

6th Grade: Carmen Turner, Minnie Lee Arnette, Ramona Herring, Naomi Howard, Emma Jean Smith, Eva Edna Grady, E. T. Kornegay, Bernard Kornegay, Ardeth Smith, Joyce Smith.

Byrd.

liama

Whitfield.

Fork.

week.

days.

afternoon.

day night.

Lou Simpson

Mrs.

11th Grade: Mary Anna Grady,

Virginia Kornegay, Alene Outlaw, Annie Dora Wallace.

**Gander's Fork News** 

(Intended for last week)

spent the past week end with Mr.

and Mrs. Ervin Lanier of Gander's

Mrs. Audry B. Gooding spent a few days with Mrs. Thigpen's

Miss Doris Killingsworth and

Miss Aileen Williams were the guests of Miss Joyce Whaley Sun-

day night. We are very sorry that Miss

Winnie Reece Grey has been sick

and unable to be out for several

Mr. Ralph Jones was the guest

The regular church services

Miss Geraldine Quinn of Raleigh

visited her parents, Mr. and M.s.

Marion Quinn the past week end.

James Batts made a business trip

to Kenansville Saturday after-

Alwood H. Thigpen and J. L.

Mr. Robert Allen Andrews was

the week end guest of Miss Betty

Mr. and Mrs. Alton Lanier at-

tended the funeral of Mr. Fran-cis Brinson Sunday afternoon.

Williams who are in service are

oming home next week.

Mrs. Ervin Lanier and Mrs.

were held at Bethany Chapel Sun-

of Mrs. Romans Thigpen Sunday

Mr. and Mrs. James Battle

Woodrow Thigpen and

Dated this the 12th day of

R. D. Johnson, Com -25-2t. R. D. J.

# NOTICE OF BALL

Under and by virtue of the powe Delway Road; thence said road to and authority in me vested under a he beginning, containing 1-3 of an judgment of the Superior Court of acre, and described in a deed from Duplin County rendered at the March Term, 1943, in a civil ac-tion entitled, "A. H. Carter, Ad-ministrator of I. L. Benton, vs. Roberta S. Benton, I. L. Benton, Jr., and W. S. Benton, et al", I will sell to the highest bidder for cash at the courthouse door in Street; thence S. 70 feet to the Duplin County on the 12th day of beginning, and being described in a April, 1943, at the hour of 12 o'deed from ...... to ..... re- lock noon, all pine timber that corded in the Public Registry of will measure ten inches in diameer across the stump, twelve in-hes above the ground at the time f cutting, on the following decribed tracts of land, the same being situate in Limestone Township, Duplin County, and being more fully described as follows: Being those two tracts of land as will appear in that certain deed dated 16th day of December, 1935, and signed by Hines Brothers Lumber Company to John Stiles and wife, which will appear in Book 385, at page 99, Duplin County Re-gistry, to which reference is made

for a more perfect description, that first containing 51 acres, more or less, and the second tract containing 28.21 acres, more or less, to-gether with all the rights and privileges therein set out, and describ. ed. The time for cutting and re-

moving said timber will expire on he 14th day of April, 1944. The terms of sale are cash. Advertised this the 10th day of

March, 1943. John A. Gavin, Commissioner. Savin and Gavin, Attorneys.

-1-4t. G. & G.

# **B. F. Grady Honor**

Miss Jessie Brown Lanier was the guest of Miss Winnie Reece Guy Sunday afternoon. **Roll for 6th Month** 

7th Grade: Howard Bazemore Elizabeth Ann Kornegay, Vera Ro-gers, Gus Ulrich, William O'Quinn, Margaret Smith, Elsie Margaret 8th Grde: Thomas Edgerton, Isabelle Goodson, Evelyn Kornegay, Alice Rogers, Mittie Ruth Wallace.

Friday March 26, 1943

7/v Debun

BY JOHN HARVEY FURBAY PH.D

O.

CITY-B

pernops it is better to live in the country without fame, than in he 9th Grade: Frances Daniels, city with it! Mary Ellis Smith, Margaret Wil-

day afternoon with Miss Letha Fu-10th Grade: Callie Mae Vernon, Myra Jo Maxwell, Mary Evelyn tral.

> Mr. Seth Turner was a guest of Miss Geraldine Futral Sunday night.

> Mr. and Mrs. Eddle Thigpen spent Sunday with Mr. Jonas Taylor.

> Miss Zoodie and Zodie Quinn spent Sunday afternoon with Miss Geraldine Futral.

Mr. Earl Shivers was guest of Miss Rosa Brown Sunday night. Mr. Sam Turner was guest of Miss O. V. Rhodes Sunday afternoon

father in Wilmington the past Mr. and Mrs. W. A. Thigpen spent Sunday afternoon with Mr. and Mrs. F. D. Hall.

Mr. and Mrs. John Turner spent Sat. night with Mr. and Mrs. Z. B. Turner.

Mr. and Mrs. Jessie Thigpen spent Saturday night with Mr. and

Mrs. J. R. Thigpen. Mr. and Mrs. Murrell Thigpen spent Sunday evening with Mr. and Mrs. R. G. Futral.

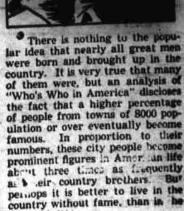
Miss Gladys Futral spent Sat. . night with Miss Christine Futral. Mr. and Mrs. George Scott of

Jacksonville, N. C., spent Sunday afternoon with Mr. and Mrs. William Gurley.

Mr. Robert Thigpen spent Sat. night with Mr. and Mrs. John Thigpen,

Mr. Jimmie Baysden of near Richlands was a guest of Mise Christine Futral Sunday night, 4 Mr. C. R. Quinn was a guest of Miss Gladys Futral Snnday night.

READ TIMES CLASSIFIED



ADS

on the day of his death in and to the following tracts or parcels of

County, in the Town of Magnolia, thority vested in the undersigned and bounded and described as fol- Commissioner, by an Order of Re-

NOTICE OF SALE Under and by virtue of the power and authority in me vested, under and by virtue of an order of

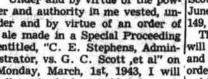
-25-4t. D. Co.

Monday, March, 1st, 1943, I will order of sale. sell to the highest bidder for cash at the courthouse door in Kenansville North Carolina, on Monday,

April 5th, 1943, at the hour of 12 o'elock, noon, all the right, title 3-25-4t. G. & G. and interest that F. D. Scott had

land lying and being in Duplin

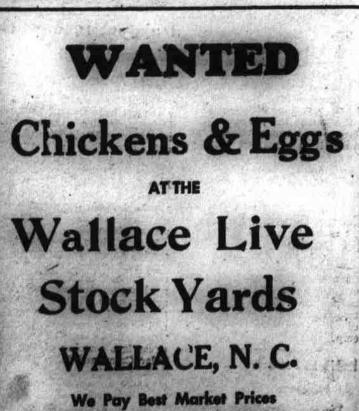
Being lots No. 1, 3, and 5 descri- llin County, in the Special Proceed-



4-22-6t. B. B.

## NOTICE

ndebted to said estate to make im-Mrs. Garland Evans for taxation diate payment. All persons and situate about three miles north iding claims against said estate of Chinquapin, N. C., containing



30c A Dozon for Eggs this Week

of land in Duplin County, Kenan- 91, pa

Being the same land listed for axation in Kenansville Township, Duplin County, by Richard C. Wil-This 2 day of March, 1943.

I. N. Henderson, Commissioner 25-4t. D. Co.

NOTICE OF SALE

By Judgment of the Superior Court, Duplin County ,in civil action of Duplin County against Mrs. Garland Evans and others, the undersigned will sell to the highest bidder for cash at the courthouse door in Duplin County, on the 5 day of April, 1943, at 12 o'clock, noon, the following tract of land

Having this day qualified before in Duplin County, Limestone the Clerk of the Superior Court of Township, North Carolina, describ-Duplin County as administrators ed in the judgment in said action of the estate of C. L. Mercer, de-as follows:

East 144 feet to the beginning; cont taining 1-4 of an acre, more or Second Tract: Beginning at the

ess. 3rd: Beginning at a stake on the Railroad line 143 feet from the be-ginning corner of Lot No. 1 and runs with the said Railroad line North 15 1.2 West 71 1.2 feet to North 15 1.2 West 71 1.2 feet to thence with said J. W. Sheffield's North 15 1-2 West 71 1-2 feet to line and the landing road, East North 15 1-2 West 71 1-2 feet to a stake; thence South 74 1-2 West 89 1-2 feet to a stake; thence South 15 1-2 East 71 1-2 feet to a stake; the 3rd corner of the above 2nd lot; thence North 74 1-2 East 89 1-2 feet to the beginning, con-taining 1-8 of an acre. (These coin Sheffield land and the Judge three lots are designated in the land, now the corner of the lands plot as lots No. 1, 5 and 3 res of J. H. Judge, Jr., thence with spectively which by reference to the line of the Judge land to the lot will show). EXCEPT: A portion of the above three lots described in a deed form North East River S. D. Scott to James J. Bowden, to the beginning, containing 200 dated July 3, 1919, recorded in acres more or less, and heing the

# HUCKLEBERRY FINN



(Intended for last week)


'(Intended for last week) Ist Grade: Mary Louise Waters, Mary E. Summerlin, Shelby J. Southerland, Lillie Smith, Margar-et Jones, Charles Williams, James R. Grady, Kenny Ray Bell, Tom-mie Hill, Oscar Sutton, Donald Wallace, Helen Bazemore, Peggy Jean Grady, Margie Williams. 2nd Grade: Robert Outlew, J. W. Waters, Eloise Dail, Katy Mil-ler, Ruby Mae Rowell, Korye Sand.

ler, Ruby Mae Bowell, Joyce Sand-lin, Shirley Ann Smith, Audrey Walker, Viola Wilkins, Arbutus

Walker, Viola Wilking, Arbutus Williams, Ernest Grady, Ida Rouse Fordham, Everleene Davis, Joyce Oates, Mildred Ray Smith. Srd Grade: Thelms Sullivan, Joyce E. Outlaw, Mary Ans Sulli-van, Grace McCullen, Mildred Kor-negay, Nell Smith, Edith Marie Smith, Marcia Scott, Jöyce Marle Outlaw, Clara Sue Daniels, Betty Jane Casper.

Jane Casper. 4th Grade: Doris Whaley, Doroath Grade: Doris Whaley, Doro-thy Mae Raynor, Bessie Mae Out-law, Emily Davis, Leona Bryant, Kenneth Waters, Bill Zack Wil-liams, Gilbert Smith, Bobby Quinn, Keith Oates, Ruth Teachey, Lena Southerland, Joyce Maxwell, Ila Marie Kornegay, Robert Smith, Jean Herring, Beatrice Sandlin, Anice Kelly.

Anice Kelly. 5th Grade: Estelle Waller, Mar-



71 Let

# Acid Indigestion **Potter's Hill News** (Intended for last week) Mr. and Mrs. B. M. Hall spent Sunday with Mr. and Mrs. M. T.

iffy or double you o us. 25c at all d Miss Bonnie Mae Hill spent Sun-



Worth try





ist such sympt