

32 West 198 feet to a stake; thence

North 10 East 148 feet to a stake;

thence North 15-1/2 West 260 feet

to a stake ;thence north 5-34 West

132 feet to a stake: thence North

54 West 90 feet to an oak; thence

South 8 East 90 feet to an oak on

the run of Big Branch; thence as

the run of Big Branch to the run of

Muddy Creek; thence down the run

of Muddy Creek to the beginning

point, containing 65 acres, more or

lands, or can be sold with the land

A 10 per cent deposit will be re-

whichever is greater.

NOTICE OF ADMINISTRATION | run of Muddy Creek, and runs

thence South 1-45 East 1085 feet Having this day qualified as Adcrossing Chinquapin Road to a ministratrix of the Estate of W. D. stake located just South of the Chinquapin Road; thence South Rouse, deceased, this is to notify all persons having claims against 86-15 East 538 feet to a stake near the said estate to present them to the undersigned duly verified on or before the 2nd day of December, 1950, or this Notice will be plead in bar of their recovery. All persons indebted to said estate will please make immediate payment.


This November 25, 1949. Sallie Keziah Rouse Administratrix. Warsaw, N. C. 1-6-6t. RDJ

NOTICE OF SALE

North Carolina, Duplin County.

Under and by virtue of an order of the Superior Court of Duplin County, made in the Special proceeding entitled, "David Fountain, Administrator, of the estate of Luther B. Hunter, deceased, vs Ammie Evans Sandlin et als," and being S. P. No. 2342, duly filed in the Office of Superior Court of Duplin County, the undersigned Commissioner will offer for sale on the 2nd day of January, 1950, at 12:00 Noon, at the Court House door in Kenansville, North Carolina, to the highest bidder for cash, all that certain tract of land, timber and land to be sold separately or together, whichever brings greater, and being all that certain tract or

parcel of land situated in Duplin County, State of North Carolina, and being described as follows: **BEGINNING** at a stake on the quired of the successful bidder, as



less.

Kenansville's Only Insurance Agency

N. C. CONSOLIDATED HIDE CO., INC. **Foot of Waynesborough Avenue** 



## **Praying** into Tomorrow

Lesson for January 1, 1950

FOR THE BENEFIT of those who may not be familiar with this column, and perhaps of some who are, a little explanation may be helpful. This column is not expected to take the place of Bible study, nor to be a substitute for the quarterlies and other helps which are furnished by

the various denominations. All this column can do is to offer some thoughts which the lesson Scripture has suggested to

this Dr. Foreman the writer. Bear Pond Branch; thence South Reading column will not make a Bible stu-137 feet; thence South 33 East 119 dent out of you; only the direct feet: thence South 14-1/2 West as ditch and the line of V. Maready study of the Scriptures can do that. 470 feet; thence South 34 East 77 Forty denominations cooperate in this feature. If it helps the reader, feet; thence as ditch South 24 we shall all be glad. East 500 feet; thence South 28 East

Limitations of space keep this 440 feet to a stake on back line; from pretending to be anything thence as back line North 87 East like a complete analysis of the les-825 feet to a stake; thence North 6 son. For those are not at all fa-West as the line of J. R. Southermiliar with the Bible, it is hoped land 1000 feet to an iron stake; that this column may arouse in thence North 56-1/2 West 264 feet terest so that the reader will go and see for himself what the Bible to a stake; thence North 67 West 165 feet to a stake; thence North says.

What are Sunday school lessons for? In the words of the 77-year-old International Sunday School Lesson committee, the "ultimate end sought is the acceptance of the Bible as the very Word of God." Practicalthis means Bible study ly, which "will help growing persons (you have not stopped growing, we hope?) increasingly to know its content and to understand its message in the light of their own experiences and relationships."

The timber situated on said lands The writer of these lines shares that will cut and measure 10 inches in this purpose and this hope, and across the stump 12 inches above, wishes you a Happy New Year! the ground, with usual privileges of ingress and egress, with the right to remove same within two years The Early Church

## can be sold separately from the **Faced Its World**

FEW PERSONS in their right minds would want to go back down into their babyhood, yet the first years, indeed the first months, of any one's life are immensely important.

So it is with the Christain church, Few sensible people would want to return to the days of the church's infancy in the first few months and years after Christ's 'resurrection. And yet that was a vital era. For the Sundays between now and Easter we shall be looking at the early Christain church.

Very early, that is; so early that the name "Christian" was quite new, and even the word was not often used. 'church' We shall find that as those untried Christians faced their world, they met with many problems similar to those with which the church of today has to grapple.

OF A "THREE-LEGGED" FORM SUCH AS THE LETTER E. THE YOUNGSTERS EXTEND THEIR ARMS TO INDICATE WHICH DIRECTION THE "LEGS" POINT. A WIDE FIELD OF VISION HELPS A DRIVER AVOID ACCIDENTS, PARTICULARLY RIGHT-ANGLE COLLISIONS. SPECIAL TESTS SHOW HOW FAR ONE SEES TO EITHER SIDE WHILE LOOKING STRAIGHT AHEAD. line of Lot No. 4, North 8-1/2 East NOTICE OF SALE 990 feet to a stake North of the Ke-UNDER AND BY VIRTUE of an nansville public road in --- iine; order of the Superior Court of Du- thence --- line North 52 East 164-12 feet to a stake, Mary S. Lunceplin County, made in the special proceedings entitled: "In the Mat- ford's corner to Lot No. 6; thence ter of L. W. Newton, et als", and Lunceford's line of Lot No. 6 South being Special Proceeding No. 235?, 8-12 West 1066 feet, to the beginof the office of the Clerk of Sup- ning, containing 2-1/2 acres, being erior Court of Duplin County, the Lot No. 5 in the division, conveyed undersigned Commissioner will on to Paul S. Newton, (Sr) by Chas. J. the 7th day of January, 1950, at Newton and others by deed dated 10:30 A. M., on the premises near April 15, 1930 and recorded in Book the Town of Reschille, N. C., offer 337, page 342, Registry of Dupin for sale to the highest bidder for County, North Carolina. See Book cash, all those certain tracts or par- 424, page 527; Book 424, page 452. cels of land lying and being in FOURTH TRACT: BEGINNING at a stake at the Northern line of **Rosehill Township**, Duplin County, State of North Carolina, and being the public road which is an extension of Main Street Eastwardly, and described as follows: running thence as said Northern FIRST TRACT: BEGINNING al line of said road nearly South 76-1/2 a stake on the North edge of Ridge West 88 2-3 feet to a ditch, R. 7 Street at a ditch, J. D. Teachey's Teachey's corner; thence R. T. Tealine, and running thence with the chey's line North 73 West 37 feet North edge, of Ridge Street 5-1/2 to a stake, Myrtle L. Crawford's poles to the West edge of Walnut corner: thence Crawford's line Street; thence with the West edge North 8-15 East 814 feet to a stake. of Walnut St. about N. 14-12 West North of the Kenansville road in 300 feet to the edge of an unnamed street; thence with the South edge 52 East 171-12 feet to Chas J. Newof said unnamed street, about South ton's corner to Lot No. 4 in this 75-34 West 2 poles and 14 links to division; thence as Chas. J. New-

THE DUPLIN TIMES

AMERICAN SCHOOL CHILDREN

WITH VERY FAULTY VISION ARE

BEING TRAINED FOR NORMAL

BETTER VISION INSTITUTE.

EXTRA-LARGE TEXTBOOK TYPE,

THICK CHALK, AND CAREFULLY

SELECTED LIGHTING HELP TO

PREVENT EYESTRAIN.

LIVES, ACCORDING TO THE

401

eed

Seeing is Believing

The SEA HORSE,

THAT STRANGE LITTLE

FISH WITH A HEAD

LIKE A TINY HORSE,

CAN SEE BOTH FORWARD

AND BACKWARD AT

THE SAME TIME, DUE

TO THE PLACEMENT

OF ITS MOVABLE

EYES.

THE VISION OF

YOUNG CHILDREN

CAN BE TESTED BY MEANS

heare

a ditch on J. D. Teachey's line: ton's line of Lot No. 4. South 8-3/2 thence with the J. D. Teachey line West 882 feet to the beginning and said ditch to the beginning, be- which is Chas. J. Newton's Southing the land conveyed to A. L. western corner, containing Floyd by Charles Teachey, Sr. and Mattie Teachey, his wife, by deed recorded in Book 435, page 177, The foregoing described property Registry of Duplin County. And further being the same

ands as recorded in Book 440, page 71, of the Duplin County Registry SECOND TRACT: BEGINNING Newton and others to Dougald Newat a stake at the western line of the ton. See Book 423, page 497. A. C. L. right of way, Marvin Dick-

son's northeastern corner, formerly FIFTH TRACT: BEGINNING at

Myrile L Cristord and her at law and the only living child of Myrile L. Crawford. See Book 433, page J. Newton ditch with the Street ditch on the southern side of Mam Street extended beyond the town

SIXTH TRACT: BEGINNING at a stake in a ditch, in Alma Herring's line, at the Northern line of the Public road forming the extension of Main Street, Eastwardly, and running thence as the Northern line of said public road, nearly South 76-1/2 West 128 1-3 feet to a stake, Paul S. Newton's corner la this division, Lot No. 5; thence as P. S. Newton's line of Lot No. 5, North 8-1/2 East 1066-1/2 feet to a feet to a stake at the intersection of stake on the Northern side of the another ditch, Newton's line; thence line; Newton's line and the last mention-Kenansville road in . line, North 52 thence East 144 feet to a stake in a ditch, Alma Herring's corner, thence Alma Herring's line along the ditch. about South 8-1/2 West 1120 feet to lands as described in Book 295, the beginning, containing 2 19-20 page 392, of the Duplin County acres, more or less; being Lot No.

6, in this tract in this division. See Book 385, page 488, subject to a lease for a small tract of land leased line, 140-12 feet South 73 East from to State of North Carolina for fire M. W. Jerome's southeastern cortower. ner, Myrtle L. Crawford's southwes-

SEVENTH TRACT: BEGINNING at a stake in a ditch at the Southern line of the public road forming the extension Eastwardly of Main Street, John Newton's Northeastern corner to a previously owned tract and running thence along the ditch and Southern line of said road nearly North 76-1/2 East 485-1/2 feet to a stake in the intersection of another ditch J. A. Teachey corner: thence Teachey's line along said ditch about South 13 West 626 feet to another ditch; thence as other ditch North 79 West 629 feet to a stake in another ditch, John Newton's corner; thence as the other ditch and Newton's line North 1 East 370-1/2 feet to the beginning,

containing 5 8-100 acres be the same more or less, and further being the FIRST TRACT as described in Book 336? page 339, of the Du-

will be sold on the premises, near plin County Registry. the Town of Rose Hill, EIGHTH TRACT: BEGINNING at a stake in same road ditch and Advertised this 5th day of Decline as FIRST TRACT, but at John ember, 1949. Newton's Northwestern corner to

H. E. Phillips, Commissioner his home tract and running thence 1-6-4t. HEP with John Newton's line and the

## as other ditch North 72 West 422 feet to a stake at the Southern line **County of Duplin.**

County Registry.

of the same public road; thence along the said Southern line of said road about North 76-1/2 East 445 feet to the beginning, containing 1 1-10 acres, be the same more or less. And further being the SECOND TRACT as recorded in Book 336, page 339, of the Duplin

County Registry. NINTH TRACT: BEGINNING at a stake at the Northern line of t'e Public road used as extension of Main Street Eastwardly, Paul S. Newton's Southwestern corner, Lot No. 5 in this division, and running thence as the Northern line of said Line Public road about South 76-12 West 126 feet to a stake corner to Lot No. 3, Dougald Newton's corner; thence Dougald Newton's line of Lot No. 3 North 8-1/2 East 882 feet to a stake North of the Kenansville road; thence line North 52 East 173 feet to a stake Paul S. Newton's coracres, more or less, and being Lo ner to Lot No. 5; thence Paul S. No. 3, in this tract of this division Newton's line South 8-12 West 990 feet to the beginning, containing theing conveyed by deed which is 2 11-20 acres, more or less; being recorded in Book 336, page 349, of the lands deeded by Mary S. Luncethe Duplin County Registry The ford and others to Chas. J. Newton said deed being made by Chas, J. which deed is recorded in the Registry of Duplin County, N. C., in Book 336, page 351, and further being the same land as recorded in

ditch South 8-1/2 West 227-1/2 feet NOTICE to a stake in another ditch; thence State of North Carolina, The undersigned, having qualified as administrator of the estate of George N. Futrell, deceased,

limits of Rose Hill and running

thence as the Southern line ditch

of Main Street extended about

North 75-1/2 East 317-1/2 feet to the

intersection of another ditch:

thence as the other ditch South 3-

1/2 East 372 feet to the intersection

of another ditch, Geo, Newkirk's

corner; thence with the Geo, New-

kirk line ditch North 81 West 357

ed ditch North 8-1/2 East 227-1/2

feet to the beginning.containing

2-1/4 acres, be the same, more or

less. And further being the same

ELEVENTH TRACT: BEGIN-

NING at a stake in R. T. Teachey's

tern corner to Lot No. 2 in this'

division and running thence with

R. T. Teachey's line North 73 West

140-1/2 feet to a stake, M. W. Jer-

ome's corner; thence Jerome's and

others line crossing the Kenansville

-Rose Hill old public road North

8-12 East 587 feet to a stake north

of said Kenansville road; thence

North 73 East 152-34 feet to a stake,

Myrtle L. Crawford's Lot No. 2, in.

this division; thence Crawford's

line Southh 8-1/2 West 670 feet to

the beginning, containing two (2)

acres, more or less, being Lot No.

1 in this division. And further be-

ing the same lands as described in

Book 375, page 327, of the Duplin

A ten per cent deposit will be re-

quired of the successful bidder as

evidence of good faith. The land


VAL

Registry.

late of Duplin County, this is to notify all persons having claims against said estate to present them to the undersigned on or before the 18th day of November, 1950, or

this notice will be pleaded in bar of their recovery. All persons indebted to said estate will please make immediate settlement and payment to the undersigned.

H. E. Latham, Administrator, Rose Hill, North Carolina. Latham A. Wilson, Atty. 12-30-6t. LAW



Former Weil's Brickyard GOLDSBORO, N. C. PHONE 1532 OR 2330 COLLECT IF CALLED IMMEDIATELY WE WILL PICK UP DEAD CATTLE, MULES AND HOGS FREE OF CHARGE

**Office Supplies** AND EQUIPMENT DESKS, CHAIRS, FILING CABINETS LEDGERS, BINDERS, SHEETS and INDEX John H. Carter, Company

KINSTON, N. C.





now they suc ceeded and how they sometimes failed, is not a mere story of the long-ago, but is valuable as we think about our own times.

**Praying Into Tomorrow** THE TEN DAYS between Jesus'

ascension and the great event of Pentecost were among the most fateful in all Christian history. The church, if we can call by that name the little group of a few dozen friends of Jesus who lingered together in Jerusalem, did not profess to read the future. But during those ten days of suspense they did three things; they waited, they pre pared, they prayed. They waited because Jesus had

told them to wait . . . wait for power, he said. What the power might be like they did not yet know. No doubt some of them had business of one sort or another back in Galilee; but Jesus said, Wait-and so they waited.

They also prepared, by set-ting apart a witness to take place of Judas. And above all, they prayed. Tomorrow for them was darkly uncertain. Jesus had dropped hints about oution; they were not naturally supermen. Yet in the midst of vague fears,

and facing a tomorrow which was one large question-mark, those early Christians-much less wellinformed and "worldly-wise" than we-did the wisest thing they could have done: they spent their time in prayer. A praying church is on the way to power.

So as we begin a new year, the best thing Christians can do is not to make all the noise they can, but quietly to wait in God's presence.

(Copyright by the International council of Religious Education on behalf of 40 Protestant denominations. Released by WNU Features.)

evidence of good faith. Advertised this the 26th day of

November, 1949.

H. E. Phillips, Commis -20-44. HEP

C. C. Vann's corner, and running a stake in R. T. Teachey's line 271 thence about South 76-14 West 1/2 feet South 73 East from M. W. 214-12 feet to a stake: thence Nor'h Jerome's corner, Dougald Newton's 13-1/2 West 104 1-2 feet to a stake Southwestern corner to Lot No. 3 at Scott's line; thence Scott's line in this division, and running thence about North 76-12 East 214 1-2 Teachey's line North 73 West 131 feet to a stake at the Western line feet to a stake, Linwood Newton's of said A. C. L. right of way; thence Southeastern corner of Lot No. 1 about South 13-1/2 East 104 1-2 feet in this division; thence Linwood to the befinning, containing one- Newton's line of Lot No. 1 North half acre, more or less, and being 8-1/2 East 670 feet to a stake North the home lot of the late J. J. New of Kenansville road, L. T. Knowles ton and wife, in Rose Hill, See Book line; thence Knowles line and

435, page 292, Book 336, page 344, others line North 73 East 65 feet to Book, 435, page 289; Book 435, page a stake in a ditch; thence his line 291; Book 435, page 313; Book 435, North 27 West 18-1/2 feet to a stake page 290. The following land known as the 52 East 109-1/2 feet to a stake Doug-John J. Newton farm tracts and be- ald Newton's Northwestern corner

ing described as follows: to Lot No. 3; thence Dougald New-THIRD TRACT: BEGINNING at ton's line South 8-1/2 West 814 feet a stake at the Northern line of the to the beginning, containing 2-3: public road continuing Main Street acres more or less, and being the Eastwardly, Mary Lunceford's Sou- same lands as described in a deed thwestern corner at said Northern to Myrtle L. Crawford as recorded line, and running as said line of in Book 336, page 347-48 of the Dusaid road for street, nearly South plin County Registry, reference 76-1/2 West 128 feet to a stake, Chas. hereby had for an accurate descrip-J. Newton's corner of Lot No. 4 in tion of same. That the said Ralph C. this division; thence C. J. Newton's Crawford is the only heir at law of

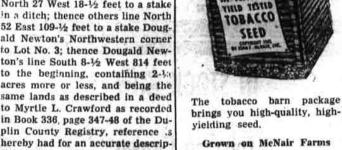
MADAM GLENN

GOLDSBORO, N. C.

**Gifted Palmist And Psychic Medium** 

Tells you any and everything you wish to know without asking any questions, gives you names of friends and enemies. Gives true and never-failing advice on all affairs of life. If worried, troubled or in doubt consult this psychic reader at once. She can and will help you. Consult her on business, love, marriage, wills, deeds, mortgages, lost and stolen articles and speculations of all kinds.

articles and speculations of all kinds. LUCKY DAYS AND LUCKY NUMBERS Don't be discouraged if others have failed to help you. She does what others claim to do. One visit will convince you this MEDIUM and Di-VINE HEALER is superior to any reader you have ever consulted. Private and Confidential Readings Daily and Sunday Hours: 9 A.M. to 10 P.M.-You Must Be Satisfied or No Charge ' Readings for WHITE and COLORED -- Permanently Located in White House just outside of City Limits on Smithfield Highway, Route 70, Next to Service Garage. Look for Hand Sign, Goldsboro, N. C.



Grown on McNair Farms McNair's **Yield-Tested Seed** 

ACNAIR'S

## Company

LAURINBURG, N. C. Sold By: GARNER BROTHERS Mt. Olive, N. C. FAISON HARDWARE CO. Faison, N. C. WARSAW HARDWARE CO. Warsaw, N. C. L. M. SANDERSON Magnolia, N. C. GARDNER EDWARDS Beulaville, N. C. MARY B. PARKER, Merchant Chinquapin, N. C. D. D. HFERING



Company KENANSVILLE, N. C.