NCE OF ADMINISTRATION

igned having qualified ator of the estate of The undersigned having qualified a siminist-vitor of the estate of leorge Gasley Savage, deceased, ate of Duplin County, this is to offity all persons having claims aginet said estate to present them of the undersigned on or before becember 7th, 1956, or this notice fill be pleaded in bar of their recov-

All persons indebted to said estate rill please make immediate pay-nent to the undersigned. This the 7th day of December,

William E. Craft. Administrator of the estate of George Gasley Savage, deceased, Chinquapin,

- 12-6T W.H.C. NOTICE OF ADMINISTRATION

ORTH CAROLINA OUPLIN COUNTY

Having qualified as administrator f the estate of Isaac Vance Outlaw scensed, late of Duplin County, forth Carolina, this is to notify all having claims against the

NOTICE OF ADMINISTRATION

Having this day qualified as Administrator of the Estate of Carrie H. Robinson, deceased, late of Duplin County, this is to notify all persons having claims against said estate to present them to the undersigned Administrator on at before the 3nd day of December, 1956, or this notice will be pleaded in bar of their recovery.

All persons indebted to said es-

iate will please make immediate

This 2nd day of December, 1955, Isaac Robinson, Administra-tor of Carrie H. Robinson Es-

tate 12 6T V.B.G. IN THE SUPERIOR COURT

NOTICE OF SERVICE OF PROCESS BY PUBLICATION

NORTH CAROLINA M. B. HOLT, TRADING AS M. B. HOLT COMPANY JOHNNIE J. GARNER AND CLARA GARNER

TO: Johnnie J. Garner and Clara

TAKE NOTICE THAT: That a pleading seeking relief has been filed in the above entitled civil action.

That the nature of the relief being sought as follows: The plain-tiff, M. B. Holt, trading as, M. B.





Let's Work It Out...TOGETHER!

If you have a business problem, it is quite likely that you will find the soundest solution right here in this

Perhaps you can profitably use added funds to expand your business. Possibly you are long on inventories but short on working capital. Or your accounts receivable may be log-jamming your progress.

The Loan Department of this bank will welcome the opportunity to arrange a mutually satisfactory plan to meet your financial needs. Come on in and let's work it out . . . together.

First - Citizens Bank & Trust Company

Member Federal Deposit Insurance Corp. Pink Hill, N. C.

THE DUPLIN TIMES

Published each Thursday in Kenansville, N. C., County Seat of DUPLIN COUNTY

Butterial, business office and printing plant, Kenansville, N. C.

J. ROBERT GRADY EDITOR - OWNER PAUL A. BARWICK, Assistant Editor Entered At The Post Office, Kensusville, N C.

TELEPHONE—Kenansville, Day 217-1—Night 214-1 CRIPTION RATES: \$3.56 per your in Duplin, Lendle, Jones, Onslow, Pender, Sampson, New Hanover and Wayne ent \$4.50 per year outside this area in North Carolina: md \$5.00 per year elsewhere.

Adventising rates furnished on request. nunt- fournal devoted to the religious material remamle and agricultural development of Pupilic



the defendants, and as set out and set forth and described in the Complaint filed in this cause, and that a cause of action exist asgainst the defendants, Johnnie J. Garner and Clara Garner, in favor of the plaintiff, and that the defendants are necessary parties to this action.

You are required to make defense to such pleadings not later than the 18 day of Feb. 1986, and upon your failure to do so, the party seeking service against you will apply to the Court for the relief sought.

This the 21 day of December, 1986.

R. V. Wells Clerk Superior Court 19 4T HEP.

ADMINISTRATRIK'S NOTICE TO CREDITORS

Having qualified as Administra trix, with will annexed, of the estate of Thomas F. Dail, deceased fore the 14th day of Dec. 1956, or this notice will be pleaded in bar of their recovery. All persons in-debted to said estate will please make immediate payment.

This the 14th, day of December

Mrs. Lola Dail Britt Administratrix. Thomas F. Dail, deceased H. T. Ray Attorney 1 19 6T H.T.R.

ADMINISTRATRIX'S NOTICE TO CREDITORS

Having qualified as Administra-trix of the estate of Mrs. Sudie Dail Best, deceased, late of Du-plin County, North Carolina, this is to notify all persons having claims against the estate of the deceased, to exhibit them to the un-dersigned, duly verified, at Rt. 3 Mount Olive, N. C. on or before the 14th. day of Dec. 1956, or this notice will be pleaded in bar of their recovery. All persons indebted to said estate will please make immediate payment.

This the 14th, day of December,

Mrs. Lola Dail Britt, Administratrix, Estate Mrs. Sudie Dail Best. H. T. Ray, Attorney 1 19 6T H. T. R.

NOTICE OF SALE

UNDER AND BY VIRTUE of an order of the Superior Court of Duplin County, made in the special proceedings entitled: "George W. Pearsall vs Tommie Hand", the undersigned Commissioners will on the 13th day of January, 1956, at 12:00 Noon at the Courthouse Door in Kenansville, North Carolina, of-fer for sale to the highest bidder for cash that certain tract of land lying and being in Faison Township, Duplin County, State of North Carolina, and being described as fol-

All that certain tract or parcel of land containing 40 1-2 acres, more or less, in Faison Township, Duplin North Carolina, known as the "Henry Wright" place on State Highway No. 40, about 3 miles South of Faison and now in the possession of James Anna Hand and bounded on the North by the lands of Willie Thompson, I. Faison, Annie Me-lia Faison, Lou Adams and Robinson land, on the East by the I. Hill land; on the South by the lands of L. Thompson, Ike Faison and oth-ers; on the West by the lands of Mary Ellen Thompson, Ike Faison, Sam Thompson and State Highway No. 40. Said tract of land is more particularly described according to

minutes East 18,96 poles to a stake; thence North 75 degrees 30 minutes East 13 poles to a stake; thence North 68 degrees East 15.5 poles to 68 poles to a stake; thence North 87 degrees 25 minutes West 22 poles to a stake; thence North 1 degree 45 minutes West 28 poles to a stake; thence North 1 degree 45 minutes West 28 poles to a stake; thence South 83 degrees 45 min. West 16 poles to a stake; thence North 83 degrees 45 minutes West 39.7 poles to a stake on the highway; thence North 13 degrees 15 minutes West 34.68 poles along the State

Highway to the beginning.
The above lands being the same lands as set forth and described in a deed to George W. Pearsall as recorded in Book 469, page 226, and in Book 471, page 65, of the Du-

plin County Registry.

A ten per cent deposit will be required of the successful bidder as evidence of good faith. Advertised this the 12th day of

December, 1955. H. E. Phillips, Commissioner Robert L. West, Commissioner
12 4T H.E.P.

NOTICE OF ADMINISTRATION

Having this day qualified as Administratrix of the Estate of Thomas Carter, now deceased, late of Duplin County, North Carolina, this is to notify all persons having claims against his said estate to present them to the undersigned Administratrix on or before the 5th day of December, 1956, or this Notice will be pleaded in bar of their recovery. All persons indebted to said estate will please make immediate payment

This 5th day of December, 1955. Mrs. Penney C. Carter Administrately of Thoma

Carter Estate NOTICE OF SALE

UNDER AND BY VIRTUE of the ower of sale contrined in a cer-B. Batchelor and wife, Martha A. Batchelor: Elmore Batchelor and wife, Evelyn Batchelor, dated the 25th day of March, 1954, and recorded in Book 489, page 200, in the office of the Register of Deeds of

the payment of the indebtedness thereof the being severed and said deed of trust being by the terms thereof asblect to foreclosure, the undersigned trustee wil offer for sale at public auction to the highest bidder for cast at the courthouse door in Kendansville, North Carolina, at moon, on the 20th day of January, 1856 in the property conveyed in said deed of trust the same lying and being in the County of Duplin and State of North Carolina, in Cypress Creek Township, and is more particularly described as follows:

FIRST TRACT: BEGINNING at a stump or stake just below the New Bridge on the South of the lake, the South corner of the tract of land deeded to William Batchlor by Catherine J. James, dated January 31st, 1881, and runs South 4 3-4 East 75 poles and 20 links to a stake at the — S. D. Brown and G. B. D. Parker of the run of said branch, to the tun of said branch, to the tun of said branch to the beginning, containing 18 1-4 acres, more or less.

This being Lot No. 6 and drawn by Kate Pridgen in the division of the lands of her father, Andrew T. Swinson, deceased, and further being the same lands as described in a deed from Rate Prigen and H. E. Minnie L. Swinson, to Ralph A. Jones as recorded in Book 433, page 49, of the Duplin County Registry.

A ten per cent deposit will be required of the successful hidder as evidence of good faith.

This the 19th day of December, 1955.

tate of Thomas F. Dail, deceased, late of Duplin County, North Caline; thence North 8 West 75 poles rolins, this is to notify all persons having claims against the estate of the deceased, to exhibit them to the deceased, duly verified, at health and arrighted the deceased of the deceased. er corner; thence North 85 East 38 poles to a stake in S. D. Brown's line; thence North 8 West 75 poles being a part of the tract deeded to Wilson Batchlor by Catherine J. James dated January 31st, 1881.
And being the same lands as set

forth and described in a deed to J. B. Batchelor as recored in Book 176,

page 376, of the Duplin County Re-SECOND TRACT: BEGINNING st a stake, known as the Water Oak corner in William Pickett line; hence South 4 3-4 degrees East 75 poles and 20 links to a stake, known as the Pine Corner, S. D. Brown's corner; thence South 95 degrees West 24 poles and 12 links to a stake, John B. Batchelor's corner; thence with his line North 8 degrees West 75 poles to a stake, his corner thence North 81 1-4 East 28 poles and 12 links to the beginning, containing 11 5-8 acres. And being the same lands as set forth and described in a deed to J. B. Batchelor as recorded in Book 409, page 443, of the Duplin County Registry.

Both of the above tracts of land being the same lands as set and described in a deed to Elmore Batchelor as recorded in Book 469, nage 546, of the Duplin County Reg-

A ten per cent deposit will be required of the successful bidder as evidence of good faith. This the 19th day of December,

H. E. Phillips, Trustee Kennsville, N. C.

19 4T H.E.P.

NOTICE OF SALE NORTH CAROLINA

DUPLIN COUNTY

Under and by virtue of the power of sale contained in a certain Deed of Trust executed by Kenneth Kornegay and wife, Eva Mae Kornegay, dated the 16th day of September, 1953, and recorded in Book 483, page 144, in the office of the Register of Deeds of Duplin County, North Carolina, default having been made in the payment of the indebtedness thereby secured and said Deed of Trust being by the terms thereof subject to forecloslure, the undersigned Trustee will offer for sale at public auction to the highest bidder Kenansville, North Carolina, at 12:00 o'clock noon, on the 20th day of January, 1956, the property conveyed in said Deed of Trust, the same lying and being in the County of Duplin, and State of North Carolina, in Faison Township, and more particularly described as follows

FIRST TRACT: BEGINNING at a stake on the lane (that leads from the old Swinson house across the Mill Branch) corner of Lot No. 2 and a plat thereof prepared by C. Beems.
Surveyor, in December, 1934, as folshen Swamp; thence South 57 East lows, to wit:
BEGINNING at a stake on Highway No. 40 at a corner in the lands of Willie Thompson and runs North at the crossing of the road; thence are the road; then road; then road; the road; then road; thence are the road; then road; thence are the road; then road; then road; then road; then road; then r 75 degrees 15 minutes East 11.6 poles with the road North 42 West 10 to a stake; thence North 13 degrees poles to the gate; thence North 2.3 degrees to the gate; the gate thence North 2.3 degrees to the gate; the gate the to a stake; thence North 10 west 20 poles to the gate, thence North 87 degrees 27 minutes East 18.96 poles to a stake; minutes East 18.96 poles to the gate, thence North 22 poles to the beginning, conceeding entitled as above has been commenced in the Superior Court and being Lot No. 3 drawn by Bender 19.00 poles to the gate, thence North 20.00 poles to the gate, thence North 20.00 poles to the poles to the beginning, conceeding entitled as above has been commenced in the Superior Court and being Lot No. 3 drawn by Bender 19.00 poles to the gate, thence North 20.00 poles to the beginning, conceeding entitled as above has been commenced in the Superior Court and being Lot No. 3 drawn by Bender 19.00 poles to the poles to the beginning conceeding entitled as above has been commenced in the Superior Court and being Lot No. 3 drawn by Bender 19.00 poles to the beginning conceeding entitled as above has been commenced in the Superior Court and the poles to poles to the gate; thence North 2 3-4 jamin Swinson in the division of by the plaintiff as administrator the lands of his father, Andrew T. of Elisha Bannerman, deceased, to Swinson, deceased. And further be- sell the real estate of the deceased, North 68 degrees Last 13.5 points to a stake; thence North 9 degrees 30 ing the same lands as described in a minutes East 20 poles to a stake; thence South 83 degrees 15 minutes E. Parnell and wife, Emma Swinson declared to the declared to the declared will further them. ing the same lands as described in a or so much thereof as may be necdeed dated October 2. 1945 from L essary for the payments of the

H. E. Phillips, Trustee Kenansville, North Carolina 19 4T H.E.P.

NOTICE OF SALE

UNDER AND BY VIRTUE OF AUTHORITY of a judgment enter in the Superior Court of Duplin County in that certain Civil Action entitled: "J. M. Smith vs Mary Celestia Smith, et als" and being Civil Action no. A-7409 duly filed in the office of the Clerk of Superior Court of Duplin County, the undersigne Commissioners will offer for for cash to the highest bidder at the Courthouse door in Kenansville North Carolina, at the hour of 12:00 Noon on the 20th day of January 1956, the property described in said judgment, and said lands being sit ling, and being described as follow Being all of Lot No. 27, and a strip

uated in the Town of Warsaw, Duplin County, State of North Caro 10 feet wide on Main Street, run ning southwardly 200 feet of Los No. 26, said lots—26 and 27 are described on the map of the W. H. Williams lots, made by A. McL. Graham, on September 23, 1908, and re corded in Book 157, page 1, of the Public Registry of Duplin County and being Lots numbers 28 and 27 conveved to J. M. Smith, by Acme Investment Corporation, on May 3, 1938, by deed recorded in Book 405. page 531, Duplin County Registry, to which reference is hereby made and excepting from the above description of lots 26 and 27, forty feet on the Eastern side of Lot No. 25. and running back 200 feet to the lands formerly owned by Ella Allen And being the same lands describ-ed in deed from Flora Smith to J. Smith, recorded in Book 482, page 569, of the Duplin County Registry. A ten per cent deposit will be re quired of the successful bidder as

evidence of good faith.

Advertised this the 19th day of cember, 1955. R. D. Johnson, Jr., Commissione H. E. Phillips. Commissioner Winifred T. Wells, Commissione

Grady Mercer, Commissioner -19 4T H.E.P.

IN THE SUPERIOR COURT

NORTH CAROLINA DUPLIN COUNTY William E. Craft, Administrator of the estate of Elisha Bannerman,

Janie Bannerman Sykes (widow) Dan Bannerman and wife, Geneva Bannerman, James Bannerman and wife Margaret Bannerman, Leroy Bannerman and wife Estelle Bannerman Minnie Bell Royal and husand Judson Royal and John Doe, the name being fictitious, true names of all defendants being unknown to the petitioner, the persons in-tended being the unknown and known heirs of Elisha Bannerman

The defendants, Janie Bannerman Sykes, James Bannerman, Margaret val. Judson Royal and John Doe

thence South 83 degrees 45 minto a stake in the lane; thence
thence North 13 degrees 15 minutes
thence North 13 degrees 15 minutes
lane to a stake, corner of Lots Nos.

West 18 poles with the
petition filed in said proceeding,
within ten days after the 27 day of within ten days after the 27 day of 1 and 2; thence South 62 East 10 January, 1956, or plaintiff will ap-

TOBACCO

SEED & SOWERS

MC-2 GAS, COVERS and APPLICATORS

PLANT BED FERTILIZER

HOG KILLING SUPPLIES

PAINT and PAINTERS SUPPLIES

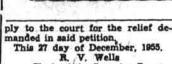
T. V. and APPLIANCES

MEAT and GROCERIES

WORK CLOTHES & SHOES

FARM and HOME SUPPLIES

HARDWARE and FEED



FROM 6168 MINUTES BY

FORCED BREATHING! THE

RECORD IS OVER

13 MINUTES

Clerk of the Superior Court 19 4T D.C. NOTICE TO CERDITORS

STATE OF NORTH CAROLINA The undersigned, Elias S. Faison Executor of the Estate of Fannie S

Faison, deceased, hereby notifies all persons having claims against the decedent to exhibit the same to him on or before the 28th day of December, 1956, at 418 Law Building, Charlotte, North Carolina Notice is given hereby also lina Notice is given hereby also that this notice is given hereby also bar of the right of recovery against said estate as to all persons fail-ing to file claims on or before the time specified herein. All persons indebted to said estate are notified hereby to pay said indebtedness to the undersigned Executor at the

This 28th day of December, 1955 Elias S. Faison Executor of the Estate of

ASC Sets New Goals To Reach State Farmers

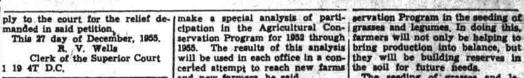
One objective of Agricultural Stabilization and Conservation Offices throughout the state next year will be to reach every farmer who has not participated in ASC's Conservation Program for a number of years H. V. Mangum, of the State ASC Office, reports that all counties in the state have been requested to

for QUICK RELIEF of **IEADACHE**

EURALGIA Ease Pains of Headache Neuralgia - Neuritis with Quick Acting STANBACK

Test STANBACK against any preparation you've quick relief comes.





HECHNIESE REGULARLY

SPRINKLE EARTH, SCRAPED FROM THE GRAVES OF THEIR ANCESTORS, ON THE ROOF

OF THEIR HOUSES, SO THEY

CAN ABSORB THE DEPARTED

ONES' VIRTUES!

and new fermers, he said, Farmers in this state in 1956 will have an opportunity of making bet-ter use of their Agricultural Con-tain the maximum in stands and servation Program than they ever had before, Mangum emphasized. With allotments on tobacco, pea-nuts, cotton, wheat, and corn, and with the need to shift production from some of the acreage in these crops, all farmers have an oppor- year's conservation effort. tunity to use the Agricultural Con-

growth, Mangum points out, most soils require the application of lime and minerals and the Agricultural Conservation practices providing for the application of these mater-ials are an important part of next

The seeding of grasses and le-gumes is only a part of the job of

INTERNATIONAL TRUCKS - FARMALL



REFRIGERATION - PARTS - SERVICE

MACHINERY COMPANY, INC. KINSTON, NORTH CAROLINA-PHONE 4176

We Want Your Hogs



we Pay A Premium For Top Quality Hogs See Us or Call 2106, Clinton. N. C.

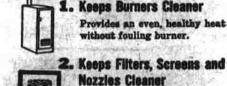
Clinton Livestock

OPERATED BY LUNDY PACKING COMPANY Buying Days Are Mondays Through Fridays—8 a. m. Until 5 p. m.



3 Happy People This Winter Thanks to 3 Big Pluses in

Cities Service Heating Oil!



retards sediment formation. 3. Anti-Rust Protection You'll have that storage tank

years longer with anti-rust Cities Service Heating Oil. Whether you're a family of 3, 5, or a dozen, Cities Service Heating Oil will keep you all healthier, happier, and warmer ... and probably FOR LESS MONEY! Call today for the full

Actually cleans as you heat . . .



Mack Oil Co.

story on Cities Service Heating Oil.

Warsaw, N. C

三月20日代,2000年的第三日第一

Phone 2129

Davenport

Deep Run, N. C.