THE NEWS-JOURNAL PAGE 10 RAEFORD, NORTH CAROLINA THURSDAY, OCTOBER 12, 1972



Friends of Earnest Russ are 1.35 glad to know that he is home from Chapel Hill Hospital. Mr. 34 Russ underwent surgery and is getting along very well. Mrs. Margaret Hamilton returned to her home. to!

1.4

312

Lumberton, Saturday after spending the week with her ni i 31 mother, Mrs. A. F. Tolar.

Mrs. Tolar fell five week ago and broke her left wrist and sprained the right arm.

Mr. and Mrs. S. L. Sumner left Monday for Lincoln, Nebraska, They spent Monday 1174 left night in Chicago and plan to be away a week.

Mr. and Mrs. Walter I dee of × Washington, D. C., visited the Sumners Saturday afternoon, Mr. and Mrs. Edge will soon retire and were on the way to 21 art :11 Lake Nonis, Tennessee,

201 make plans to build their home Circle No. of the .28 Presbyterian Church met with Mrs. Grady Marley, Red 1. 15 Springs Monday atternoon. Mrs. H. F. Horton is chairman.

SC Mrs. Edwin Clifton was in charge of the program. Mrs. Lacy John has returned to her home in Red Springs.

She spent the past two weeks in Southeastern General in Southeastern Hospital, Lumberton, 1. Mrs. H. I. Horton spent last

week visiting her daughter, Mr. and Mrs. W. T. Holcomb Jr. in Las Vegas and Mr. Horton's . 2 mother in Ardmore.

Oklahoma. Mrs. i lizabeth Tolar spent 5 several days with her sister, Miss Millie Willitord.

Col. and Mrs. F. R. Weber's weekend guests were their great granddaughter. F Catherine Madison Sharpe VI. daughter of Lt. and Mrs

Kenneth Sharpe of Ft. Bragg. Catherine was baptized at the moming service at The Saint

Ken's Carpet and Interiors

Orter . One Stop Decorating Service . Complete Line of High Quality Porter Paints

Midtown Shopping Center -Southern Pines- Aberdeen-Ph. 692 7427 2508 Raeford Rd-Fayetteville-Phone 484 7861

0000000000

It Pays To Read Small Ads!

GROUP OF

MEN'S SUITS

dacron/worsted

aints . Fine Wall Covering, Draperies, Carpets, and

Pauls Church in The Pines, Fayetteville, The families visited in Pinehurst and had dinner at the Officers Club, I t. Bragg. Miss Lina Chason is spending

several weeks with her sister and family, Mrs. J. I. McGougan. Mr. and Mrs. George Caddell

spent Sunday in Rowland with Mrs. Caddell's sister. Mrs. Henry K. Crawford. Mr. and Mrs. Fulford McMillan visited the Sid Sumners and Lib and Lois

Sunday night, Mr. and Mrs. W. H. Schell pent the weekend in Charlotte with their son and family, Mr. and Mrs. Harold Schell. Mrs. Virginia Bounds has returned home from Moore

Memorial Hospital. Mrs. Pete Arocho of Miami

mis, Fele Arocho of Miami is visiting relatives in Lumber Bridge and Red Springs, Mr. and Mrs. W. H. Schell, Mrs. Virginia Bounds and Mrs. Ethel Gibson. Mr. and Mrs. John Balfour

and son, Johnny, spent last weekend in New Bern with Mrs. Balfour's mother, Mrs. J. T. Harlowe.

# 7th Grade

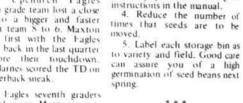
seventh grade team lost a close game to a bigger and faster Maxton team 8 to 6. Maxton scored a quarterback sneak.

The Eagles seventh graders will take on Maxton again



coming back in the last quarter score their touchdown. Tony Barnes scored the TD on

Saturday morning.



[aints]



Fire Prevention Week is October 8-14. Fire costs of billion dollars

\$2.7

Diff.

virtually eliminated.

lighters are not play things.

Soy bean producers that are

planning to save their planting

seeds or planning to sell seed to other farmers should plan for

...

workshops will be held in the

Administration Building Conference Room at the

Sandhills Community College.

The courses are three hours per

day or a total of 15 hours

Complete information can be

obtained from the County

Bread (Optional)

1:

Banana Pudding

Milk

Service at N.C.

this at harvest time.

outcrossing or a crossbreeding program is to increase the efficiency of market hog production and thus increase s2.7 bittion dollars was encountered this last year. The terrible cost was in lives lost, as profits for the commercial pork producers. Outcrossing 11,850 victims were counted. About one-fourth of these to the mating refers were children. These are heavy unrelated families within the costs to pay for an act of negligence or ignorance. Through knowledge and care, destructive fires can be same breed. Crossbreeding refers to the mating of individuals from different breeds. Several research workers have found that the Simple rules of safety are often violated, such as smoking crossing of genetically distinct lines or breeds results in bed, leaving children alone and neglecting to teach increased performance. This increase in performance. This called "Hybrid Vigor" or "Heterasis". The systematic crossing of two or more breeds utilized this beterasis and thus youngsters that matches and Families should plan escape mutes and practice fire drills to assume that the kids can get utilized this heterasis and thus increases the efficiency of market hog production.

Crossbreeding is not wonder worker in that it automatically cures all the ills of the swine industry. It is still necessary to maintain top-notch management for maximum efficiency.

Full benefits from crossbreeding can be gained only by the careful selection You should clean up combines, trucks, bins and conveying equipment. Variety and combination of the purity is a must if you sell available seed stock. Good boars are the key to successful beans. 2. Harvest the beans at you will crossbreeding programs. Any 14-16% moisture so you will not crack the beans. You then breeding program, including crossbreeding, will attain its maximum effectiveness only most dry them at 11% for storage. Heat should never get identifying and/or developing superior seed stock. An on the farm testing program would prove very valuable but if this is not available. Some help can be gained through use of breed certification and swine evaluation stations. Before attempting a crossbreeding program, one should know which traits may be improved by the program. In general, crossbreeding will increase the viability and growth rate of individual pigs. It usually increases conception rate. The Industrial Extension number of egg seed, embrganic survival, litter size and milking University, in cooperation with ability of crossbreed dams. Sandhills Area Chamber of Commerce, will present workshops on "Time Study Indications are that there is little heterasis for feed workshops on "Time Study Study Procedures" and "Work efficiency or carcass merit. These two traits tend to be Sampling for Companies", in this area during the week of Novermber 27, 1972. Both intermediate between the parents.

Any breeding must be supplemented with good management. Usually top swine producers are using excellent management practices.

## Legals

NOTICE OF FORECLOSURE

of the power of sale contained in a certain deed of trust made by WILLIE LACY RAY and wife, MARGARET S. RAY, to Chapter 143, General Statutes of North Carolina, as amended. that a public hearing will be held by the Water and Air **Quality Control Committee of** the North Carolina Board of Water and Air Resources for the purpose of considering the reclassification of certain waters in the Cape Fear, Lumber, and Yadkin-Pee Dec River Basins. The hearing will be held in room 111. Administration Building. Sandhills Community College, Southern Pines, North North

LEGALS

Carolina, beginning at 11:00 a.m. EST. Thursday, November 2, 1972. The waters to be considered for reclassification during the hearing, include certain streams or segments of streams in the named counties located in the

following river baisns: 1 - Cape Fear River Basin -Alamance, Bladen, Brunswick, Caswell, Chatham, Columbus, Cumberland, Duplin, Durham, Forsyth, Guilford, Harnett, Hoke, Lee, Montgomery, Moore, New Hanover, Onslow, Orange, Pender, Randolph, Rockingham, Sampson, and

Wake Counties. 2 - Lumber River Basin -Bladen, Brunswick, Columbus, Cumberland, Hoke, Montgomery, Moore, Richmond, Robeson, and Scotland Counties. 3 · Yadkin-Pee Dee River

Basin - Alexander, Anson, Cabarrus, Caldwell, Davidson, Davie, Forsyth, Guillord, Iredell, Mecklenburg, Montgomery, Randolph, Rowan, Stanly, Richmond, Rowan, Stanly, Stokes, Surry, Union, Watauga, Wilkes, and Yadkin Counties.

All persons interested in this matter are invited to attend. Persons desiring to be heard should give notice thereof in writing to the Board on or before the date of the hearing. It is requested that, insofar as possible, any persons wishing to offer lengthy comments and discussion in regard to the proposed classifications be prepared at the public hearing to offer a written statement for inclusion in the record of proceedings. The names of the streams

proposed to be reclassified, along with the proposed classifications, may be obtained upon request from the Office of Water and Air Resources, P. O. Box 27687. Raleigh, North Carolina 27611. F. C. Hubbard,

Assistant Director Office of Water and Air Resources

NOTICE OF SERVICE OF PROCESS BY PUBLICATION IN THE GENERAL

BEFORE THE CLERK

NORMAN MURPHY and write.

LEGALS

#### tenants in common pursuant to Chapter 46 of the N Carofina General Statutes. the North You are required to make defense to such pleading not later than forty (40) days after the date of the first publication of notice stated above, exclusive of such date, being forty (40) days after October or by November 14.

1972, and upon your failure to do so the party seeking service of process by publication will apply to the court for the relief sought. This, the 28 day of September, 1972. HOSTETLER & MCNEILL ATTORNEYS FOR THE PETITIONERS

BY: Bobby Burns McNeill Post Office Box 2007 Raeford, North Carolina 22-24C

NOTICE OF TRUSTEE'S SALE OF LAND NORTH CAROLINA HOKE COUNTY

UNDER AND BY VIRTUE of the power of sale contained in a certain deed of trust duly recorded in Book 164, Page 475, Hoke County Registry. North Carolina executed by CARL VIRGIL and wife, DOLLIE VIRGIL to Lloyd K. Swaringen, Trustee, default having been made in payment of the indebtedness secured by the said deed of trust and the holder of the note evidencing the said indebtedness having requested the undersigned Trustee to foreclose a deed of trust as by the terms of the same provided, said Trustee will sell at public auction at the courthouse door in Raeford. North Carolina at 12:00 o'clock Noon on the 31st day of October, 1972 to the highest bidder for eash, the property conveyed in said deed of trust and more particularly

Located on the south side of Raeford-Rockfish Road, about miles southeast of Raeford. N.C., and being Lots No. 36 and No. 37 of Monterist Subdivision, as shown on plat of the said property drawn R.H. Gatlin and recorded in Hoke County Registry, Book 4, Page 55, to which reference hereby made for further identification, to wit

Beginning at a stake in the outh side of Raeford-Rockfish Highway 150 feet South 86 degrees 15 minutes West from Alston's corner and running South 1-00 West 210 feet; thence South 86-15 West,100 feet, thence N 1400 East 210feet: thence with the right of way of Raeford-Rockfish Highway North 86-15 East 100 feet to the Beginning. This property will be sold subject to unpaid taxes, prior liens and encumbrances, if any

of record The highest bidder will be required to deposit in cash, at the sale, an amount equal to ten percent of the amount of the bid. This the 28th day of September, 1972. LLOYD K. SWARINGEN. Trustee Blackwell, Thompson & Swaringen Attomeys at Law P.O. Box 469 Fayetteville, North Carolina 919-483-5176 22-250

#### NOTICE OF TRUSTEE'S SALE OF LAND NORTH CAROLINA

HOKE COUNTY UNDER AND BY VIRTUE of the power of sale contained in a certain deed of trust dated the 5th day of May, 1967 and duly recorded in Book 144 349, Hoke County ry: North Carolina Page Registry; executed by Samuel E. Scriven

### LEGALS

according to plat captioned W.L. Smith Lots, Stonewall Township, Hoke County, N.C. as drawn and surveyed by R.H. Gatlin, R.S. on 11-07-66, and being a part of Tract No. 6 as recorded in Book 2, Page 305 of the Hoke County Public Registry. This property will be sold

subject to unpaid taxes, prior liens and encumbrances, if any of record. The highest bidder will be

required to deposit in cash, at the sale, an amount equal to ten percent of the amount of the bid. This the 29th day of September, 1972. Blackwell, Thompson &

Swaringen, Attorneys Fayetteville, North Carolina Lacy S. Collier, Trustee 22-25C

NOTICE OF RESALE NORTH CAROLINA HOKE COUNTY

Under and by virtue of an rder of the Superior Court of Hoke County, North Carolina in the special proceeding entitled R. PALMER WILLCOX ADMINISTRATOR OF THE ESTATE OF L.S. McMILLAN, SR., deceased, Petitioner, vs. MARGARET Petitioner, vs. MARGARET McM. TUNSTALL, et als, Respondents; the undersigned administrator will on the 16th day of October, 1972 at twelve o'clock noon, at the courthouse door in Raeford, North Carolina, offer for resale to the highest bidder for cash that certain tract of land lying and being in Hoke County. North Carolina, and more

particularly described as ollows TRACT I: BEGINNING at a int in the center of the run of Rockfish Creek said point being witnessed by a stake on the bank, said point also being the most northern comer of that one and one - half (1%) acre tract of land deeded to Bill Howell from L.S. McMillan and described in Book 143. Page 114 in Hoke County Registry, and runs from the beginning point S 46 - 15 W along a fence line 875 feet to an iron in the center line of State Road Number 1403. thence with the center line of State Road Number 1403. 2-00 W 101 feet; thence N 9-00 W 100 feet; thence N 18 - 00 W 100 feet; thence N 26 - 00 W 100 feet; thence N 33 - 50 W 100 feet; thence N 42 - 15 W 100 feet: thence, N 51 - 00 W 100 feet: thence N 57 - 45 W 100 feet; thence N 66 - 45 W 100 feet; thence N 74 - 15 W 100 feet, thence N 82 - 30 W 100 feet, thence N 86 - 45 W 300 feet: thence N 87 - 30 W 80 feet to a point in the center of State Road Number 1403 30 feet south of the Southeast corner of that 1.10 acte lot deeded to Margaret Tunstall from L.S. McMillan described in Book 120, Page 449 Hoke County Registry: thence N 2 15 E 240 feet; thence N 87 30 W 220 feet to a stake in the eastern line of the road leading from Prospect Avenue to the Old Swimming Hole; thence N 2 - 15 E with the East edge of said road 48 feet; thence N 9. 30 E 100 feet; thence N 23 30 E 83 feet to an iron at a tence corner, the most western corner of the Beck four (4) acre tract described in Book 143, Page 397 Hoke County Registry, thence with the Beck line S 59 - 00 E 421 feet to an iron stake: thence continuing with the Beck line N 45 - 00 E 342 feet to an iron stake; thence continuing with the Beck line, N 45 - 00 W 435 feet to an iron at a fence corner in the east edge of the Swimming

Hole Road: thence N 45 - 00 E

LEGALS line of Lot Number 9 for said "Pinewood" Subdivision; thence N 2 - 15 E 292 feet to a point in the center of the run of Peddler's Branch; thence, as the center of the run of Peddler's Branch: in an easterly direction 20 feet to a stake on the eastern line of McMillan Street; thence, as the eastern line of McMillan Street, N 2 -15 E 264 feet to a stake in the southern line of Donaldson Avenue Extension; thence, S 86 - 30 E 150 feet; thence N 2 30 E 150 reet; thence N 2
 15 E 505 feet to a point in the centerline of State Road Number 1403; thence, as the centerline of State Road centerline of State Road Number 1403, S 87 - 30 E 150 For the form 1403, 5.87 - 30 E 150feet: thence 5.86 - 45 E 300feet: thence 5.82 - 30 E 100feet: thence 5.74 - 15 E 100feet: thence 5.66 - 45 E 100feet; thence S 57 - 45 E 100 feet; thence, S 51 -00 E 100 feet: thence, S  $42-15 \ge 100$ feet, thence, S  $33 - 50 \ge 100$ feet: thence S  $26 - 00 \ge 100$ feet; thence S 26 - 00 E 100 feet; thence S 18 - 00 E 100 feet; thence S 9 - 00 E 100 feet; thence S 9 - 00 E 101 feet thence S 2 - 00 E 101 feet to the BEGINNING, containing 26.2 acres, less 1.1 acres in the right of way of State Road Number 1403. leaving a net of 26.1 acres and being a part of that land described in Book 67, Page 440 Hoke County Registry from

the Sussex Corporation to L.S. McMillan, Sr. TRACT III: All of that lot r parcel of land designated as Lot Number 111 according to the plat of Robbins Heights Subdivision, Raeford, North Carolina, said plat being made by R.H. Gatlin, C.E., and recorded in the office of the Register of Deeds of Hoke County in Map Book 3, Page

This sale will be made subject to all outstanding city and county taxes, and any other liens or defects of record CASH DEPOSIT: Ten (10(2) per cent of the first \$1,000.00 bid and five (5%) per cent of any additional amount bid will be required at the sale. The bid will begin at (538,500,00) THIRTY - EIGHT THOUSAND FIVE HUNDRED AND NO/100 DOLLARS.

This the 28th day of September, 1972. R. PALMER WILLCOX.


Administrator 2 E. Edinborough Ave. Raeford, North Carolina 22-23C

NOTICE OF SALE OF LAND UNDER DELD OF TRUST

Under and by virtue of the power of sale contained in that certain Deed of Trust executed certain Deed of Trust executed the 24th day of September, 1971, by WILLIF, LEF McBRYDF and Wife, ROSIA ZENIA McBRYDF, and recorded in Book 164, Page 247 in the Office of the Register of Deeds for Hoke County North Carolice North Carolina County. default having been made in the payment of the indebtedness secured thereby, William L. Moses, Trustee, will at 10:00 o'clock, A.M., Wednesday, October 18, 1972 offer for sale to the highest bidder at public auction at bidder at bidder at public auction at the Courthouse door in Hoke County, North Carolina, the following described tracts 01 parcels of land in Hoke County, Raeford Township, North Carolina:

Being Lot No. 173 of the land known and platted "COCKMAN FARM", a copy of this plat is duly registered in the Office of the Registered in Deeds for Hoke County, N.C., Map Book No. 2, Page 4, to which reference is hereby made for further identification of the property. This property is being sold

of ay




28376 NAMES AND ADDRESSES OF PUBLISHER, EDITOR AND MANAGING I DITOR

Publisher: Paul Dickson, Raetord, N. C. 28376 Editor: Paul Dickson, Raetord, N. C. 28376

Manager-Lditor Paul Dickson, Raeford, N. C. 28376 Owner Dicksen

States Coder



Bobby Burns McNeill, Trustee dated the 12 day of November, 1970, and recorded in Book 160. Page 145, Hoke County Registry, North Carolina, DEFAULT having been made in the payment of the note thereby secured by the said deed of trust, and the holder of the note evidencing said indebtedness having directed that the deed of trust be foreclosed, the undersigned Trustee will offer for sale at the Courthouse Door, in the City of Raeford, Hoke County North Carolina, at Twelve (12:00) o'clock, NOON, on MONDAY, the 6th day of November, 1972, and will sell to the highest bidder for cash the following real estate. situate in Raeford Township, of Hoke County, North Carolina, and being more

HOKE COUNTY

DOROTHY MURPHY, PETITIONERS VS. UDIE MAE GARTH. MATTIE CURRIE, WILLIE CURRIE, JAMES CURRIE, NAD their respective spouses, if married: D.F. McLEAN and MRS. D.F. MCLEAN, BIRD MCLEAN and wife, WILLIE MCLEAN; CARDIE MCLEAN and spouse, if married: GEORGE McLEAN and wife if married: DUEY McLEAN and wife, if married; BRYANT McLEAN and wife, THELMA McLEAN, BOBBY McLEAN

230

COURT OF JUSTICE SUPERIOR COURT DIVISION SPECIAL PROCEEDING

NORTH CAROLINA

and wife, MRS, BOBBY

described as follows:

and an analysis and an an and an	Dickson Press, Inc., 119 W. 28376 Pant Dickson, 119 W. Uwood X. Margaret, B. Dickson, 119 W. 28376 Sam C. Mouris, 119 W. Flwood & Known bondhoders, morrga owning or holding 1 percent bonds, notifgages or other secur	ve., Raetord, N. C. 28 Ulwood, Ave., Raeto Ave., Raetord, N. C. 2 gees, and other security of more of total an itres. None, V. No. Cps. La, Issue During.	S176 vid. N. C. 28376 ty holders mount of Single Issue Nearest To	WEDNES, OCT, 18 Vegetable Beef Soup Leup - A&C. Peanut Butter Sandwich Cinnamon Crispie Milk THURS, OCT, 19 Turkey W Dressing & Gravy June Peas Cranberry Sauce Rolls Peas Halt	Being Lot No. Forty Nine (49) of Robbins Heights Subdivision as shown on a plat of the same drawn by R.H. Gatlin, C.E., and recorded in Hoke County Registry, N.C. in Map Book 3, page 33, to which reference is hereby made for further identification. THIS SALE is made subject	McLEAN, ALFREDA McLEAN and wife, MARGARET McLEAN DELORES HAYNES and husband, BAILEY HAYNES. BURT McLEAN and wife, if married; and CLINIA MAE McMILLAN and spouse, if married; JOHN D. McMILLAN and wife, if married, LAUSINE WHITE, ANNIE MAE WCALLISTER, SHIRLFE	and wife. Annie F. Scriven to Lacy S. Collier, Trustee, default having been made in payment of the indebtedness secured by the said deed of trust and the holder of the note evidencing the said indebtedness having requested the undersigned Trustee to foreclose a deed of trust as by the terms of the same	100 feet to an iron with two (2) pine pointers near the Old Swimming Hole; thence N 78- 00 E 213 feet to the run of Rockfish Creek; thence, down the various courses of the run of Rockfish Creek to the BEGINNING, containing 37.3 acres, less one (1) acre in the tight of way of State Road	This property is being sold subject to outstanding taxes, if any, and all prior liens of record as they may appear. The highest bidder will be required to deposit in cash at the sale, an amount equal to ten per cent (10%) of the amount of his bid up to One Thousand Dollars (\$1,000,00) plus live per cent (\$%) of the excess of his bid over One
	<ol> <li>Fotal Sociespresiprinted</li> <li>B. Paul encodation</li> </ol>	3020	3100	Milk	to all taxes and prior liens or encumbrances of record against	MCLEAN, HOSIA MCMILLAN, L.C. MCMILLAN, JAMES	at public auction at the courthouse door in Raeford, North Carolina at 12:00	those tracts of land described in Book 67, Page 440 from the Sussex Corporation, in Book	Thousand Dollars. This 14th day of September, 1972. William L. Moses.
********	<ol> <li>Sales through dealers and carriers, street vendors and counter sales</li> <li>Mail subscriptions</li> </ol>	005 1400	657 1655	Eagles Top 2nd Game	per cent (10%) of the purchase price will be required at the time of the sale.	heirs at law of Sallie Kate Currie: RESPONDENTS To Ludie Mad Garth, Mattie	o'clock Noon on the 31st day of October, 1972 to the highest bidder for cash, the property conveyed in said deed of trust and more particularly	8.3. Page 397 from the Raeford Power & Manufacturing Company and in Book 126, Page 49 from Raeford Power & Manufacturing Company, all in	Trustee Attorneys at Law 127 W Edinborough Ave. Raeford, North Carolina 28376
	<ul> <li>C. Total paid circulation</li> <li>D. Free distribution by mail.</li> </ul>	2485	231.2	By Howard Birkley	BOBBY BURNS MCNEILL, TRUSTEF	Currie Bryant Millann Bobby	described as follows: BEGINNING at a stake in the southern right - of - way of State Road No. 1003 that leads	the Hoke County Registry. TRACT II. BEGINNING at an iron in the centerline of the	20-23C CREDITOR'S NOTICE
	or other means. 1. Samples, comp. and other free copies	175 .	150	The Upchurch Fagles won their second straight game by defeating Rockingham 36 to 0.	By. J. William Anderson, Attorney COLLIDGE AND ANDERSON Attorneys at Law	Sallie Kate Currie, and their respective spouses, if married, Clina Mae McMillan, and spouse if married, John D.	from Arabia to Sandy Grove Church, said beginning point being South 79-00 East 300	State Road 1403, said iron being the Northwestern corner of that 1.5 acre tract of land from L.S. McMillan to Bill	Having qualified as Administrator of the estate of James F. Vaughn, deceased, late of Hoke County, this is to
8 0	<ul> <li>F. Total distribution</li> <li>F. Office use left-over, unaccounted, spoiled after</li> </ul>	2660	2492	Freddie Morris scored two touchdowns while Joe Poole. Vernon Morris and Ernie Pecora scored one each, Marcus	214 Mason Street Fayetteville, North Carolina 28302	McMillan Annia Maa	feet from the point where the Pate line and the Smith line intersect with said State Road No. 1003, and runs from said	Howell as described in Book 143, Page 114 of the Hoke County Registry, and runs thence, as the centerline of said	notify all persons having claims against said estate to present them to the undersigned on or before March 21, 1973 or this
	printing	360	608	Brown and Pecora scored one and two extra points	STATE OF NORTH CAROLINA	TAKE NOTICE TUAT.	beginning point as and with the southern edge of said State	road, S 0 - 15 W 137 feet, thence, leaving the road, N 86 -	notice will be pleaded in bar of their recovery. All persons
States -	G. Total I certify that the statements and complete. S	3020 s made by the above am C. Morris, Busines		The ball is the second	BOARD OF	against you has been filed in the above entitled action and	Road South 79-00 East 100 feet to another stake in the edge of the road; thence South 11-00 West 217 feet to a stake; thence North 79-00 West 100 feet to a stake; thence North 11-00 East 217 feet to the point of Beginning, and comprising all of Lot No. 3	45 W 240 feet; thence, S 0-15 W 240 feet to a stake in the R a e for d Power & Manufacturing Company line; thence, as the Raeford Power & Manufacturing line and the "Pinewood" Subdivision line, N 86-45 W 1111.6 feet, more or less, to an iron in the rear	indebted to said estate will please make immediate payment to the undersigned. This the 21 day of September, 1972. R. Palmer Wilcox Attorney-at-Law Raeford, N.C. 20-23C
12									20-230