

CLASSIFED RATES Three cents per word. Mini-mum charge of 75 ¢. Unless you have an account with us. Please send money, stamps, money order or check with Ads.

FARM LOANS 20-Year Terms, Low Interest rate. Complete insurance ser-vice, Thigpen Ficken insurance Agency. Mt. Olive, N.C. CTF

GLASS INSTALLED

Drive-In Glass Service. Auto Glass installed. Table tops, mirrors. If its glass, we have it. Atlantic Glass Company, 623 South Front Street, Wilmington, N.C. CTF

SEWING MACHINES-New and used at reasonable prices-repairs on all makes guaranteed. Contact LITTLE SEWING SHOPPE, FAISON, N. C. Dia 267-3731, Nights 267-3341,

SEWERS WANTED IMMED-IATELY - Work at home doing simple sewing. We supply materials and pay shipping both ways. Good rate of pay. Piece work. Apply, Dept. AW 64, Box 7010, Adelaide Post Office, Toronto, Ontario, Canada. 5-21-1TC 6-4-1TC.

CTF.

"ZIG ZAG SEWING .MA. CHINE . . . Wanted someone to take over payments. Like new automatic cabinet model. Must have good credit. Balance \$52.20. Details write Mr. Brown, P. O. Box 5212, Fayetteville, N.

5-28-2TC.

WANTED TO BUY Pulpwood and Saw Timber. We specialize in quality thinning by experts. Contact Robert E. Ward.

Phone Wallace 285-2870 (Day) (Wallace 285-3844 (Night) Rose Hill 289-2345 (Night) Office Over Benjamins Dept.

Store. CTF.



SINGER Se this area. ZIG-ZAGS, DARNS, ETC. Party with good credit may assume payments or pay entire balance of \$34.42. Full details and where seen write: Adjustor, "Mr. Frye", Box 1612, Rocky Mount, N. C. 6-4-4TC

Typewriters, Adding machines repaired. New Royal Type-writers for every need. Dial Goldsboro, RE 4-0845. Workey Typewriter Exchange, 156 South Center St., Goldsboro. CTF

WANTED TO BUY: Pulpwood and Saw Timber. We specialize in quality thinning by experts. Contact Robert E. Wood **Call Collect**

Phone Wallce 285-2870 (Day) Wallace 285-3844 (Night) Rose Hill 289-2345 (Night Office Over Benjamins Dept Store.

CTF PRESSER WANTED:

Piece work or hourly rates. Steady work for right person. CONTACT PINK HILL DRY CLEANERS. PINK HILL, N. C. 5-14-2T-PD.

WANTED AT ONCE - Rawleigh Dealer in S. E. Duplin County or write Rawleigh Dept. NC E 310 3 Richmond, Va. 5-28-4T Pd.

All Drug Stores.

5-22-3TC NOTICE OF SERVICE OF PROCESS BY PUBLICATION IN THE SUPERIOR COURT A-9151 NORTH CAROLINA DUPLIN COUNTY VONZETTA HALL JONES, Plaintiff

HOWARD H. JONES, Defendant

TO: HOWARD H. JONES, DE FENDANT: Take Notice that a pleading

seeking relief against you has been filed in the above entitled action

The nature of the relief being sought is as follows: For divorce on the absolute grounds of two years separa-

You are required to make defense to such pleading not

LEGAL NOTICES

NOTICE OF RESALE DUPLIN COUNTY

UNDER AND BY VIRTUE of an order of the Superior Court of Duplin County, made in the Special Proceeding en-titled: "Mary Virginia Her-ring, Individually; Mary Virginia Herring, Executrix of the Last Will and Testament of Dora Frances Waters, dece ed; Ada V. Herring and Minnie C. Allen", and being Spec-ial Proceeding No. 3719, and under and by virtue of an order of resale upon an advance bid by Eugene E. Smith, the undersigned Commissioner will on Friday, May 29, 1964. at the hour of 12:00 Noon, at the Courthouse door in Kenansville, N. C., offer for resale to the highest bidder for cash, upon an opening bid of \$550.00, subject to the confirmation of the Court, a certain tract or parcel of land lying and being in Albertson Township, Duplin County, North Carolina, and

BEGINNING at a stake located on the East edge of the right of way of N. C. Highway No. 111, leading from Kenans-ville to Goldsboro, N. C., and said stake being further located 50 feet from the center of said highway, and said stake being Samuel E. Morris, formerly, now Jesse Nethercutt's Southwest corner of the tract of land as recorded in Book 471, page 192, of the Duplin County Registry, and runs thence as the South line of said tract South 63 deg. 39 min. East 150 feet to a stake; thence another line of Jesse Nethercutt North 30 deg. 51 min. East 136.5 feet to a stake: thence as the line of Horace E. Nethercutt South 73 deg. 23 min. East 305 feet to a stake; thence South 4 deg. 45 min. West 463 feet to a stake; thence South 76 deg. West 282-1/2 feet to a

stake; thence North 53 deg. 16 ATHLETE'S FOOT GERM HOW TO KILL IT. IN 3 DAYS if not pleased with strong tore. Watch infected skin slough off. Watch healthy skin replace it. No more itch and burning! Use antiseptic, south-ing T-4-L FOOT POWDER too - fine for aweaty feet, foot odor; stays active in the skin for hours. NOW at HOW TO KILL IT. Stake; thence North 53 deg. 16 min. West 286-2/10 feet to a stake, the Northeast corner of the Bethany Free Will Baptist Church lot; thence as the line of said Church lot North 65 deg. 39 min. West 165 feet to a stake located in the East edge of the right of way of N

edge of the right of way of N. C. Highway No. 111, and located 50 feet from the center therof; thence as the East edge of the right of way line of N. C. Highway No. 111, North 30 deg. 51 min. East 381.10 feet to the beginning. containing 6-65/100 acres, more or less; and being a portion of the lands as set forth in a deed as recorded in Book 396, page 459, of the Duplin County Registry. Reference is also had to the Last Will and Testament of John R. Waters, deceased, as recorded in Record of Wills, Book 10, pages 370-372, of the office of the Clerk of Superior Court of Duplin County.

A ten per cent deposit will be required of the successful bidder as evidence of good faith. This the 12th day of May, 1964.

H. E. Phillips, Commissioner

NORTH CAROLINA

DUPLIN COUNTY Under and by virtue of an rder of the Superior Court of cial Proceeding in Inial g therein titled "In the Matter of Elmira Carlton Miller and Euray P. Moore, Admin-istrators of the Estate of W. S. Cariton, deceased, et als", the undersigned who was hy said Order appointed Commis-sioner of Court to sell the lands described in the Petition, will, on the 1st day of June, 1964, at 12:00 o'clock at the Courthouse Door in Kenansville, Duplin County. North Carolina, offer for sal to the highest bidder for cash. those certain tracts or parcels of land lying and being in Warsaw Township, Duplin County, North Carolina, and more par-ticularly described as follows: FIRST TRACT: Beginning at the center of Stewart's Creek at the mouth of another branch and runs with that branch and another branch South 70 de grees East 285 feet to a metal stake and South 66 degrees East 285 feet to a metal stake in the branch: thence leaving the branch and running with a ditch South 21 degrees 22 minutes East 445 feet to a stake in a ditch; thence with and beyond another ditch South 18 degrees 30 minutes West 2039 feet to a metal stake; thence with the line of Tract No. 7 south 89 degrees East 1408 feet to a metal stake on the western edge of the Carlton Road; thence with the western edge of Carlton Road South 29 degrees West 1258 feet to a metal stake at a lightwood stump the Carlton-Bostic line; on thence running with the old road North 36 degrees West 3239 feet to a turn in the road near a walnut tree: thence again with the road North 63 degrees West 597 feet to an old bridge on Stewart's Creek: thence up the run of Stewart's Creek to the beginning, containing 75 acres, more or less-SECOND TRACT: Beginning at the center of Stewart's Creek at an old bridge and runs with the old road South 63 degrees East 597 feet to a metal stake near a walnut tree; thence again with the old road South 36 degrees East 3239 feet to a metal stake in the Carlton-Bostic line near a lightwood stump; thence with the Carlton-Bostic line North 78 degrees 30 minutes West 1179 feet to a metal stake on Oakey Branch near its head; thence with the run of Oakley Branch and the Carlton-Bostic line to its confluence with Stewart's Creek; thence up the run of Stewart's Creek to the Begin-

ning, containing 120 acres, more or less. The above described tracts or parcels of land being the same lands conveyed by deed from H. H. Carlton, et ux, to W. S. Carlton, dated October 29, 1934, and recorded in Book 370, page 194, Duplin County Registry, and by deed from General Realty Company to W. S. Carlton and wife, Johnnie Lee Carlton, dated Janu-ary 3, 1941, and recorded in Book 414, Page 416, Duplin County Registry, to which re-ference is made. The above lands will be sold by tracts or combination of tracts to be announced at the sale, consisting of two farms containing a 1964 crop allot-ment as follows: 1st Tract: To-tal Cropland 40 acres, tobacco 3.42 acres, Corn 17 acres and Cotton .4 acres; 2nd Tract; To-tal Cropland 40 acres, tobacco 3.43 acres, corn 18 acres and Cotton .4 acres. The above property is sub-ject to a rental agreement for the crop year 1964 and sale under this notice will be subject to such an agreement which expires December 1, 19-64; said sale will be made subject to the confirmation of court.

NOTICE OF SALE

Under and by virtue of the ver of sale co rtain deed of trust day September 26, 1961, executed by L. H. Fussell and wife, Margaret G. Fussell, to Vance B. Gavin, Trustee, and record-B. Gavin, Trustee, and record-ed in the Public Registry of alin County in Book 555, e 57, to which reference is default having been made in the payment of the note secured thereby and rehaving been made te aid Trustee to foreclose the

The undersigned will offer r sale, and will sell to the ghest bidder for cash at the Courthouse Door in Kenans-ville, North Carolina, on Monday, June 15, 1964, at the hour of 12:00 Noon, all of the followng described land:

FIRST TRACT: All that certain tract or parcel of land containing 59.14 acres, more or which is described deed dated the 29th day of P. April, 1957, from Maye Croom, widow, to S. O. Johnon and wife, Edith F. Johns eing recorded in the Public gistry of Duplin County in ok 503, page 592. And further being the same lands described in Book 513, page 371, of the ulin County Registry, and **EXCEPTING** therefrom 8.82 cres of land and 6.47 acres of nd, as therein set out, to

which reference is had.

SECOND TRACT: On the East side of the Atlantic Coast Line Railroad in the town of Magnolia, Duplin County. State of North Carolina; and **BEGINNING** at a stake where the southern edge of Main Street intersects the western edge of Monk Street in said town, and runs thence along the southern edge of Main Street South 741/2 West 69 feet to a stake thence South 15-1/2 East 135 feet to a stake, thence North 74-1/2 East 69 feet to a stake on the west edge of Monk Street; thence North 15-1/2 West with the western edge of Monk Street to the beginning, containing 8315 square leet, and being the same tract of land described in a deed from H. M. Swinson and wife, to Alice Rogers, recorded in Book 243, page 169, Registry of Duplin County. Also being the same lands as described in a deed from Alice S. Rogers and nd, T. M. Rogers to L. H. Fussell and wife, Margaret G. Fussell, dated September 2, 1946, and recorded in Book 439. page 13, of the Duplin County

egistry. THIRD TRACT: In the Town of Magnolia, Duplin County, State of North Carolina, and **BEGINNING** at the Southeastern corner of the lot which H. M. Swinson and wife, deeded to Alice Rogers, July 1, 1922, and runs thence as the Southern line of said tract, South 76 West about 69 feet to a stake: thence paraleel with Monk St. South 14 East 45 feet to the Northern line of the Gaylor lot, now Laniers lot; thence as that line Eastwardly to the western edge of Monk Street; thence as the Western edge of Monk Street North 14 West 45 feet to the beginning. Reference is hereby made to Will Book 8, page 37, of the office of Clerk of Superior Court of Duplin County. Also being the same land as described in a deed from Annie Swinson to Herbert Lanier, dated July 1953, and recorded in Book 400, page 499, of the Duplin County Registry. Andfurther being the same land as described in a deed from Herbert Lanier and wife to Lucian Holmes Fussell and wife, dated August 28, 1958, and recorded September 6, 19-61, in Book 553, page 527, of the Duplin County Registry. FOURTH TRACT: In the Town of Magnolia, Duplin County, State of North Caro-Duplin lina, known as part of the J. A. Groves property, and bounded and described as follows: BEGINNING at a point in the North margin of Main Street 330 feet eastward from the center of the main tract of the Atlantic Coastline Railroad Company and running thence with Main Street North 74-40 East 70 feet to Monk Street, thence with Monk Street North 15-20 West 200 feet to an alley; thence with the alley South 74-40 West 90 feetwest point: thence South 15-20 East 200 feet to the beginning; and being the J. A. Groves home place, and being lots No. 12 and part of Lot No. 11 on that certain map of the Newbury property made by Sherman Clodfelder. made by Sherman Clodfelder. C. E. and recorded in Deed Book 163, page 591, Book 413, page 468, Duplin County Regis-try. And also being the lands as set forth and described in a deed from L. D. Dail and wife, Delilah Dail, dated No-vember 4, 1941, and recorded in Book 416, page 362 of the in Book 418, page 362, of the Duplin County Registry. This sale will be made subject to all prior encumbrances. A deposit of 10% will be re-guired of the successful bidder as evidence of good faith. The the 11th day of May, 19-VANCE B. GAVIN, TRUSTEE 6-11-IT V. B. G.

NOTICE OF The public will take notice

undersigned. baving The alified as executrix under the last will and testament of Charlie W. Lane JR., de ceased, late of Duplin County, this is to notify all persons he General Statutes of North having claims against said sideration of a resolution to close the following streets lo-cated in the Town of Falson: 1. ist Street between North estate to present them to the undersigned on or before the 25th. day of April, 1965, or this notice will be plead in bar of Avenue and West Railroad their recovery.

All persons indebted to said estate will please make immediate payment to the undersigne

Ist Street and 2nd Street. All abutting property owners are hereby notified to appear This 23th. day of April, 1964. Libby Batson Lane, execu-trix of the last will and testament of Charlie W. Lane JR. ceased.

5-21-4T H. T. R.

NOTICE OF

with respect to the closing of said Streets. (a) Dorothy Armstrong, Town Bowden, N. C. (s) Libby Batson Lane, Exe-

Faison, N. C.

H. T. RAY, Attorney

cutrix

The

5-21-4T- Faison

PUBLIC NOTICE

alson will on the 25th d

May 1964, in the Town Hall, in

Carolina, undertake the con-

2. Virginia Avenue between

at said meeting to present

objections that they may have

Avenue.

Clerk

ce with the au

nted in Section 153-9 (17) of

NOTICE OF ADMINISTRATION The undersigned, having qualified as Administrator of the estate of Evans Norton Baker, deceased, late of Duplin County, this is to notify all perons having claims against said estate to present them to the undersigned on or before the 1st day of November, 1964, or this notice will be plead in bar of their recovery. All perons indebted to said estate will please make immediate ent to the undersigned. This the 28th day of April.

Ellis G. Baker, Administrator of the estate of Evans Norton Baker, deceased, Teachey, N. C.

NOTICE OF

ADMINISTRATION

The undersigned, having qua-lified as Administrator of the

Estate of Nancy Z. Albertson,

deceased, late of Duplin Coun-

ty, this is to notify all persons

having claims against said

estate to present them to the

undersigned on or before No-

vember 8. 1964, or this notice

Z. Albertson, deceased

NORTH CAROLINA

DUPLIN COUNTY

H. E. Phillips, Attorney Kenansville, N. C.

644T H. E. P.

NOTICE

Beulaville, N. C.

dersigned.

signed. 1964. 5-21-4T E. G. B.

Last Will and Testament of Mary Wood, deceased Chinquapin, N. C.

present them to the undersign-ATTENTION ed on or before November 14. 1964, or this notice will be plead in bar of their recovery Builders All persons indebted to said estate will please make immediate payment to the under-This the 14th day of May, tory To You W. F. Batts, Executor of the **Call For** H. E. Phillips, Attorney Kenansville, N. C. 6-11-4T- H. E. P. Wilmington, N. C. Service-Sales-Parts------Quality



To \$50-25¢ \$50 To \$100-35¢ "For Your Service And Convenience" SAM'S DRUG STORE Rose Hill, N. C. **Contractors and Home** We Are Specialist In **Electric Heat Insula**tion Direct From Fac-**Free Estimate** Ingram Bros. Oleander Ave.

NOTICE OF ADMINISTRTION

The undersigned, having

the estate of Katie V. Grady

ty, this is to notify all person

having claims against said estate to present them to the

undersigned on or before the 7th day of November, 1964, or

7th day of November, 1964, or this notice will be pleaded in

bar of their recovery. All per-sons indebted to said estate

will please make immediate

payment to the undersigned.

This the 7th day of May

Paul A. Grady, Administrator

of the estate of Katie V

Grady, deceased Albertson, N

BANK

MONEY

ORDERS

H .E. Phillips, Attorney Kenansville, N. C.

644T H. E. P.

dece


C

ed, late of Duplin Cour

ADMINISTRATION undersigned, having qualified as Executor under the last Last Will and Testa ment of Mary Wood, deceased, late of Duplin County, this is to notify all persons having claims against said estate to

against you will apply to the Court for the relief sought. This the 14 day of May, 1964. (s) R. V. Wells Clerk Superior Court 6-11- 4T R. V. W. For Expert Watch **Repairs** See HINES JEWELERS Warsaw, N. C.

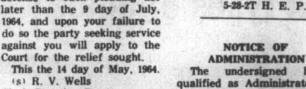
FOR GOODNESS SAKE



Watson's Chicken

AT YOUR FAVORITE GROCER'S

ROSE HILL POULTRY CORP. ROSE HILL, N. C.



NOTICE OF

ADMINISTRATION The undersigned having qualified as Administrators of the estate of Frank Duffy Waters, late deceased of said Duplin County, this is to notify

all persons having claims against the estate of said deceased to file them with the undersgined at 1605 E. Maple Street, Goldsboro, N. C., or Seven Springs, N. C., on or before the 15th day of October 1964, or this notice will be pleaded in bar of their right to recover against said estate. All persons indebted to said estate will please make im-

mediate payment. This the 15th day of May, 19-

(s) Frank D. Waters Jr. Goldsboro, N. C. and

(s) Gerald W. Waters Seven Springs, N. C., Administrators. 5-27-4T F. D. W.

NOTICE OF

ADMINISTRATION NORTH CAROLINA DUPLIN COUNTY

The undersigned, having qualified as administratrix of the estate of Jessie B. Brown, deceased, late of Duplin Coun-ty, North Carolina, this is to notify all persons having claims against said estate to present them to the undersigned on or before November 21. 1964, or this notice will be pleaded in bar of their recov-

All persons indebted to said estate will please make im-mediate payment to the under-

signed. This 15th day of May, 1964. Alda K. Brown, Administratrix of the estate of Jessie B. Brown, deceased. Rt. 1. Magnolia, N. C. William E. Oraft Attorney At Law Kenansville, N. C. 6-11-4T W. E. C.

A good faith deposit of ten per cent (10%) will be requir-ed of the last and highest bidder for each tract as evidence of good faith.

Information regarding these properties may be obtained at the law office of Henry L. Stevens, III, in Kenansville, Duplin County, North Carolina. This the 28th day of April,

Commissioner of Court Elmira Cariton Miller and Euray P. Moore, Administra-tors of the Estate of W. S. Cariton deceased. 5-28-4T H. h. S. III

1964, recorded in Book 593, page 441, Duplin County Registry, will offer for sale at public auction to the highest bidder for cash at the courthouse Door in Kenansville, Duplin County, North Carolina, at noon on the 8th day of June, 1964, the property conveyed in said Deed of Trust lying and being in the County of Duplin and State of North Carolina in Island Greek Township, and more particularly described as follows:

by the terms thereof subject to

foreclosure, the undersigned

substitute trustee, as provided

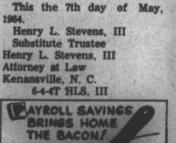
Beginning at a stake in Highway No. 117, said stake being 30 feet from the center of payment in said Highway and 858 feet Northward from the Middle of the Teachey and Old Mt. Zion Road; and runs thence as the McMillan line, South 751/2 West 841 feet to a ditch; thence as the ditch South 14 East 52 feet to a stake: thence North 751/2 East 841 feet to a stake in said Highway No. 117; thence North 14 West 52 feet to the begin-ning, containing 1 acre, more or less.

And being the same land set forth in a deed from E. C Sanderson and M. H. White, to Howard Henry, et ux, dated July 26, 1960. and recorded in Book 536, page 87, Duplin County Registry.

A ten per cent deposit will be required of the successful bidder as evidence of good faith

This the 7th day of May, 1964

Attorney at Law Kenansville, N. C.



FLAKES TIRE SERVICE Clinton, N. C. Wilmington Hwy. LY 2-2809 WELLS STOCKYARDS Wallace, N. C. **Auction Every Thursday Buying and Selling Daily** (Except Sunday) OFFICE PHONE AT 5-2161 D. L. WELLS Night Phone AT 5-2261 JACK P. WELLS Night Phone AT 5-2511 E. W. GODWIN'S SONS Call Us If You Need Lumber or Building Materials From Forest - To Mill - To You! WALLACE, N. C. WILMINGTON, N. C. Phone AT 5-2908 Phone RO 2-7747 STOP SAVE

SEE



"YOUR INDEPENDENT DEALER" REGULAR-27° Per Gallon HI-TEST- 30°

B.A.K. Sells Gas And Kerosene -- "Never Gives Out"

All Brands Of Oil

BELTON D: MINSHEW - OWNERS -- MATTIE MINSHEW BAGS OF

Coal For Sale "Never Give Out"