Thursday, October 26, 1972

26, 1472

NEO

Sale

e-in ed. Range

AE SITES in

County. Adj.

ff 216 Cher

d Busin) Canterbury

home. Gas

arpenter St

Shown By Only

room house pproximately cated at 1609 ROLD DEAN TY. \$21,000

HOUSE

g Acres.

m, dou-

AR

7-7104

den,

in Ashbrook ully carpeted

s with house

0 equity. As-

39-7696 any

sible for any wife, Mrs.

of October,

in, N. C. 10

nent ANTED-

ng Comp ad. An e oyer, appl 9:1 E sible for

wife. Wayne

NT

CHES

ning div

ee meric We off etireme 629-22

11 11 1

tfn

10:1

ate.

bath

9:21tfn

B:7tf

ONK

2491

n both side

nity.

nity - 100

441

WANT ADS

# Have You Considered FOOTE MINERAL COMPANY **OPPORTUNITIES**

FOOTE MINERAL COMPANY is now accepting applications for permanent employment at its Kings Mountain Operation. This leader in the non-metallic mining industry is seeking suitable applicants to work as operators. Previous experience unnecessary. FOOTE MINERAL will provide training.

BEN	1 24	28
135 ARS (14)	85 8	D. E. Ya

• Good Wages	• Paid Medical and Hos-
• Steady Employment	pital Insgance
• Scheduled 40-Hour	• Paid Life Insurance
Work Week	• Paid Vacations and
• Shift Differential and	Holidays
Overtime Premium	• Paid Pension Plan

### APPLICANTS

Should be in good physical condition and have a previous work record of steady employment. Please ap-ply in person at the main office of the FOOTE MIN-ERAL COMPANY, Grover Road, Kings Mountain, N. C. Personnel office open between 9:30 a.m. - 5:00 p.m. Monday - Friday.

"An Equal Opportunity Employer"



For Pine Manor Apartments, Off I-85 on York Road

Send Resume To

PHILLIPS DEVELOPMENT CORPORATION

4601 S. Boulevard, Charlotte.



Area retail chain needs to fill department head posi-tion immediately. Good chance for advancement. Salary open. Complete fringe benefits package. Paid vacation, Hospitalization package. Profit sharing. Contact Larry Dunn for appointment today.

> Clark Tire Co. 407 Battleground Ave. Kings Mountain Phone 739-6456

The various and unchartered HERALD, KINGS MOUTING Colores 26, 1923

### THE KINGS MOUNTAIN HERALD, KINGS MOUNTAIN, N. C.

**LEGAL NOTICES** 

power of sale contained in a cer-tain deed of trust executed by BURGER BARN INVESTMENT COMPANY, INC. dated the 21st day of April, 1967, and recorded in Book 735 at Page 20 in the Office of the Register of Deeds tain portion that must be taken an election: for Cleveland County, North Carolina, default having been made

undersigned Trustee will offer GINNING on Fred Byers' North-

TRACT NO. 1: Being situate and ocated in the Eastern section of he Town of Kings Mountain, the Town of Kings Mountain, North Carolina, and being Lots Nos. 20, 21, 22, 23, 24, 25, 26, 27, 28, 29, 30, 31, 32, 33, 34, 35, 36, 37, 38, 39, as shown by a plat or blueprint of the said property, the same being of record in the Cleve-land County Register of Deeds Offlor in Bork of Blots 2, at Barr Office in Book of Plats 3 at Page 3 to which reference is hereby made and the record thereof for full identification and descrip-tion. The foregoing being the same property conveyed in two deeds from Slater Bros., Inc. to Slater

10:26

Mills, Inc. in Deed Book 9-H at lina. Pages 578 and 581 respectively further reference see Book 9-H at Page 585 and Book 7-H at Page 219. at an iron stake, which iron TRACT NO. 2: Situated on the

stake is South 160 feet from the North side of Slater Street, also corner of Lot No. 2 as shown in the Cleveland County Register of known as Mountain Street, in the City of Kings Mountain, North Deeds Office in Plat Book 3 at Carolina, and BEGINNING at a Page 3, and runs thence along stake in the edge of said street. Fred Plonk's former lines South the Southeastern corner of the 112 feet, more or less to a stake Lot No. 39 in the Register of Deeds of Cleveland County in in the Slater Mills, Inc. line; thence along Slater Mills, Inc. line West 125 feet to a stake; Plat Book 3 at Page 3, referred to in Tract No. 1 above, and running thence North 112 feet, more or thence with said street, East 90 feet to a stake, Anthony's cor-ner; thence with Anthony's line less to a stake, a new corner thence a new line East 125 feet North 275 feet to a stake; thence property being conveyed by Elmer West 90 feet to a stake in the T. Hardin and wife, Lula L. Har-din to Slater Mills, Inc. on the Northeast corner of Lot No. 39 of the Plat recorded in Cleveland. County Register of Deeds Book 3 at Page 3; thence South 275 feet to the BEGINNING, the same being that property conveyed by Mell Grimes, et al, to Slater Bros., Inc. dated May 20, 1953 as will appear on record in the Office of the Register of Deeds of Cleveland County in Book 6-U at Page 420.

TRACT NO. 3: Being located in teh Town of Kings Mountain and being known as the Oriental Ave-nue property of the J. G. Hord Estate and consisting of about two (2) acres beingdivided into two (2) lots described as follows: Lot No. 1 - BEGINNING on the West side of Oriental Avenue at the of Oriental Avenue at the Southeast corner of Mrs. W. A. Ridenhour's lot; and runs with Mrs. Ridenhour's, Carl Ramsey's

NOTICE OF INTENTION TO APPLY TO THE LOCAL GOVERNMENT COMMISSION FOR APPROVAL OF BONDS NOTICE is hereoy given on in-

heirs line, Siuth 045 West 275 feet to Slater Street; thence along Slater Street, South 89-0 East 220 feet to Oriental Avenue; thence along Oriental Avenue, North 0-15 East 275 feet to the BEGINNING, containing 88,000 square feet, SAVING AND EXCEPTING a cer-tain getion the subject to the approval of the voters of said District at shall be subject to the approval of the voters of said District at shall be subject to the approval of the voters of said District at shall be subject to the approval of the voters of said District at shall be subject to the approval of the voters of said District at shall be subject to the approval of the voters of said District at shall be subject to the approval of the voters of said District at shall be subject to the approval of the voters of said District at tain protion the total day of October, 1972.

off of the most Southern side to \$2,500,000 School Building Bonds lina, default naving been made permit the extension of State. for the purpose of providing funds, in the pagment of the indebted Street, which is to be 50 feet with any other available funds, with any other available funds, deed of trust being by the terms 17, 18, 19 and 20 of the L. T. and equipping school ouldings in and equipping school ouldings in School Dispermit the extension of Slater Mann Subdivision. Lot No. 2 - BE-GINNING on Fred Byers' North-trict of Cleveland County, includ-trict of Cleveland County, includundersigned Trustee will offer GINNING on Fred Byers' North-for sale at public auction to the Alghest bidder for cash, at the Courthouse door, in Shelby, North-Carolina, on the 31st day of Octo-with Byers' Metcalf and C. A, with Byers' Metcalf and C. A,

West 250 feet to the old city This notice was first published ing: property line; thence with the on the 25th day of October, 1972.

old city property line South, Any citizen or taxpayer object-\$-15 West 275 feet to the BEGIN- ing to the issuance of all or any NING, containing 68.750 square of said bonds may file with the feet, SAVING AND EXCEPTING a Local Government Commission a tract being Lots Nos. 21, 22, and event he shall also the a copy of or certified check on some bank 23 of the L. T. Mann Subdivision. The two (2) above lots are a part of the property allotted to Mar-garet Hord Anthony by the re-port of Commissioners as record-ed in Book 5-H at Page 497 in the Office of the Register of Deeds of Office of the Register of Deeds of Checken L (2) and the terminal statement shall be office of the Register of Deeds of Checken L (2) and the terminal statement shall be office of the Register of Deeds of Checken L (2) and the terminal statement shall be office of the Register of Deeds of Checken L (2) and the terminal statement shall be office of the Register of Deeds of for the in said statement shall be office of the Register of Deeds of for the statement shall be office of the Register of Deeds of for the statement shall be office of the Register of Deeds of for the statement shall be a bid bond executed by a corpor-ter the statement shall be a bid bond executed by a corpor-ter the statement shall be a bid bond executed by a corpor-ter the statement shall be a bid bond executed by a corpor-ter the statement shall be a bid bond executed by a corpor-ter the statement shall be a bid bond executed by a corpor-ter the statement bit of the statement bit of the bit be a bid bond executed by a corpor-ter the statement bit of the bit bit be a bid bond executed by a corpor-ter the statement bit be terminal te

Cleveland County, North Caro-lina. for consideration by said Com-mission in its determination of laws of North Carolina to execute

North Carolina and BEGINNING bonds. BOARD OF COMMISSIONERS

OF CLEVELAND By: Catherine C. Stockton Clerk of Board of Commis-sioners 10:26-11:2 IN THE GENERAL COURT OF

SUPERIOR COURT DIVISION BEFORE THE CLERK

to the BEGINNING, the same CLEVELAND COUNTY NOTICE OF RESALE

corded in the Office of the Reg-ister of Deeds of Cleveland Coun-ty in Deed Book 9-C at Page 586. Luther Cansler, and Wife

TACT NO. 5: Lying and being in the City of Kings Mountain, Anthony Cansler North Carolina, and BEGINNING North Carolina, and BECINNING at an iron stake in the South margin of East King Street, El-der of the Superior Court of Cleve-Statutes of North Carolina.

mer Hardin's corner and runs land County, made in the above thence South 275 feet to a stake entitled special proceeding, the undersigned Commissioner will, 972 thence along Slater Mills, Inc. on the 3rd day of November, 1972, line, East 116 feet to a stake; at 10 o'clock A.M. at the Court line, East 116 feet to a stake; at 10 o'clock A.M. at the Court thence along Tesseneer's line North 275 feet to a stake in the South margin of East King Street; est bidder for cash that certain thence along Fast King Street; South margin of East King Street; thence along East King Street; West 116 feet to the BEGINNING, containing 31,900 square feet. Be-ing that property conveyed by Fred Plonk and wife, Ferguson R. Plonk by deed recorded in the Office of the Cleveland County Register of Deeds in Book 9-C at Page 584 and dated February 7 1961. SAVING AND EXCEPTING that portion of the property conv that portion of the property conversion of the property converse that portion of the property converse of the cleveland that portion of the property converse of the cleveland that portion of the property converse of the cleveland that portion of the property converse of the cleveland county Register, N. C., and being that portion of the property converse of the cleveland county Register, N. C., and being that portion of the property converse of the cleveland county Register, N. C., and being that portion of the property converse of the cleveland county Register, N. C., and being that portion of the property converse of the cleveland county Register, N. C., and being that portion of the property converse of the cleveland county Register, N. C., and being that portion of the property converse of the cleveland county Register, N. C., and being that portion of the property converse of the cleveland county Register, N. C., and being that portion of the property converse of the cleveland county Register, N. C., and being that portion of the property converse of the cleveland county Register, N. C., and being that portion of the property converse of the cleveland county Register, N. C., and being the property converse of the cleveland county Register, N. C., and being the property converse of the cleveland county Register, N. C., and being the property converse of the cleveland county Register, N. C., and being the cleveland county Register, N. C., and being the cleveland county Register, N. C., and being the cleveland county Register of the cleveland county Register of the cleveland county Register, N. C., and being the cleveland county Registe

ADMINISTRATOR'S NOTICE NOTICE OF PUBLIC HEARING Having qualified as Administra- OF REQUEST FOR ANNEXATION tor for the Estate of Paul Wayne

Gladden, deceased, of Cleveland

Timothy Gladden Administrator Estate of Paul Wayne Gladden


#### INVITATION TO BID

Carolina, on the 31st day of Octo-ber, 1972, at 11:00 A.M., the pro-perty conveyed in said deed of trust, the same lying and being in Number Four Township, Cleve-land County, North Carolina, and more particularly described as iollows: Oriental Avenue, and running with Byers' Metcalf and C. A. Oates' line, South 89-0 East 250 feet with Oates' corner, iron piper thence North 0-15 East 275 feet with Slater Street; thence of Article IX of the Constitution. This notice was first sublished School, an auditorium for the high school, and improvements and additional faulities at the several schools in said school dis-trust, the same lying and being in Number Four Township, Cleve-land County, North Carolina, and other to said Oates' torner on Slater Street; thence with Slater Street, North 89-0 West 250 feet to the old city This notice was first sublished

ELECTRONIC LEDGER ACCOUNTING MACHINE

No bid shall be considered or an iron; thence S. 53-46 E. 185.0 

John Henry Moss, Mayor



ers will meet in regular sessio on Monday November 13, 1972 at 7:30 P.M. to hear the following

A request by Charles F. Mau accordance with the bid bond, and upon failure to forthwith make payment, the surety shall zone 28.90 acres as described be-pay to the obligee an amount low from R-20 to Light Industry. equal to double the amount of said bind bond. This deposit shall be retained if the successful bid-

der fails to execute the contract within ten (10) days after the award fails to give satisfactory surety as required herein.

The successful bidder shall be new line S. 76 deg. 21 40 West to with the City of Kings Mountain an old iron (Kiders Corner required to enter into a contract thence 933.9 feet to an old iron required to enter into a contract in writing and shall be required thence 403.36 feet S. 72 deg. 28 E to furnish bond in some surety company authorized to do busito the BEGINNING, containin The day of April, 1961 and rest Karen Cansler, Petitioners ness in the state or make deposit Rhyne in October, 1972. 28.90 acres as surveyed by R. E of money, certified check, or gov-

ernment sureties for the full a mount of said contract for the faithful performance of the terms

Plans, specifications, requirefrom the undersigned. No bid can be withdrawn for a period of thirty (30) days after the sched-

## Carcass Data Service is avail-The public will take notice that

NOTICE OF FORECLOSURE IN THE SUPERIOR COURT NORTH CAROLINA CLEVELAND COUNTY INDEE AND BY VIETUE of the state to the state County, this is to notify all per-sons having claims against said for the City of Kings Mountain for the City of Kings Mountain has called a public hearing at 7:30 FM on the 13th day of Vice ves offere selling them. The tags. obtained from the Carcass Data

> This 12th day of October, 1972. terson's line, the Northern most spected plant, carcas<sub>s</sub> data is re terson's line, the Northern most corner of the lands of the trustees of the Protostant England church owner. He uses the information of the Protestant Episcopal church as shown in Book 8-J at Pag 10:12-11:2 and running thence S. 41-26 W. **385.0 feet to an iron; thence 37.36** W. 145.0 feet to an iron; thence N. 88-00 W. 600.0 feet to an iron; thence N. 2-05 W. 300.0 feet to

feet and has a collar on. He was last seen Friday, October an iron: thence S. 88-00 E. 199.40 20 in the vicinity of Central school. If anyone has seen thi dog please call Phyllis Gossett at either one of these numbers. 739-2678 or 739-5940. 10:26tfn feet to an iron; thence S. 34-58 W. 162.02 feet to an iron; thence S. 54.45 E. 168.35 feet to an iron; thence S. 41.26 W. 216.0 feet to

10:26

FOUND - Kings Mountain High hool Classring. Owner may claim by calling 739-3207 and identifying ring and paying for cost of this advertisement. 10:26tfn

to evaluate breeding stock.

Male Terrier calle Snoopy. He is black with brown

LOST

Page 5

BEEF SERVICE

FOR RENT - 4 rooms with large hall and private bath. Two front entrances. No Small Chil-References Wanted. 519 ve., Kinga 10:26-11:2pd Battleground Ave., Mountain

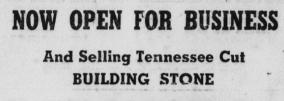
Weet Health Tio


ed out, it should be reinserted in its socket as quickly as pos sible advises Dr. Harold Max men, o Michigan dental spec iglist. This first-gid treatment will improve the chances of re taining the tooth, he reports The tooth should be put in by the youngster himself, if nee essary - and as quickly as pos sible to protect pulp tissues o the tooth from infection. Such prompt action can usually save the tcoth. Naturally, the den tist should be visited immedi

After you see your doctor bring your prescription to

Griffin's Drug Store

The relatively new basic oxy gen process\_accounted for nearly 37 million tons, or 55.7 per cent of all steel made in the U. S. ders, the agreement to be execut. The steel industry ha s com ed, and forms for bondo and oth- mitted \$1.5 billion to environment er documents may be cotained tal quality in America.





TRACT NO. 4: Lying and being in the City of Kings Mountain, North Carplina and BECUNNINC

FOR THE COUNTY

JUSTICE

72 SP 108 NORTH CAROLINA

Diana C. Wohlford, and

**Also Patio Materials** 

BEGINNING at an iron stake on the N, E. Corner of U. S. high-way 161 and running Southward 1,432.39 feet to an iron stake 237.90 feet N. 56 deg. 28 E. to a stake thence 1,432.39 feet to an ately. John Henry Moss, Mayor 10:26-11:2

By WILSON GRIFFIN If Junior's front tooth is knock

1973 ·		that portion of the property con described by metes and bounds as veyed by Slater Mills, Inc, to El. follows:	City of Kings Mountain	
1000	a montrollers	mer Hardin in Deed recorded in BECINNING at a stake on the	By John Henry Moss,	EDMERT MADIES
		Book 9-C at Page 588. north side of Mountain Street.	Agont	ERNEST MAPLES
1 Comments	HIGH SCHOOL STUDENTS NEEDED	This sale will be made subject to all prior liens and encum- with his and Plonk's line N. 6 <sup>1</sup> / <sub>2</sub>	10:26-11:2	a reader of states filled
1.000	AIGH SCHOOL STOPLATS ALLOLD	to all prior liens and encum- brances, and unpaid taxes and E. $352^{16}$ feet to a post, Bridges		PHONE 739-6820 PHIFER ROAD
	A second s	assessments for paving, if any. corner: thence with his line S.	EXECUTRIX' NOTICE	
		This 5th day of October, 1972. 861/2 E. 90 feet to a stake, a new	NODTH CAPOLINA	
	At Spectrum Textured Fibers	GEORGE B. THOMASSON corner; thence a new line S 6 <sup>1</sup> / <sub>2</sub>	CASTON COUNTY	
		GEORGE B. THOMASSON W. 351 feet to a stake on north side of Mountain Street; thence		
131922	The second se	GEORGE B. THOMASSON Attorney At Law side of Mountain Street; thence with said street N. 88½ W. 90	and undersigned, naving quali-	
		102 West Mountain Street   feet to the BEGINNING.	fied as Executrix of the Estate of Effie Mae Curry, deceased, late	
	Work 4 Hours Every Week-Day Afternoon	Kings Mountain, North Carolina	at Classification in the state	
10.01	MARY I HOURD THAT MADE SAI MICHIGAN	10:5-26 Tract 2: Being located at 103 King Street in the Town of Kings		
and the second	The second s	Mountain, N. C., as described in	gainst said estate to present them	IF YOU COULD GO
and shall		NOTICE TO CREDITORS deed recorded in Book 3-N, page	to the undersigned on or before	
States No.	or Evening and 8 Hours On Saturdays	Having qualified as Adminis- 63 of the Cleveland County Reg-	he t26th day of April, 1973, or this notice will be pleaded in	BACK IN TIME
den fait	A THE AND PRODUCED CREATER OF AND AND AND AND A	tratrix of the Estate of Danny Istry, N. C., Lots Nos. 43, 40, 41	Been for the standard	to as recent as the early 1950's, scarcely
		Lee Bridges, Deceased, late of on a man or plat made by A	indebted to said estate will	D twenty years ago, you'd discover that most of
19937	Call 739-7401 or Come By the Plant Personnel Office	Cleveland County, North Carolina, P. Falls, Surveyor, for Plonk and	please make immediate payment	the drugs we take for granted today didn't
1	Cur routers at Cause at the prime paragraphic Const	Herndon, which map is recorded	to the undersigned.	exist then. Doctors, in the 1950's were severly
		, I III the Register of Deeds Office for	This the 26th day of October,	limited—compared to today in their choice of
at the at	Located on the Waco Road	the undersigned on or before the Dista No. 1 at page 48 references		medicines for treating their patients.
Sec. 1	TOCATOR AN INC. SACAR STATE	26th day of April, 1973, or this to which is bareby made for a		During the past two decades, we have all
-		notice will be pleaded in bar of their recovery. All persons in fuller description.	Effie Mae Curry, Decveased,	become he beneficiaries of what can only be
		debted to said estate will please Bidding fill begin at Seventy-	405 N. Cansler St.	described as a "pharmaceutical revolution." Our illnesses can presently be treated with hun-
The sea	the state of the second st	make immediate payment to the Four Hundred Dollars (\$7400.00)	Kings Mountain, North	dreds of new and effective medical compounds
Del Start	The second s	undersigned. for Tract 1, and Twenty-Six Hung	Carolina	that have come into being in recent years. This,
		This 26th day of October, 1972. dred Seventy - Five Dollars	Attorney for Executrix	then, is an exciting time to be alive. And we,
		Joyce Bridges,	10:26-11:16	as pharmacists in this community, are pleased
and in		Administratrix This the 17th day of October		that we can play a part in this age of progress.
	ONTORD UNITTINC	York Road Kings Mountain, North J. A. West, Commissioner	EXECUTOR'S NOTICE	YOU OR YOUR DOCTOR CAN PHONE US
	OXFORD KNITTING		Having qualified as co-execu- tors of the estate of W. A. Will-	when you need a delivery. We will deliver
	De ber in en en en angen af a a serie an	GEORGE B. THOMASSON	iams of Cleveland County, North	promptly without extra charge. A great many
	York Road Kings Mountain	A MAR	Carolina, this is to notify all per-	D people rely on us for their health needs. We
	彩射量。與	day of April 1072 or this notice	sons having claims against the	welcome requests for delivery service and
	ATTENTION, Experienced Overlock and Single	Kings Mountain, North Carolina will be pleaded in bar of their	present them to the undersigned	el charge accounts.
	Needle Operators:	28086 10:26-11:16 said estate will please make im-	within 6 months from date of the	H
		10:26-11:16 mediate payment to the under-	publication of this notice or same	
	So the children are back in school and you would like to work	signed.	will be pleaded in bar of their	
16 31314	for the winter, we can let you start to work every morning at 8 a.m.	NOTICE OF ADMINISTRATRIX This 16th day of October, 1972.	recovery. All persons indebted to	TRUTTE TE A TE U TE CETE A TE U TE CETE
	after the children have left for school and let you off a 3 p.m. so that	TO CREDITORS MADGE P. WARLICK, 1017	said estate please make immedi- ate payment.	CTIC CONTRACTOR OF CONTRACTOR
1	you can be home when they arrive.	Brookwood Drive, Kings	This the 26th day of October.	KINCE MOUNTAINS
H.		tratrix of the Estate of Fairy L. Mountain, N. C. 28086	1972.	
1 5853	Come By and See Us or Call 739-6443.	Patterson, deceased, late of Cleve- Robert L. Bradley	Co-Executors:	THE STORE DRUG COMPANY
+10	Equal Opportunity Employer	land County, North Carolina, this is to notify all persons having Attorney at Law	H. O. Williams; Maud W. Williams	DRUG COMPANY
10	Equal Opportunity Employer 10:12-26		Dauta 2 Day 514	THE CITY'S MODERN STORE
1 -1 -1	10.12-20	decedent to present them to the	Kings Mountain, N. C.	PHONE 739-2571
		undersigned on or before the 19th	10:26-11:16	